5.	Site Details	
5.1	What name would you like the site to be known by? (Please note if the site is currently included within the ALDP2017 please use the OP site number)	Craigton Road South
5.2	Site Address	Land to the west of Northcote Lodge Care Home/Airyhall House
5.3	Postcode	NA
5.4	Have you any information for the site on the internet? If so please provide the web address:	No Details:
5.5	Is the site currently being marketed?	No, already in control of the developer
5.6	Site Location Map (Please include an OS Map with the Boundary of the site clearly marked)	Attached Details:
5.7		NJ906039
5.8	What is the current use of the site?	Unused, previously agricultural – brownfield elements including a walled garden and derelict cottage
5.9	Has there been any previous development on the site? If yes please provide details	Yes, walled garden and limited residential

6.	Legal and Planning History		
6.1	Please indicate the relationship	Sole owner	X
	to the Proposer or Person /	Part owner	
	Organisation they are working on behalf of, has with the site.	Option to purchase	Х
		No legal interest	
6.2	Is the site under option to a developer?	In control of the proposed developer Details:	
6.3	Is the proposed site included in the ALDP2017?	No Details:	
6.4	Is the proposed site included in the Aberdeen City Centre Masterplan?	No Details:	
6.5	Has the site been subject of previous discussions with the Council or any agent there of?	No Details:	
6.6	Has the site been subject of previous Planning Applications? (Please provide a planning reference)	No Details:	
6.7	Has the site been subject of a previous Bid to a previous LDP? (Please provide the bid reference number)	Yes – 0939 Details: Part of a much larger bid site	
6.8	Are there any legal restrictions on the title deeds such as rights of way, way leaves etc.	No Details:	
6.9	Are there any other legal factors that might prevent or restrict development? (e.g. ransom strips / issues with accessing the site etc.)	No Details:	

-	No	
7.	Your Proposal (Please provide as much detail as p	oossible on your site proposal)
7.1	Proposed Use	Housing Yes
		Employment
		Mixed Use
		Retail
		Other (Please Specify)
7.2	Do you have a specific	Developer is the bidder
	occupier in mind for the	Details:
	site?	
70		
7.3	Site Area (hectares)	2.9 Ha
	Housing	
7.4	Approx. no of units.	30
7.5	Proposed Mix and Number	Mix to be agreed at the time of development and in relation to
	(Number of Flats / Terraced /	market requirements and Housing strategy in place
	Semi-detached / detached etc.)	
76	Affordable Housing	At least 25%
7.6	Affordable Housing Percentage	At least 25%
	reicentage	
7.7	Affordable Housing Partner	No, not at this time
	(Details of any partner	Details:
	organisation, Registered Social	
	Landlord etc.)	
7.8	Tenure	Mixed tenure
7.0	(Details of tenure type, Private	
	Rental Sector / private sale /	
	Housing for the elderly etc.)	
	Employment	
7.9	Business and Office	m ²
7.10	General Industrial	m ²
7.11	Storage and distribution	m ²
7.12	Other Please specify	m ²
	Mixed Use	
	(Please provide as much detail as p	
7.13	Housing	No of units and type:-
7.14	Employment	m ²
7.15	Retail	m ²
	Retail	·
7.16	Approx. floor area	m ²

	Other (Please Specify examples could inc and recreation, institutions and edu	clude retailing, tourism, renewable energy, sports, leisure
7.17	Details of proposal	
7.18	Approx. floor area	m ²

8.	Engagement and Delivery	
8.1	Has the local community been given the opportunity to influence/partake in the development proposal?	If there has been any community engagement please provide details of the way in which it was carried out and how it has influenced your proposals. If no consultation has yet taken place please detail how you will do so in the future. No, but anticipated as bids move forward in the process Details:
8.2	Will the proposed development be phased?	No
8.3	Expected development start post adoption of the plan in 2022	Year 0-5
8.4	Expected development completion	Year 6-10
8.5	Is finance in place and if so what form? (Secured Loan, Grant Funding etc.)	Yes, Drum Property have their own funding facility to acquire and deliver development sites.
8.6	Are there any other issues with the delivery of the site that we should be made aware of? (These should include any issues which may prevent or impact on the deliverability of the site.)	No Details:

9.	Sustainable Development and Design		
9.1	Have you applied principles of sustainable siting and design to your site? The City Council has produced a Sustainability Checklist which provides guidance on the principles of sustainable siting and design and other issues which can be found on www.aberdeencity.gov.uk. Please provide the following information:		
	Orientation		
9.2	Exposure:- (does the site currently have)	Little shelter from northerly winds Some shelter from northerly winds Good shelter from northerly winds	x
9.3	Aspect:- (is the site mainly)	North facing East or west facing South, south west or south east facing	X
9.4	Slope:- (do any parts of the site have a gradient greater than 1 in 12?)	Yes If yes approx. what area (hectares or %) No	x
	Flooding & Drainage		
9.5	Flooding (is any part of the site at risk of flooding or has it previous flooded, if so provide detail You can view the SEPA flood maps at http://map.sepa.org.uk/floodmap/ map.htm)	Yes (If yes please use the SEPA flood maps to determine the risk) Little or No Risk	
		Low to Medium Risk Medium to High Risk	
		If yes approx. what area (hectares or %)	
		No	X
9.6	Has a flooding strategy been developed for the site?	No Details:	
9.7	Have discussions been had with the Council's flooding team?	No Details:	
9.8	Have discussion been had with Scottish Water?	Yes Details:	
9.9	Is there waste water capacity for the proposed development? http://www.scottishwater.co.uk/bu siness/Connections/Connecting- your-property/Asset-Capacity- Search)?	Yes but a full DIA would establish how capacity would be delivered	
9.10	Is there water capacity for the proposed development?	Yes, a full WIA would establish how the development could be serviced in detail.	

	http://www.scottishwater.co.uk/bu siness/Connections/Connecting- your-property/Asset-Capacity- Search)?		
	Land Use, Built and Cultural He	ritage	
9.11	Built and Cultural Heritage (would the development of the	Significant loss or disturbance	
	site lead to the loss or disturbance of archaeological sites or vernacular or listed	Some potential loss or disturbance	
	buildings?)	No loss or disturbance	Х
9.12	Natural conservation (would the development of the	Significant loss or disturbance	
	site lead to the loss or disturbance of wildlife habitats or	Some potential loss or disturbance	
	species?)	No loss or disturbance	X
9.13	Landscape features (would the development of the	Significant loss or disturbance	
	site lead to the loss or disturbance of linear and group features of woods, tree belts, hedges and stone walls?)	Some potential loss or disturbance	
		No loss or disturbance	X to be accommodat ed within the developed design
9.14	Landscape fit (would the development be	Significant intrusion	
	intrusive into the surrounding landscape?)	Slight intrusion	X but mitigated by landscape buffers
		No intrusion	
9.15	Relationship to existing settlements	Unrelated (essentially a new settlement)	
	(how well related will the development be to existing	Partially related	
	settlements?)	Well related to existing settlement	x
9.16	Land use mix (will the development contribute	No contribution	
	to a balance of land uses, or provide the impetus for attracting	Some contribution	X
	new facilities?)	Significant contribution	
9.17	Contamination (are there any contamination or waste tipping issues with the	Significant contamination or tipping present Some potential contamination or tipping	
	site?)	present	

		No contamination or tipp	oing presen	nt 🔅	K
9.18	Will the site impact on any water courses?	No Details:			
9.19	Does the development site contain carbon-rich soils or peatland? http://www.snh.gov.uk/planning- and-development/advice-for- planners-and-developers/soils- and-development/cpp/	No Details:			
9.20	Is the development site within the airport safety exclusion zone?	No Details:			
9.21	Is the development site within the airport 57dB LAeq noise contours?	No Details:			
9.22	Land use conflict (would the development conflict with adjoining land uses or have any air quality or noise issues?)	Significant conflict Some potential conflict No conflict			<
9.23	If there are significant conflicts, what mitigation measures are proposed?	Details:			
	Transport and Accessibility				
9.24	Has contact been made with the Council's transport team?	No Details:			
9.25	Is access required onto a Trunk road and if so has contact been made with Transport Scotland?	No Details:			
9.26	Accessibility (is the site currently accessible to bus, rail, or major road network?)	More than 800m Between 400-800m Within 400m	Bus Route	Rail Station X	Major Road X
9.27	Proximity to services and facilities (How close are any of the following?)	Community facilities Local shops Sports facilities Public transport networks Primary schools	X 400m X X X X X X X	400- 800m	x >800m x
9.28	Footpath and cycle connections	No available connection	S		

	(are there any existing direct footpath and cycle connections to	Limited range of connections	
	community and recreation facilities or employment? Give the Core Path number if core path is present https://www.aberdeencity.gov.uk/ services/environment/core-paths- plan)	Good range of connections	X
9.29	Proximity to employment opportunities	None	
	(are there any existing employment opportunities within 1.6km for people using or living in the development you propose?)	Limited Significant	x
	Infrastructure	I	<u> </u>
9.30	Physical Infrastructure (does the site have connections	Electricity	Yes, available
	to the following utilities?)	Gas	Yes, available
9.31	Does the development have access to high speed broadband?	Yes Details:	
9.32	Does the development include a Heat Network/District Heating Scheme?	No Details:	
9.33	How is the development proposing to satisfy the Councils Low and Zero Carbon Policy?	At the detailed design stage, incorporating L&ZC technology appropriate at the time	
9.34	Are there any further physical or service infrastructure issues affecting the site?		
	Public open space		
9.35	Will the site provide the required level of open space as per the current LDP (Please provide details of your calculations)	Yes Details: the site will be designed to accommodate open space requirement at the time of development. Indicative plan included.	S
9.36	What impact will the development have on the Green Space Network?	Enhance the Network No impact on the Network	x
		Negatively impact the Network Please justify your response: the proper development will retain the important e GSN and enhance formal footpath con- attached statement.	lements of the

10.	Education	
10.1	Have discussions been had with the Council's Education Department?	No Details:
10.2	Is there currently education capacity for the proposed development? <u>https://www.aberdeencity.go</u> <u>v.uk/ services/education- and- childcare/schools-and- education/schools-pupil-roll- forecasts</u>	Zoned schools are already over capacity and, similar to that recently carried out, a rezoning exercise may be required to create new capacity. New proposed schooling at Countesswells will also help create education capacity locally. Regardless, this limited development immediately adjacent to the International School, will not place significant burdens on local schools.

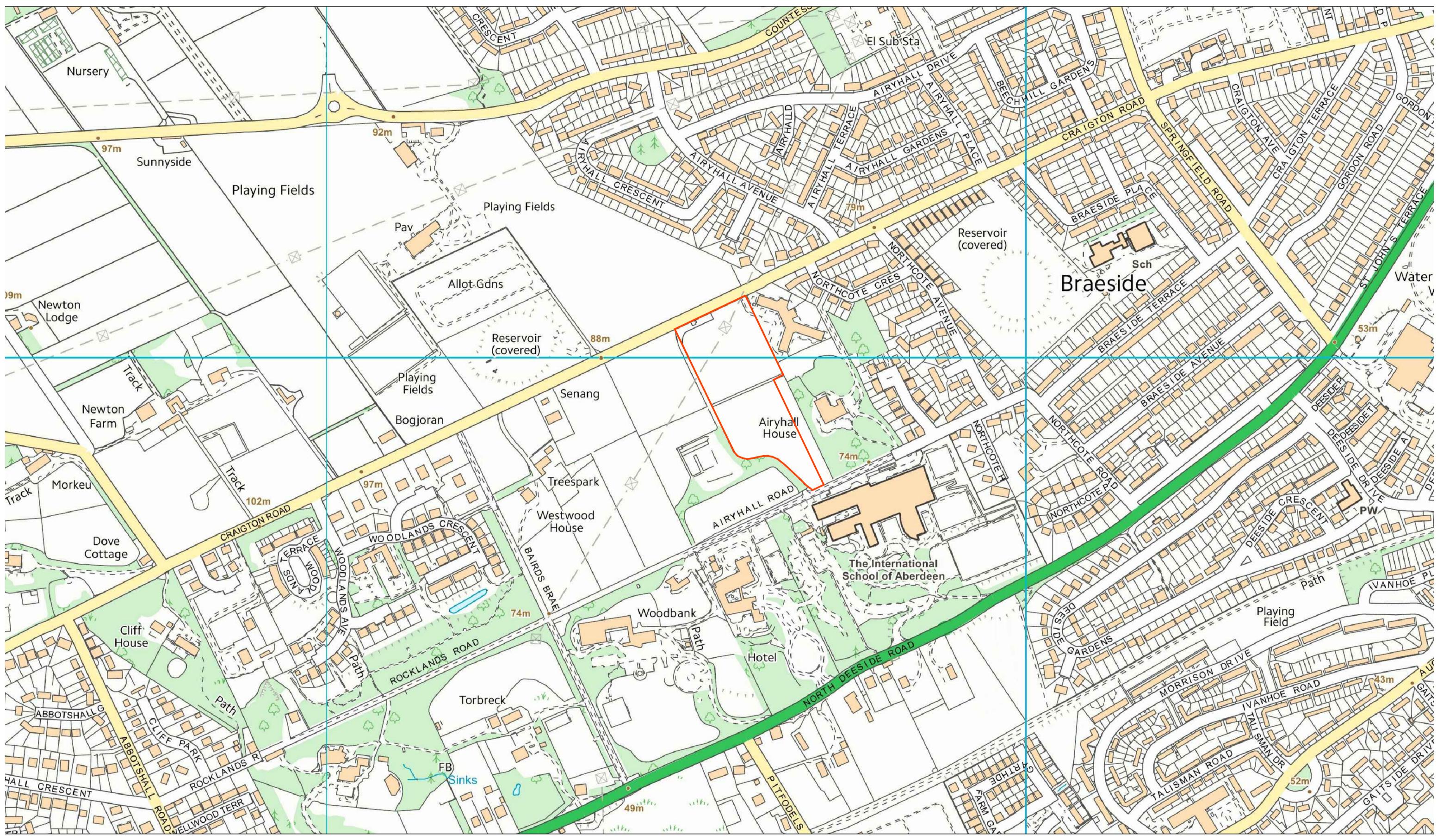
11.	Community benefits	
	education, leisure and community fa	w community facilities (such as local shops, health, acilities), affordable housing, green transport links and ich you anticipate may be required as developer . (Please note, specific contributions will have to be basis of the proposal.)
11.1	Does the development proposal give any benefits to the community? If so what benefits does the development bring, and how would they likely be delivered?	Yes – affordable housing, access to the wider countryside, improved access. Developer contributions expected but to be negotiated at the time of development.

12.	Masterplan Development Framework			
12.1	If you have prepared a framework or masterplan showing a possible layout for the site, please include it with this form.	Yes Details: see attached		

13.	Additional attachments				
	No site is going to be perfect and the checklist above will inevitably raise some potential negative impacts from any development. Where negative impacts are identified, please provide details of their nature and extent and of any mitigation that may be undertaken. Listed below are examples of further information that may be included in your submission;				
		Included	Not Applicable		
13.1	Contamination Report		Х		

13.2	Flood Risk Assessment	X
13.3	Drainage Impact Assessment	X
13.4	Habitat/Biodiversity Assessment	X
13.5	Landscape Assessment	X
13.6	Transport Assessment	X
13.7	Other as applicable (e.g. trees, noise, dust, smell, retail impact assessment etc. please state)	X detailed studies to be carried out if allocated

14.	Development Viability				
14.1	Taking into account all the information provided above, and the requirements of the	I confirm that I consider the site to Yes be viable as per the details provided above.			
	Aberdeen Local Development Plan 2017 and supporting Supplementary Guidance, please confirm that you have assessed the financial viability of your proposed development and found it to be viable for development in the timeframe set out above.	Please provide details of viability: Drum Property Group has considered viability if developing this site against potential constraints and infrastructure requirements and are very confident of the viability of development in this location.			



Ordnance Survey © Crown Copyright 2015. All rights reserved. Licence number 100022432

HALLIDAY FRASER MUNRO

CHARTERED ARCHITECTS • PLANNING CONSULTANTS
ABERDEEN • BELFAST • DUNDEE • EDINBURGH • LEEDS • LONDON

Craigton Road 002


Aberdeen Local Development Plan Bid

11181 SK(00)002

Location I	Plan
Scale:	1:2500 @A1
Date:	May 2018

Copyright of this drawing subsists in Halliday Fraser Munro

Dwg No:



DRUM PROPERTY GROUP

DEVELOPMENT & INVESTMENT

LAND AT CRAIGTON ROAD/AIRYHALL ROAD, PITFODELS

LOCAL DEVELOPMENT PLAN BID MAY 2018

PREPARED BY HALLIDAY FRASER MUNRO FOR DRUM PROPERTY GROUP



EXECUTIVE SUMMARY

The purpose of this document is to support the Local Development Plan bid submission, which has been prepared on behalf of Drum Property, the developer by Halliday Fraser Munro Architects and Planning Consultants

The small site on the west side of Airyhall house on Craigton Road, Pitfodels offers an excellent opportunity for a small high quality residential development. An obvious extension to Aberdeen westwards of the recently completed care home and Bancon Development it respects the site and its context.

The proposals presented in this document have been developed following a review of the site, planning context, an analysis of the opportunities and constraints of the site with the integration of new development as an appropriate extension to Craigton Road, allowing new residential development whilst respecting the character of neighbouring green belt.

Drum Property Group pride themselves on quality of their developments and will continue to embrace that in the delivery of housing on this site.

An essential element of quality of life is location, quality of the landscape that development is set within and the convenience of access to facilities and jobs locally. This site will deliver on all of these. "The vision for the Land at Craigton Road, Pitfodels is to create a new small exceptional residential neighbourhood as a limited expansion westwards from Aberdeen's urban edge, respecting the setting and landscape character of the Pitfodels Conservation Area"

1.0 SITE DESCRIPTION

The bid site is located between Craigton Road and Airyhall Road, within the Pitfodels Conservation Area .

The site is bounded to the north by Craigton road, ; to the south by Woodbank (Shell Headquarters), the Marcliffe Hotel and the International School campus, immediately to the east by adjacent Airyhall House and Northcote Lodge care home development and to the west of the site are open fields and the Stewart Milne residential development.

To the north of Craigton Road lies sports fields which are separated from the road by a prominent stop fence, areas of stone wall and a grass covered raised reservoir.

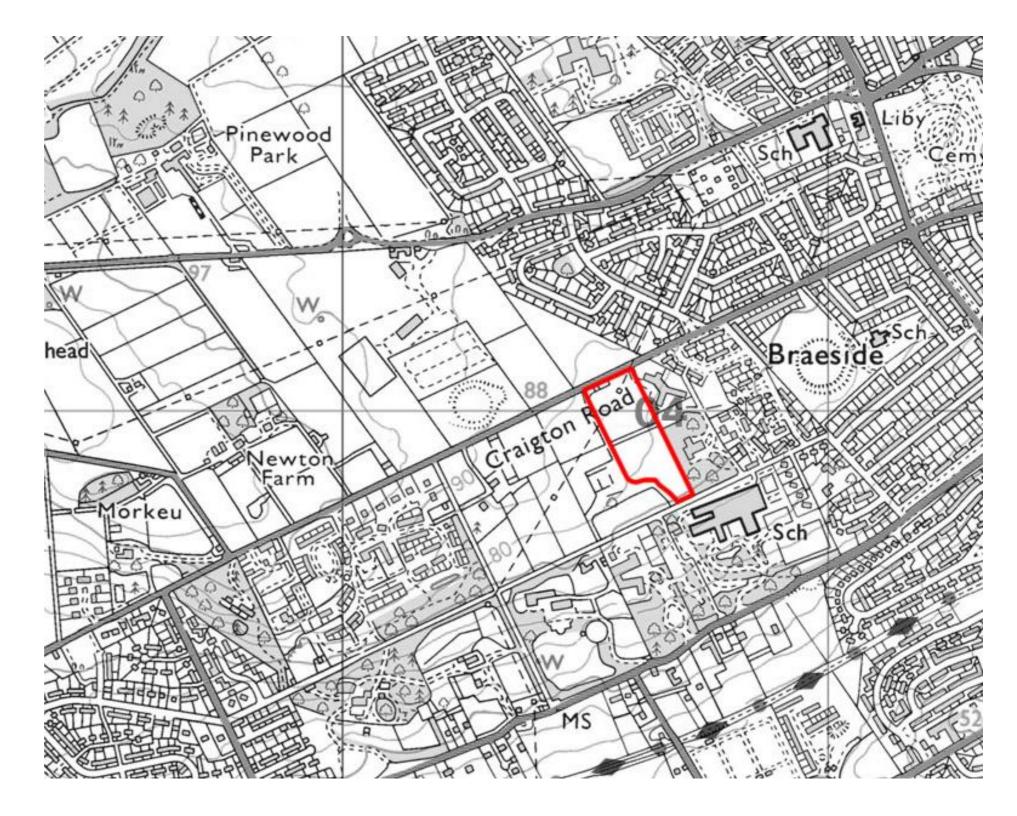
Craigton Road links the existing residential areas of Cults and Braeside and forms the northern boundary of the site.

The existing unused land extends to 2.7 ha and comprises a redundant steading building and open unused fields to the north and areas of mature trees and woodland just outside the site boundaries to the south. Woodland is generally to be retained but will be subject to full detailed review if allocated to allow proper management and protection of the woodland resource.

The site includes large pylons that cross the site in a north easterly direction. The site is generally flat, falling gently to the south towards Airyhall Road. Main access to the site would be taken from Craigton road.

The proposed development consists of around 30 houses. Road and footpath access will be taken from north to south across the site.

The site therefore offers opportunities for development in clear pockets that would retain much of the site character and respect its location with the Pitfodels Conservation Area.





The redundant steading building to the North of the site - (Source: Google Maps)



Pylons to the north of the site- (Source: Google Maps)





The southern boundary of the site (Airyhall Road)- (Source: Google Maps)

2.0 PLANNING CONTEXT

Planning History

This partial brownfield site has been the subject of previous LDP bids but as part of a much larger land parcel. This bid, however, is now on a much reduced site and excludes land to the west. Elements of the justification from ACC (see below) for not including the site previously have been considered in preparing this bid.

Issues previously considered:

- Separation and coalescence
- Trees
- Architectural features
- Established wildlife and recreational functions
- Housing numbers

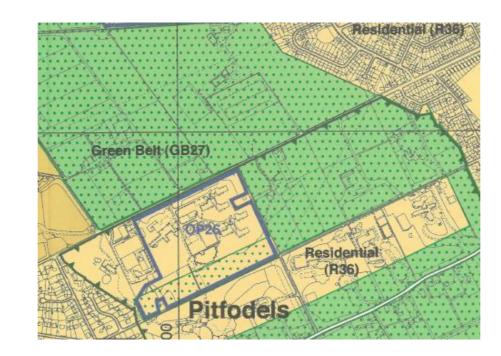
These have all been reconsidered in this bid.

Land use zoning and Function

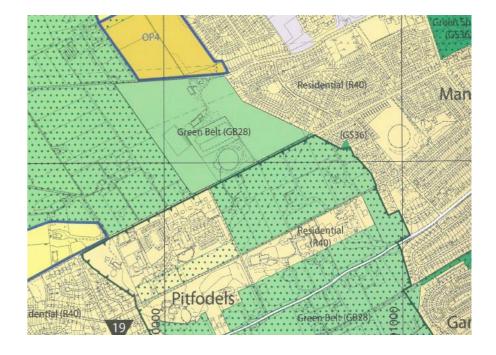
It's quite clear that the function of this part of Aberdeen has altered over the years and the zoning in relation to that function has also altered. The series of extracts below show that this area has altered over the last few LDP reviews.

2004 Finalised Local Plan

2008 Finalised Plan



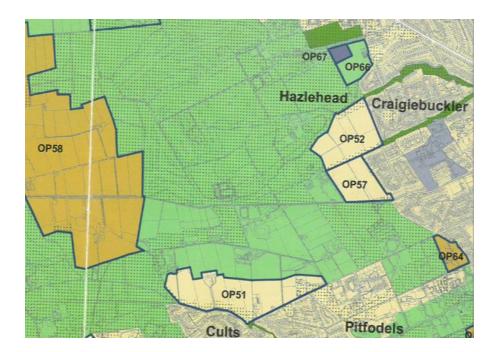
Whole site identified as green belt and green space network. Land to the south allocated for low density housing protecting landscape and tree belts.

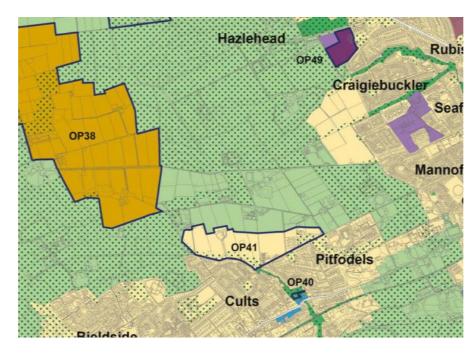


site remains unallocated but land to the north is removed from the green space network. Residential zoning to the south extended slightly to the south .

2012 Local Development Plan

2017 City Local Development Plan





The land immediately to the east (previously allocated as green belt and green space network) with a similar character to the proposed site is zoned as OP64, an opportunity for development of 20 homes on a Council owned site.

The inclusion of OP64 in 2012 ALDP has extended the edge of the city further to the west and now immediately adjacent to this site.

The current LDP identifies this area as Green Belt and Green Space Network, within the Pitfodels Conservation Area and closely related to Core Paths.

Allocating this site for development would require a rezoning away from Green Belt but this would not be unusual in a local development plan review, especially one where greenfield housing states of 100 units as less are being encouraged . Developing the site, however, would retain the key important landscape elements.

The 2017 LDP allocates Friarsfield as a development site (OP41-29.2 hectares for 280 homes). This established the Friarsfield area as a housing development zone in the current land use strategy for the City.

if this site is allocated.

Planning Review Summary

The proposal for the Craigton Road bid site will have very little impact on the landscape and the character of the wider area.

the site.

GSN does not rule out development but requires that it considers the character and function of the GSN in that area. In this case it is the woodland avenues that define the character .These will be protected

It would retain on site woodland and landscape buffers to the north and south to help retain the woodland character to the to the south of

2.0 PLANNING CONTEXT

Housing Land

Current housing land allocations haven't been delivering at the scale originally anticipated. This has created a housing delivery backlog and new housing allocations are required to deliver the City's housing requirements.

The joint Strategic Development Plan Main Issues Report, currently out for consultation, states that the 2,769 fewer houses overall and 3,000 fewer affordable houses were delivered in the 5 years to 2016 than required by the SDP and the HNDA. That's around 600 houses less than required every year.

Analysis of housing land delivery in the City on key large sites identifies a significantly worse housing delivery record. The following table identifies that key development sites in the City, their original anticipated housing numbers and the actual delivery over a 10 year period, all based on the Council's Housing Land audits. It shows that of the 11,150 houses originally proposed on these sites just over 2,000 (around 10%) have been delivered.

The evidence points to slower delivery rates on a site by site basis. The City Planning Authority needs to allocate additional housing land to help supplement that lack of delivery over many years and catch up with demand. These sites should be in a range of locations and at a range of scales to encourage a greater range of developers and offer choice to those looking to buy a new home.

The City Council has suggested that sites up to 100 housing units are appropriate. This site meets that specified requirement.

City	site	ref	2007-2016	Cumulative 2015	shortfall	Cumulative 2016	shortfall 2016	Cumulative 2017	shortfall 2017
	Grandhome	OP12	2600	0	2600	0	2600	0	2600
	Dubford	OP25	550	190	360	309	241	397	153
	Stoneywood	OP24	500	133	367	231	269	514	-14
	Craibstone South	OP28	750	0	750	0	750	0	750
	Rowett South	OP30	1000	0	1000	0	1000	0	1000
	Greenferns Landward	OP31	750	0	750	0	750	0	750
	Maidencraig	OP43 & OI	750	5	745	24	726	60	690
	Greenferns	OP45	600	0	600	0	600	0	600
	Countesswells	OP58	2150	0	2150	4	2146	154	1996
	Oldfold	OP62	400	0	400	25	375	50	350
	Loirston	OP77	1100	0	1100	0	1100	0	1100
	TOTALS	_	11150	328	10822	593	10229	1175	9054
			percentage delivered	2.9%		5.3%		10.5%	

Housing Strategy and Allocations

Aberdeen is the strategic centre for housing development for the City region and the main focus for growth. The SDP MIR identifies future housing need and a requirement for additional release of housing land across the City and Shire and the vision remains to create an attractive, resilient, prosperous and sustainable European City Region and an excellent place to live.

To do that the SDP Main Issues Report has set a target of 2,100 new homes every year between 2021 and 2025 and 2,200 new homes annually between 2026 and 2030. Beyond 2030 a further growth scenario is anticipated. Table 6 of the SDP MIR is included below.

The proposed housing allowance is for 13,000 new homes in the City over the next 22 years. Alternative sites in locations that offer attractive and popular places where people would like to live should be allocated to complement the existing housing land supply.

Table 6: Proposed Allowances

(land to be identified	beyond the 2016	effective supply)
------------------------	-----------------	-------------------

	2016 to 2030	2031 to 2035	2036 to 2040	Total
Aberdeen Hous-	4,200	5,700	6,300	16,200
Rural Housing	1,300	1,700	2,500	5,500
Total	5,500	7,400	8,800	21,700
Split as follows:				
Aberdeen City	3,500	4,700	4,800	13,000
Aberdeenshire	2,000	2,700	4,000	8,700

In terms of housing land, therefore, this bid in entirely in line with the suggestions of site size and location from both the Strategic Development Plan MIR and the City Council's Call for Sites.

Land Use Zoning

The site is presently zoned as Green Belt and Green Space Network (GSN). Green Belt release is required to meet the Council's stated request for new greenfield sites of 100 houses or less. The Local Plan Review process is the mechanism where such releases can be considered. Green Belt policy protects land for 4 main reasons. These are:

- to maintain the distinct identity of Aberdeen and the • communities within and around the City;
- to safeguard the Green Belt to help avoid coalescence and sprawling development on the edge of the city;
- to maintain Aberdeen's landscape setting and
- to provide access to open space. •

Identity - This area of Aberdeen has changed considerably over recent years. The land immediately to the east is now built out and land to the south now includes the relocated International School. Retaining landscape buffers to the north and south would help retain the identity of this part of Aberdeen that can be characterised as development set within the landscape.

Coalescence and Sprawling Development - The site does not create coalescence or sprawling development for the same reasons as set out above. Aberdeen has already expanded westwards in this vicinity and the restricted scale of this development together with the proposed landscape treatment would not create coalescence or sprawling development.

Landscape Setting - The landscape setting of Aberdeen is not undermined by this proposal. The site is a field with a large pylon crossing it and woodland avenues to the south and west. Developing this site with appropriate landscape treatment, retaining and managing the woodland and introducing development-free zones to the north and south will maintain, and in terms of the woodland will improve, the contribution to the local landscape from this site.

Access to Open Space - The site is presently used informally by local residents, in the main for walking their dogs. Development of the site will include a more formalised path network that can improve access to the managed and improved on-site open spaces (e.g. the walled garden) and safer access through the site to local core and other path networks. The proposal will alter the type of open space available on site but provide easier, safer and more formalised footpath networks to that open space.

purpose.

Policy NE1 – Green Space Network does not rule out development either. Where development would impact on GSN it requests that such development "... maintain and enhance the coherence of the network. In doing so, provision should be made for access across roads for wildlife and outdoor recreation." (page 67, 2017 LDP). That can be achieved here and would be a similar approach to that taken on the residential zoned land immediately south of this site.

Planning and Design

At a national level the Scottish Government are pursuing both a housing delivery and design quality agenda. They are promoting 6 essential qualities of place:

- Distinctiveness .
- Welcoming
- Safe a pleasant
- Easy to move around
 - Adaptable •
 - Resource efficient

Drum Property Group pride themselves on quality of their developments and will continue to embrace that in the delivery of housing on this site.

An essential element of quality of life is location, quality of the landscape that development is set within and the convenience of access to facilities and jobs locally. This site will deliver on all of these.

This review has not identified any concerns in relation to the function of the Green Belt for this bid site. The loss of this specific bid sites from the Green Belt would not undermine its overall

3.0 SITE CONTEXT

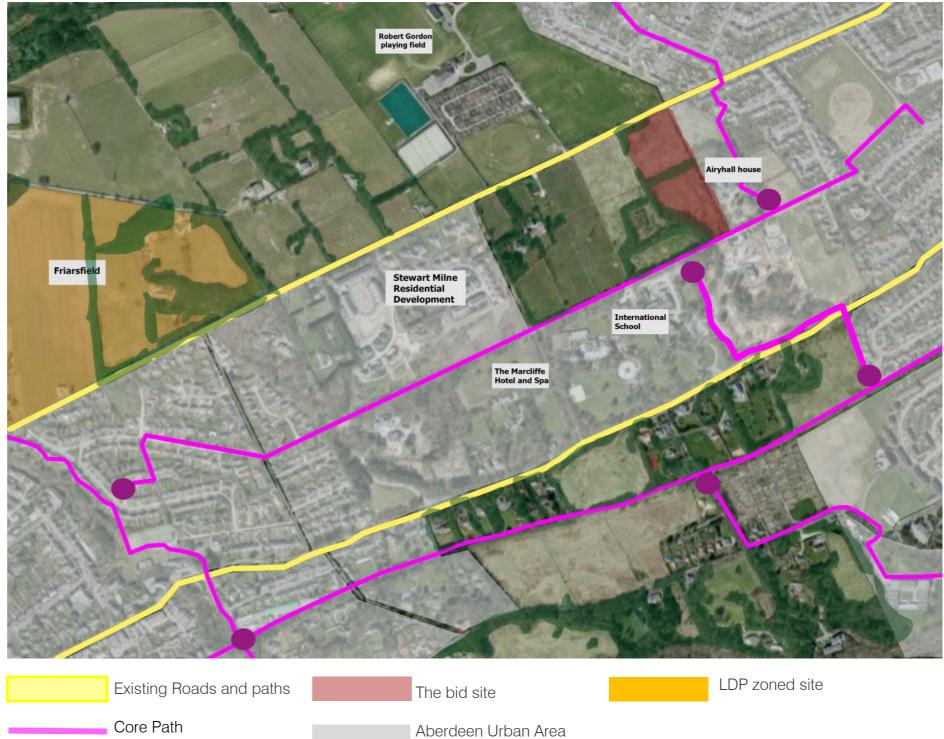
The Urban Area Character Area mainly comprises the areas of Craigiebuckler Braeside, Mannofield, Kaimhill and Garthdee in Aberdeen to the south and east of the site and the eastern component of Cults to the west of the site. Land around the site is primarily residential and educational land-use with a mix of building types and styles in a range of materials.

Plot sizes tend to be large to the south of Airyhall road although development is denser in the areas immediately to the east.

The proposed development site lies within an area that has been designated as Green Belt in the Aberdeen local plan although this full review of the Local Development plan is the opportunity to review that zoning.

Allocation of this site will lead to the rezoning of a partially brownfield site for much needed residential use.

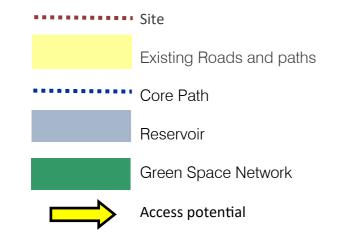
It is not considered that urban coalescence will result from development of the Craigton Road site or that developing the site will materially affect the overall role of the Green Belt in this part of Aberdeen.

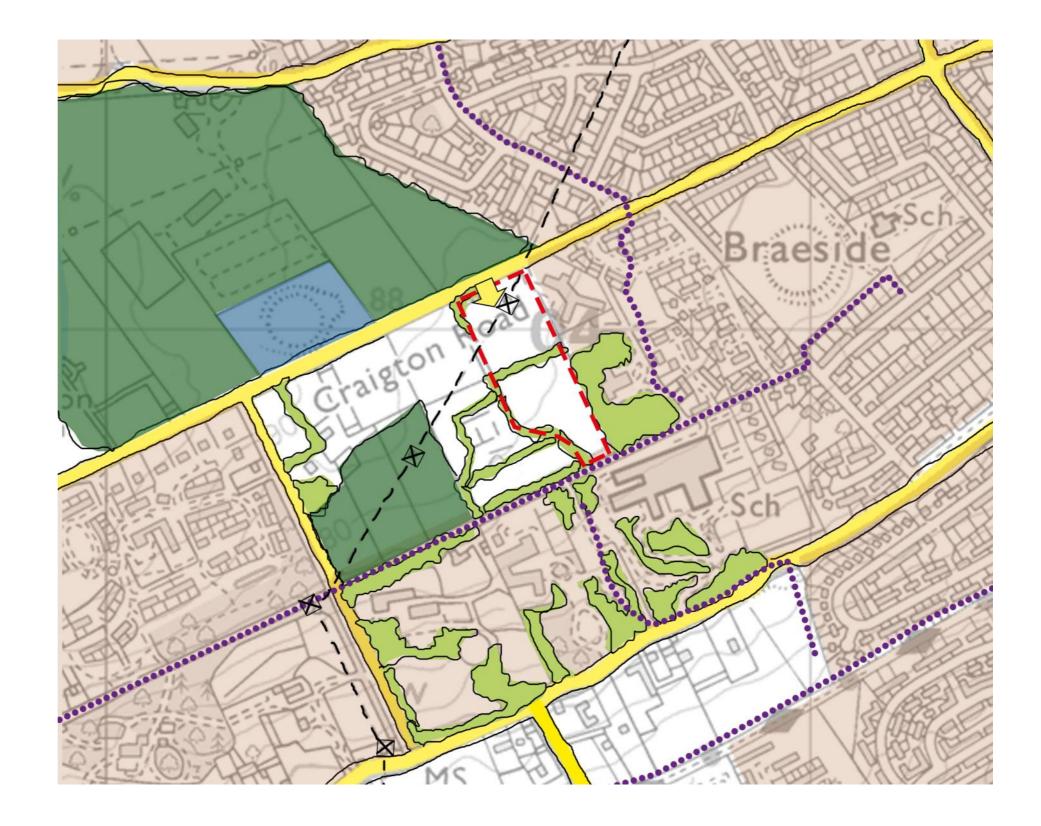


4.0 SITE ANALYSIS: OPPORTUNITIES AND CONSTRAINTS

Opportunities and Constraints Key

- 1. Existing Road and Path Network The site sits between Craigton Road to the north and Airyhall Road to the south with good access to roads and path networks
- 2. Site connectivity The site has excellent connections to the Core Path network
- 3. Green Belt and Green Space Network The site is identified as green belt but should be reconsidered through the current LDP review.
- 4. **Mature Trees and Woodlands** There are mature trees and woodland within and adjacent to the site. These can provide distinct character to the proposed development and will be protected. They are not a constraint.
- 5. South Facing making the most of opportunities for solar gain
- 6. Conservation Area The site lies within the Pitfodels Conservation Area. This does not preclude development but will require a greater design focus.
- 7. Overhead lines Large pylons cross the site in a north easterly direction have been considered in this bid





5.0 DESIGN CONCEPT

The land at Craigton Road, Pitfodels represents a deliverable, considered extension to the existing urban edge. The bid site is under the control of Drum Property Group and is immediately available for development with no constraints. The site can be accessed via Craigton Road to the north (main access point) and to the south by Airyhall Road (emergency access point).

The proposed design concept includes a landscape buffer to north and south to reflect the findings of previous LDP reviews and maintain the open visual nature of the edges of the site as seen from Craigton Road and Airyhall Road. The bid includes approximately 30 units.

Woodland will generally be retained with the main access taken from Craigton Road.

- Limiting housing to development pockets
- Retaining woodland on site
- Landscape buffers north + south
- Access from the north/Emergency access to the south
- Extensive on-site open space + path
 networks
- Appropriate stand off from existing trees



6.0 CONCLUSION

The site is an obvious extension to the existing residential land to the east and through careful design can create a new limited extension to the City where its residents have an exceptional quality of life close to the City. The site is accessible by a range of transport modes.

The proposed would respect the setting and landscape character of the wider area and particularly Pitfodels Conservation Area''

We therefore request that the site is included as an allocation in the forthcoming Aberdeen City Local Development Plan 2021:

'Land at Airyhall Road/Craigton Road, Pitfodels – suitable for residential development of around 30 houses' that ...

- Has good connections to the urban edge
- Will respect the landscape and conservation setting
- Retains and manages woodland
- Adopts the 6 qualities of a successful place promoted by
 The Scottish Government
- Takes access from Craigton road rather than Airyhall (emergency/secondary access only)
- Has clear defensible boundaries;
- Has good access to local footpath networks and urban area of Aberdeen; and
- Will respect the local context and setting