

Scottish Vacant and Derelict Land Survey 2014 Aberdeen

Local Development Plan Team Enterprise, Planning and Infrastructure Aberdeen City Council 01224 523317 Idp@aberdeencity.gov.uk



Scottish Vacant and Derelict Land Survey 2014

Introduction

The Scottish Vacant and Derelict Land Survey (SVDLS) is a survey undertaken to establish the extent and state of vacant and derelict land in Scotland. Aberdeen City Council carries out an annual survey of the local authority area and reports the results to the Scottish Government, who publish the results from every local authority in the country. The Scottish Vacant and Derelict Land Survey is the only national data source for vacant and derelict land. It is available to view or download from the Scottish Government publications webpage (www.scotland.gov.uk/publications).

This report provides an explanation of the SVDLS and provides information about vacant and derelict sites in Aberdeen.

The Process

The survey is done by identifying and recording vacant and derelict land in the city, as well as identifying those sites which have been brought back into use. This is done mainly through planning records and site visits, using the previous year's survey as a starting point.

Our submission to the Scottish Government takes the form of two datasets; one for existing and new sites, and one for sites or parts of sites that have been brought back into productive use.

The Definition of Vacant & Derelict Land

To assess whether a site is vacant or derelict, the Scottish Government has provided the following definitions/categories:

- **Vacant Land** is previously developed land, without physical constraint, which the planning authority has indicated is currently available for redevelopment. The land must not be in use or include a usable building.
- Vacant Land and Buildings is to be used when it is not possible to identify a plot of vacant land on its own without some associated non-derelict buildings (which must be scheduled for demolition). If the buildings are derelict then the site should be classified as derelict.
- **Derelict Sites** are previously developed land, which has a physical constraint caused by its previous use, which hampers its redevelopment or naturalisation. It must not be ready for new development without remediation.

Sites must be at least 0.1 hectares in size to be included in this survey. The base date for SVDLS responses is <u>31st March</u>.

Relationship to Aberdeen Brownfield Potential Study

There is a good degree of overlap between sites that feature on the SVDLS and the Brownfield Potential Study, formerly called the Aberdeen Brownfield Urban Capacity Study. However, the two surveys have different criteria, meaning that some sites only appear on the SVDLS, and vice versa. For more information about the Brownfield Potential Study, please visit: www.aberdeencity.gov.uk/localdevelopmentplan.

Aberdeen City's Vacant & Derelict Land

Following the conclusion of the Vacant and Derelict Land Survey for Aberdeen City, the results are now available. As in previous surveys, land was both added to and subtracted from the survey.

The data presented in this publication was considered correct at the time we compiled the survey in June 2014. We expect the data presented here to become out of date over the course of the year. If you are aware of any inaccuracies in this publication, or wish to let us know of any changes to the status of a site, please get in touch using the contact information displayed on the rear cover.

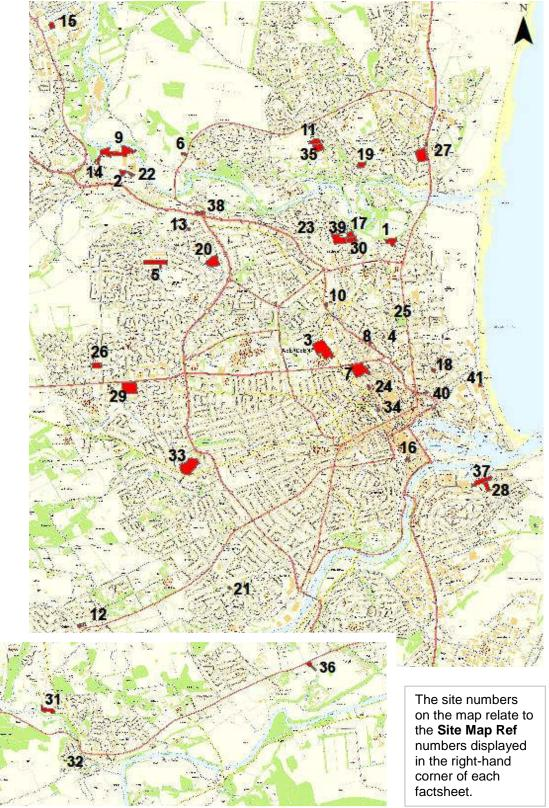
LAND REMOVED FROM THE SURVEY

In total 5.37 hectares (ha) were brought back into productive use since the last survey. The largest development consisted of the 1.51ha site at Cattofield reservoir which will be a residential scheme. Other land brought back into productive use includes:

- 1.2ha has been developed for general industrial use on the site at Cotton Street;
- 0.24ha at Shielhill quarry, 0.1ha at Balnagask Road and 0.23ha at West North Street have all seen residential development take place; and
- Finally, two sites on Palmerston Road, totalling 0.85ha, are being developed as offices.

LAND ADDED TO THE SURVEY

0.2ha of land were added to this year's survey, in the form of two sites. These are Frederick Street East (0.1ha) and the former Jimmy Chung's restaurant, Beach Esplanade (0.1ha). These sites are described as new records (in the 'Database History') in the site descriptions which follow. Overall the area of Vacant & Derelict Land within this year's survey stands at 45.92ha, a decrease of 5.17ha on last year's study.



Aberdeen City Vacant and Derelict Sites

© Crown Copyright. All Rights Reserved. Aberdeen City Council 100023401 (2014)

Scottish Vacant & Derelict Land Survey 2014 – Aberdeen City

Name: DUNBAR HALLS

Address: DON STREET ABERDEEN

Site Type: VACANT LAND

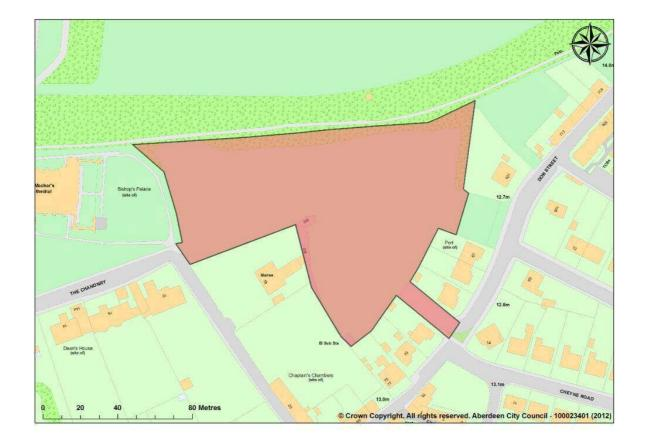
Site Size: 1.23ha

Location Map:

Easting: 394075 Northing: 808775

OS Grid Reference: NJ9407108773

Site Code: 2004-15



Database History: EXISTING RECORD Date First Inspection: 8-2004 Time Vacant/ Derelict: 2001-2004 Previous Use: RESIDENTIAL (OTHER) Development Potential: UNKNOWN

Current or Last Known Owner: OTHER PRIVATE

Current or Last Known Owner 2: N/A

Is it a mixed use site: NO

Name: MUGIEMOSS ROAD, SOUTH SIDE

Address: BUCKSBURN ABERDEEN

Site Type: DERELICT LAND

Site Size: 0.63ha

Easting: 390086 Northing: 809768

OS Grid Reference: NJ9008609768

Site Code: 2005-3b

Location Map:



Database History: EXISTING RECORD

Date First Inspection: 9-2005

Time Vacant/ Derelict: UNKNOWN

Previous Use: TRANSPORT (OTHER)

Development Potential: UNKNOWN

Current or Last Known Owner: OTHER PRIVATE

Current or Last Known Owner 2: N/A

Is it a mixed use site: YES

Preferred Use 1: BUSINESS CLASS Preferred Use 2: RESIDENTIAL Preferred Use 3: OTHER GENERAL INDUSTRY

Name: CORNHILL - UPPER AND LOWER HOSPITALS

Address: BERRYDEN ABERDEEN Easting: 393077 Northing: 807193

Site Type: DERELICT LAND AND BUILDINGS OS Grid Reference: NJ9300007200

Site Size: 4.53ha

Site Code: 2005-4

Location Map:



Database History: EXISTING RECORD

Date First Inspection: 9-2005

Time Vacant/ Derelict: UNKNOWN

Previous Use: COMMUNITY & HEALTH (HOSPITAL)

Development Potential: UNKNOWN

Current or Last Known Owner: HEALTH BOARDS

Current or Last Known Owner 2: N/A

Is it a mixed use site: YES

Preferred Use 1: COMMUNITY & HEALTH Preferred Use 2: RESIDENTIAL Preferred Use 3: N/A Name: 35 FROGHALL ROAD

Address: ABERDEEN

Site Type: DERELICT LAND AND BUILDINGS

Site Size: 0.62ha

Easting: 393965 Northing: 807360

OS Grid Reference: NJ9396507360

Site Code: 2007-1

Location Map:



Database History: EXISTING RECORD

Date First Inspection: 8-2007

Time Vacant/ Derelict: UNKNOWN

Previous Use: OTHER GENERAL INDUSTRIAL

Development Potential: DEVELOPABLE-UNDETERMINED Current or Last Known Owner: UNKNOWN PUBLIC

Current or Last Known Owner 2: N/A

Is it a mixed use site: YES

Preferred Use 1: MIXED USE Preferred Use 2: OTHER GENERAL INDUSTRY Preferred Use 3: RESIDENTIAL

Name: GRANITEHILL ROAD

Address: NORTHFIELD ABERDEEN

Site Type: VACANT LAND

Site Size: 2.4ha

Easting: 390664 Northing: 80846

OS Grid Reference: NJ9066408469

Site Code: 2007-5

Level a level level a level level a level level a level level

Database History: EXISTING RECORD Date First Inspection: 8-2007	Current or Last Known Owner: LOCAL AUTHORITY
Time Vacant/ Derelict: UNKNOWN	Current or Last Known Owner 2: N/A
Previous Use: MANUFACTURING (OTHER)	Is it a mixed use site: NO
Development Potential: DEVELOPABLE-UNDETERMINED	Preferred Use 1: BUSINESS CLASS Preferred Use 2: OTHER GENERAL INDUSTRY Preferred Use 3: MANUFACTURING

Location Map:

Name: PERSLEY FARM BUILDINGS

Address: PERSLEY ABERDEEN

Site Type: DERELICT BUILDINGS

Site Size: 0.33ha

Easting: 391038 Northing: 810058

OS Grid Reference: NJ9103810058

Site Code: 2007-8

Location Map:



Database History: EXISTING RECORD

Date First Inspection: 8-2007

Time Vacant/ Derelict: Unknown

Previous Use: AGRICULTURE (OTHER)

Development Potential: DEVELOPABLE-UNDETERMINED Current or Last Known Owner: OTHER PRIVATE

Current or Last Known Owner 2: N/A

Is it a mixed use site: NO

Preferred Use 1: AGRICULTURE Preferred Use 2: N/A Preferred Use 3: N/A Name: BROADFORD WORKS

Address: HUTCHEON STREET ABERDEEN

Site Type: DERELICT LAND AND BUILDINGS

Site Size: 3.7ha

Location Map:

Easting: 393615 Northing: 806896

OS Grid Reference: NJ9361506896

Site Code: 2008-2

Torm Copyright, All rights reserved, Aberdeen Chr, Coursel + 10002401 (2012)

Database History: EXISTING RECORD

Date First Inspection: 10-2008

Time Vacant/ Derelict: UNKNOWN

Previous Use: OTHER GENERAL INDUSTRIAL

Development Potential: DEVELOPABLE-MEDIUM TERM Current or Last Known Owner: OTHER PRIVATE

Current or Last Known Owner 2: N/A

Is it a mixed use site: YES

Preferred Use 1: MIXED USE Preferred Use 2: N/A Preferred Use 3: N/A

Name: FORMER HSE BUILDING

Address: CAUSEWAYEND ABERDEEN

Site Type: DERELICT LAND AND BUILDINGS

Site Size: 0.16ha

Easting: 393755 Northing: 807278

OS Grid Reference: NJ9375507278

Site Code: 2008-3

Crow Copyright. All rights reserved. Aberdeen City Coursell - 100023401 (2012)

Location Map:

Database History: EXISTING RECORD

Date First Inspection: 10-2008

Time Vacant/ Derelict: UNKNOWN

Previous Use: OFFICES

Development Potential: DEVELOPABLE-SHORT TERM Current or Last Known Owner: OTHER NATIONAL/LOCAL GOVERNMENT

Current or Last Known Owner 2: N/A

Is it a mixed use site: YES

Preferred Use 1: MIXED USE Preferred Use 2: N/A Preferred Use 3: N/A

Name: MUGIEMOSS ROAD, REMAINING NORTH SIDE

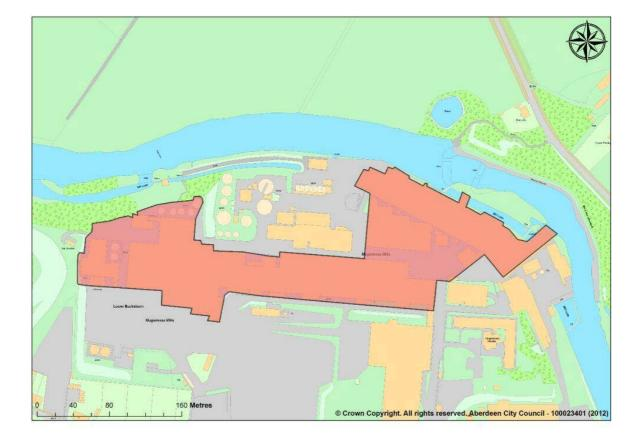
Address: BUCKSBURN ABERDEEN Easting: 390037 Northing: 810060

Site Type: VACANT LAND AND BUILDINGS OS Grid Reference: NJ9010010000

Site Size: 3.8ha

Site Code: 2008-6a

Location Map:



Database History: EXISTING RECORD	Current or Last Known Owner: OTHER PRIVATE
Date First Inspection: 9-2005 Time Vacant/ Derelict: UNKNOWN	Current or Last Known Owner 2: N/A
Previous Use: MANUFACTURING (PAPER)	Is it a mixed use site: YES
Development Potential: DEVELOPABLE-SHORT TERM	Preferred Use 1: BUSINESS CLASS Preferred Use 2: RESIDENTIAL Preferred Use 3: OTHER GENERAL INDUSTRY

Name: BALGOWNIE MACHINE CENTRE

Address: GREAT NORTHERN ROAD ABERDEEN

Site Type: DERELICT LAND AND BUILDINGS

Site Size: 0.3ha

Easting: 393114 Northing: 807853

OS Grid Reference: NJ9311407853

Site Code: 2009-4

Location Map:



Database History: EXISTING RECORD

Date First Inspection: 7-2009

Time Vacant/ Derelict: UNKNOWN

Previous Use: OTHER

Development Potential: DEVELOPABLE-UNDETERMINED Current or Last Known Owner: UNKNOWN PRIVATE

Current or Last Known Owner 2: N/A

Is it a mixed use site: YES

Preferred Use 1: MIXED USE Preferred Use 2: OTHER GENERAL INDUSTRY Preferred Use 3: RESIDENTIAL

Name: EX-BARRACUDAS

Address: BALGOWNIE ABERDEEN

Site Type: DERELICT LAND AND BUILDINGS

Site Size: 1ha

Easting: 392962 **Northing:** 810235

OS Grid Reference: NJ9296210235

Site Code: 2009-5

Location Map:



Database History: EXISTING RECORD

Date First Inspection: 7-2009

Time Vacant/ Derelict: UNKNOWN

Previous Use: RECREATION & LEISURE LEISURE

Development Potential: DEVELOPABLE-SHORT TERM Current or Last Known Owner: UNKNOWN PRIVATE

Current or Last Known Owner 2: N/A

Is it a mixed use site: YES

Preferred Use 1: RECREATION & Preferred Use 2: COMMUNITY & HEALTH Preferred Use 3: N/A

Name: CULTS PUMPING STATION

Address: NORTH DEESIDE ROAD ABERDEEN

Site Type: DERELICT LAND AND BUILDINGS

Site Size: 0.69ha

Easting: 389506 Northing: 803133

OS Grid Reference: NJ8950603133

Site Code: 2010-4

Location Map:



Database History: EXISTING RECORD

Date First Inspection: 8-2010

Time Vacant/ Derelict: 2009

Previous Use: UTILITY SERVICES

Development Potential: DEVELOPABLE SHORT TERM

Current or Last Known Owner: WATER AUTHORITY

Current or Last Known Owner 2: N/A

Is it a mixed use site: YES

Name: LOGIE STORES

Address: LOGIE PLACE ABERDEEN

Site Type: DERELICT LAND AND BUILDINGS

Site Size: 0.12ha

Easting: 391093 Northing: 808957

OS Grid Reference: NJ9109308957

Site Code: 2010-5



Location Map:

Database History: EXISTING RECORD

Date First Inspection: 8-2010

Time Vacant/ Derelict: UNKNOWN

Previous Use: RETAILING

Development Potential: UNKNOWN

Current or Last Known Owner: OWNERSHIP UNKNOWN

Current or Last Known Owner 2: N/A

Is it a mixed use site: YES

Preferred Use 1: RETAILING Preferred Use 2: RESIDENTIAL Preferred Use 3: MIXED USE Name: MUGIEMOSS WEST

Address: MUGIEMOSS ROAD ABERDEEN

Site Type: VACANT LAND

Site Size: 0.45ha

Easting: 389775 Northing: 809984

OS Grid Reference: NJ8977509984

Site Code: 2010-6

Location Map:



Database History: EXISTING RECORD

Date First Inspection: 8-2010

Time Vacant/ Derelict: 2010

Previous Use: RESIDENTIAL (HOUSING)

Development Potential DEVELOPABLE-SHORT TERM Current or Last Known Owner: UNKNOWN PRIVATE

Current or Last Known Owner 2: N/A

Is it a mixed use site: YES

Name: EX-BP CAR PARK

Address: WELLHEADS AVENUE, DYCE ABERDEEN Easting: 389087 Northing: 811936

Site Type: DERELICT BUILDINGS

Site Size: 0.57ha

OS Grid Reference: NJ8908711936

Site Code: 2010-7

Location Map:



Database History: EXISTING RECORD

Date First Inspection: 8-2010

Time Vacant/ Derelict: 2009

Previous Use: VEHICLE PARKING

Development Potential: DEVELOPABLE-MEDIUM TERM Current or Last Known Owner: OTHER PRIVATE

Current or Last Known Owner 2: N/A

Is it a mixed use site: YES

Preferred Use 1: RESIDENTIAL Preferred Use 2: OFFICES Preferred Use 3: OTHER

Name: FORMER WORKS , PALMERSTON ROAD

Address: PALMERSTON ROAD ABERDEEN **Easting:** 394294 **Northing:** 805538

Site Type: DERELICT LAND AND BUILDINGS

Site Size: 0.29ha

OS Grid Reference: NJ9429405538

Site Code: 2011-10

Location Map:



Database History: EXISTING RECORD	Current or Last Known Owner: UNKNOWN PRIVATE
Date First Inspection: 9-2011	Current or Last
Time Vacant/ Derelict: UNKNOWN	Known Owner 2: N/A
Previous Use: MANUFACTURING (OTHER)	Is it a mixed use site: YES
Development Potential: DEVELOPABLE-MEDIUM TERM	Preferred Use 1: OFFICES Preferred Use 2: OTHER GENERAL INDUSTRY Preferred Use 3: MANUFACTURING

Name: FORMER ABERDON HOUSE CARE HOME

Address: CONINGHAM ROAD ABERDEEN Easting: 393465 Northing: 808877

Site Type: VACANT LAND

Site Size: 0.64ha

OS Grid Reference: NJ9346508877

Site Code: 2011-11

Location Map:



Database History: EXISTING RECORD

Date First Inspection: 9-2011

Time Vacant/ Derelict: 2010

Previous Use: COMMUNITY & HEALTH (OTHER)

Development Potential DEVELOPABLE-MEDIUM TERM Current or Last Known Owner: LOCAL AUTHORITY

Current or Last Known Owner 2: N/A

Is it a mixed use site: NO

Name: FORMER WAREHOUSE & WORKS

Address: DUFF STREET ABERDEEN

Site Type: DERELICT LAND AND BUILDINGS

Site Size: 0.3ha

Easting: 394691 Northing: 806883

OS Grid Reference: NJ9469106883

Site Code: 2011-3

Location Map:



Database History: EXISTING RECORD

Date First Inspection: 9-2011

Time Vacant/ Derelict: UNKNOWN

Previous Use: STORAGE (OTHER)

Development Potential: DEVELOPABLE-MEDIUM TERM Current or Last Known Owner: UNKNOWN PRIVATE

Current or Last Known Owner 2: N/A

Is it a mixed use site: YES

Name: FORMER BALGOWNIE PRIMARY SCHOOL

Address: TARBOTHILL ROAD ABERDEEN Easting: 393631 Northing: 809903

Site Type: VACANT LAND

Site Size: 0.71ha

OS Grid Reference: NJ9360009900

Site Code: 2011-5

Location Map:



Database History: EXISTING RECORD

Date First Inspection: 9-2011

Time Vacant/ Derelict: 2010

Previous Use: EDUCATION

Development Potential: UNKNOWN

Current or Last Known Owner: LOCAL AUTHORITY

Current or Last Known Owner 2: N/A

Is it a mixed use site: NO

Name: FORMER SMITHFIELD PRIMARY SCHOOL

Address: SMITHFIELD DRIVE ABERDEEN **Easting:** 391455 **Northing:** 808474

Site Type: VACANT LAND

Site Size: 2.27ha

OS Grid Reference: NJ9145508474

Site Code: 2011-6

Location Map:



Database History: EXISTING RECORD

Date First Inspection: 9-2011

Time Vacant/ Derelict: 2010

Previous Use: EDUCATION

Development Potential: DEVELOPABLE-MEDIUM TERM Current or Last Known Owner: LOCAL AUTHORITY

Current or Last Known Owner 2: N/A

Is it a mixed use site: NO

Name: COPPER BEECH

Address: AUCHINYELL ROAD ABERDEEN

Site Type: VACANT LAND

Site Size: 0.18ha

Easting: 391701 Northing: 803697

OS Grid Reference: NJ9170103697

Site Code: 2012-1

Location Map:



Database History: EXISTING RECORD

Date First Inspection: 7-2012

Time Vacant/ Derelict: 2010

Previous Use: PUBLIC HOUSE

Development Potential: DEVELOPABLE-SHORT TERM Current or Last Known Owner: UNKNOWN PRIVATE

Current or Last Known Owner 2: N/A

Is it a mixed use site: NO

Name: MUGIEMOSS SOUTH EAST

Address: MUGIEMOSS ROAD ABERDEEN

Site Type: VACANT LAND AND BUILDINGS

Site Size: 0.26ha

Easting: 390257 Northing: 809754

OS Grid Reference: NJ9025709754

Site Code: 2012-10

Location Map:



Database History: EXISTING RECORD

Date First Inspection: 7-2012

Time Vacant/ Derelict: 2012

Previous Use: UNKNOWN

Development Potential: DEVELOPABLE-MEDIUM TERM Current or Last Known Owner: UNKNOWN PRIVATE

Current or Last Known Owner 2: N/A

Is it a mixed use site: YES

Preferred Use 1: MIXED USE Preferred Use 2: RESIDENTIAL Preferred Use 3: N/A Name: 1 WESTERN ROAD

Address: 1 WESTERN ROAD ABERDEEN

Site Type: DERELICT LAND AND BUILDINGS

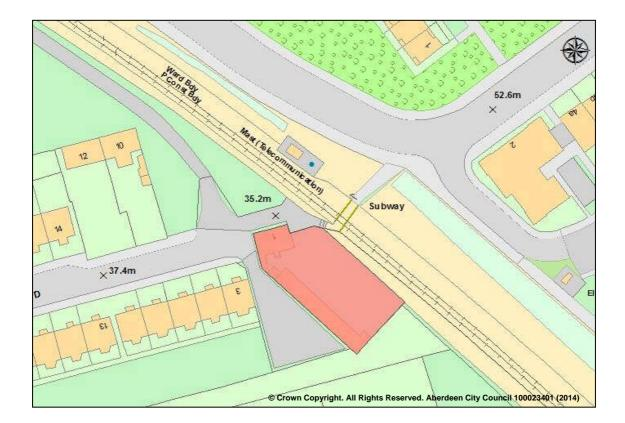
Site Size: 0.1ha

Easting: 392859 Northing: 808837

OS Grid Reference: NJ92850883

Site Code: 2012-2

Location Map:



Database History: EXISTING RECORD

Date First Inspection: 7--2012

Time Vacant/ Derelict: 2010

Previous Use: HOUSING (HOUSING)

Development Potential: DEVELOPABLE-MEDIUM TERM Current or Last Known Owner: UNKNOWN PRIVATE

Current or Last Known Owner 2: N/A

Is it a mixed use site: NO

Name: FORMER AMBASSADOR SNOOKER HALL

Address: JOHN STREET ABERDEEN Easting: 393729 Northing: 806648

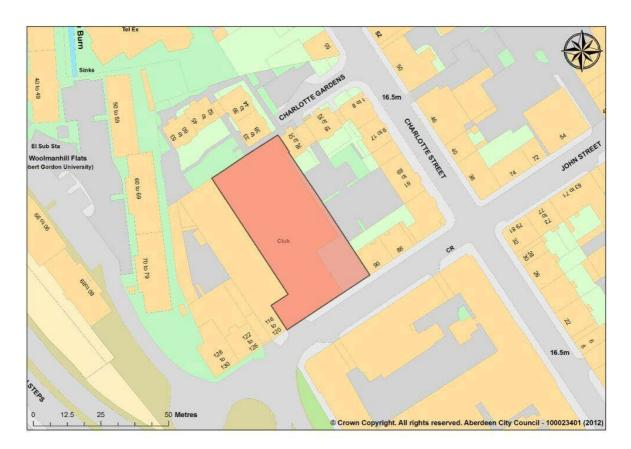
Site Type: DERELICT BUILDINGS

Site Size: 0.19ha

OS Grid Reference: NJ9372906648

Site Code: 2012-3

Location Map:



Database History: EXISTING RECORD

Date First Inspection: 7-2012

Time Vacant/ Derelict: 2010

Previous Use: SNOOKER HALL

Development Potential: DEVELOPABLE-SHORT TERM Current or Last Known Owner: OTHER PRIVATE

Current or Last Known Owner 2: N/A

Is it a mixed use site: NO

Name: ST PETERS NURSERY SCHOOL

Address: SPITAL ABERDEEN

Site Type: DERELICT LAND AND BUILDINGS

Site Size: 0.1ha

Easting: 393997 Northing: 807724

OS Grid Reference: NJ9399707724

Site Code: 2012-4

Location Map:



Database History: EXISTING RECORD

Date First Inspection: 7-2012

Time Vacant/ Derelict: 2009

Previous Use: EDUCATION

Development Potential: DEVELOPABLE-SHORT TERM Current or Last Known Owner: LOCAL AUTHORITY

Current or Last Known Owner 2: N/A

Is it a mixed use site: YES

Name: FORMER GREENFERN INFANT SCHOOL

Address: MAIDENCRAIG PLACE ABERDEEN Easting: 389742 Northing: 806958

Site Type: VACANT LAND

Site Size: 0.9ha

Site Code: 2012-5

OS Grid Reference: NJ8974206958

Location Map:



Database History: EXISTING RECORD

Date First Inspection: 7-2012

Time Vacant/ Derelict: 2011

Previous Use: EDUCATION

Development Potential: DEVELOPABLE-SHORT TERM Current or Last Known Owner: LOCAL AUTHORITY

Current or Last Known Owner 2: N/A

Is it a mixed use site: NO

Name: FORMER BALGOWNIE CENTRE

Address: NORTH DONSIDE ROAD ABERDEEN

Site Type: VACANT LAND

Site Size: 2.25ha

Easting: 394484 Northing: 810050

OS Grid Reference: NJ9448410050

Site Code: 2012-6

Location Map:



Database History: EXISTING RECORD

Date First Inspection: 7-2012

Time Vacant/ Derelict: 2012

Previous Use: EDUCATION

Development Potential: DEVELOPABLE-SHORT TERM Current or Last Known Owner: OTHER NON-CROWN

Current or Last Known Owner 2: N/A

Is it a mixed use site: YES

Name: FORMER VICTORIA ROAD PRIMARY SCHOOL

Address: VICTORIA ROAD, TORRY ABERDEEN Easting: 395462 Northing: 805179

Site Type: DERELICT LAND AND BUILDINGS OS Grid Reference: NJ9546205179

Site Size: 0.67ha

Site Code: 2012-7

Location Map:



Database History: EXISTING RECORD

Date First Inspection: 7-2012

Time Vacant/ Derelict: 2011

Previous Use: EDUCATION

Development Potential: DEVELOPABLE-MEDIUM TERM Current or Last Known Owner: LOCAL AUTHORITY

Current or Last Known Owner 2: N/A

Is it a mixed use site: YES

Name: FORMER SUMMERHILL ACADEMY

Address: LANG STRACHT ABERDEEN

Site Type: VACANT LAND

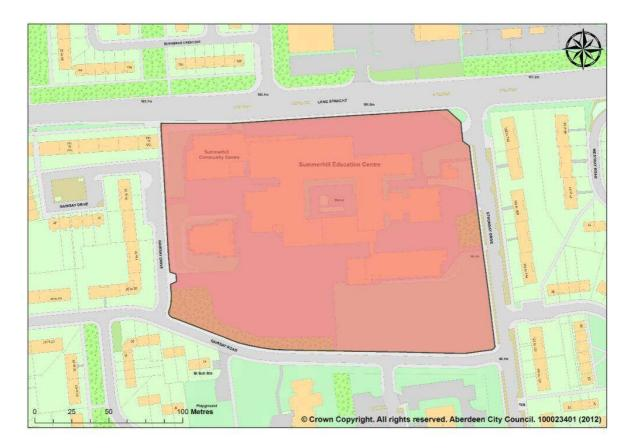
Site Size: 3.3ha

Easting: 390223 Northing: 806629

OS Grid Reference: NJ9022306629

Site Code: 2012-8

Location Map:



Database History: EXISTING RECORD

Date First Inspection: 7-2012

Time Vacant/ Derelict: 2012

Previous Use: EDUCATION

Development Potential: DEVELOPABLE-SHORT TERM Current or Last Known Owner: OTHER PRIVATE

Current or Last Known Owner 2: N/A

Is it a mixed use site: YES

Preferred Use 1: RETAILING Preferred Use 2: RESIDENTIAL Preferred Use 3: MIXED USE Name: FORMER ST MACHAR PRIMARY SCHOOL

Address: CONINGHAM ROAD ABERDEEN Easting: 393479 Northing: 808795

Site Type: DERELICT LAND AND BUILDINGS OS Grid Reference: NJ9347908795

Site Size: 1.01ha

Site Code: 2012-9

Location Map:



Database History: EXISTING RECORD

Date First Inspection: 7-2012

Time Vacant/ Derelict: 2011

Previous Use: EDUCATION

Development Potential: DEVELOPABLE-SHORT TERM Current or Last Known Owner: LOCAL AUTHORITY

Current or Last Known Owner 2: N/A

Is it a mixed use site: YES

Preferred Use 1: RESIDENTIAL Preferred Use 2: COMMUNITY & HEALTH Preferred Use 3: N/A

Name: FORMER CULTER TIP

Address: PETERCULTER AB1 0NL

Site Type: DERELICT LAND

Site Size: 1.09ha

Easting: 383093 Northing: 801326

OS Grid Reference: NJ8300001200

Site Code: 5544L21101

Location Map:



Database History: EXISTING RECORD

Date First Inspection: 11-1988

Time Vacant/ Derelict: UNKNOWN

Previous Use: REFUSE TIP LEISURE

Development Potential: DEVELOPABLE-UNDETERMINED Current or Last Known Owner: OTHER PRIVATE

Current or Last Known Owner 2: N/A

Is it a mixed use site: NO

Preferred Use 1: RECREATION & Preferred Use 2: PASSIVE OPEN SPACE Preferred Use 3: N/A Name: UPPER MEAL MILL

Address: KENNERTY MILLS ROAD PETERCULTER, AB1 0LR

Site Type: DERELICT LAND AND BUILDINGS

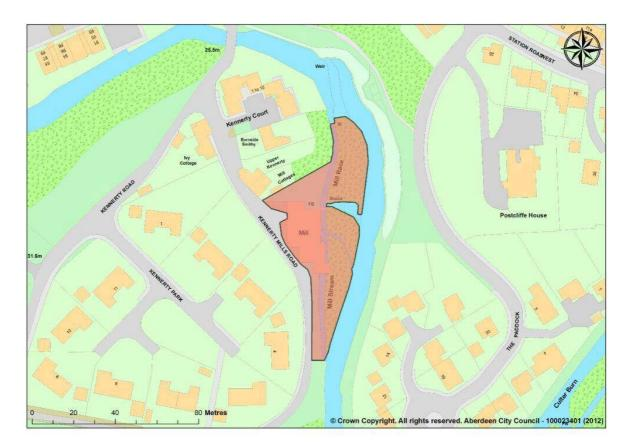
Site Size: 0.26ha

Easting: 383608 Northing: 800461

OS Grid Reference: NJ8360800461

Site Code: 5544PR1104

Location Map:



Database History: EXISTING RECORD	Current or Last Known Owner: OTHER PRIVATE
Date First Inspection: 10-1988	
Time Vacant/ Derelict: UNKNOWN	Current or Last Known Owner 2: N/A
Previous Use: MANUFACTURING (OTHER)	Is it a mixed use site: NO
Development Potential: UNKNOWN	Preferred Use 1: RESIDENTIAL Preferred Use 2: N/A Preferred Use 3: N/A

Name: RUBISLAW QUARRY

Address: QUEENS ROAD HILL OF RUBISLAW ABERDEEN

Site Type: DERELICT LAND

Site Size: 4.4ha

Easting: 391107 Northing: 805467

OS Grid Reference: NJ9110005400

Site Code: 6427L17023

Location Map:



Database History: EXISTING RECORD Current or Last Date First Inspection: 5-1990 Current or Last Time Vacant/ Derelict: 1980 OR EARLIER Known Owner 2: N/A Previous Use: QUARRY Is it a mixed use site: NO **Development Potential: UNKNOWN**

Known Owner: OTHER PRIVATE

Name: TRIPLE KIRKS

Address: 65 BELMONT STREET SCHOOLHILL , AB1 1JS

Site Type: DERELICT LAND AND BUILDINGS

Site Size: 0.14ha

Easting: 393881 Northing: 806308

OS Grid Reference: NJ9388106308

Site Code: 7826M30005

Cer Park At Gallery and Regional Museum Baildings Grammar School (atter) Bailuis Grammar B

Location Map:

Database History: EXISTING RECORD

Date First Inspection: 8-1988

Time Vacant/ Derelict: UNKNOWN

Previous Use: CHURCH

Development Potential: DEVELOPABLE-MEDIUM TERM Current or Last Known Owner: OTHER PRIVATE

Current or Last Known Owner 2: N/A

Is it a mixed use site: YES

Preferred Use 1: MIXED USE Preferred Use 2: RETAILING Preferred Use 3: OFFICES

Name: BALGOWNIE HOME FARM

Address: BALGOWNIE ROAD BRIDGE OF FON

Site Type: DERELICT LAND AND BUILDINGS

Site Size: 1.3ha

Easting: 392966 Northing: 810153

OS Grid Reference: NJ92961015

Site Code: 2013-1

Location Map:



Database History: EXISTING RECORD

Date First Inspection: 06-2013

Time Vacant/ Derelict: UNKNOWN

Previous Use: AGRICULTURE

Development Potential: UNKNOWN Current or Last Known Owner: UNKNOWN

Current or Last Known Owner 2: N/A

Is it a mixed use site: NO

Name: WATERWHEEL INN

Address: NORTH DEESIDE ROAD MILTON OF MURTLE

Site Type: DERELICT LAND AND BUILDINGS

Site Size: 0.54ha

Easting: 387251 Northing: 802013

OS Grid Reference: NJ87250201

Site Code: 2013-2

Location Map:



Database History: EXISTING RECORD

Date First Inspection: 06-2013

Time Vacant/ Derelict: UNKNOWN

Previous Use: HOTEL/RESTAURANT

Development Potential: UNKNOWN Current or Last Known Owner: UNKNOWN

Current or Last Known Owner 2: N/A

Is it a mixed use site: NO

Name: ABBEY ROAD NORTH

Address: TORRY ABERDEEN

Site Type: DERELICT LAND AND BUILDINGS

Site Size: 1.51ha

Easting: 395391 Northing: 805259

OS Grid Reference: NJ9530005200

Site Code: 9619

Location Map:



Database History: EXISTING RECORD

Date First Inspection: 9-1996

Time Vacant/ Derelict: 1996-2000

Previous Use: STORAGE (OIL)

Development Potential: UNKNOWN

Current or Last Known Owner: OTHER PRIVATE

Current or Last Known Owner 2: N/A

Is it a mixed use site: YES

Preferred Use 1: MIXED USE Preferred Use 2: OTHER GENERAL INDUSTRY Preferred Use 3: RESIDENTIAL

Name: EX GARAGE AND THE COLWYN

Address: 868-870 GREAT NORTHERN ROAD, ABERDEEN

Site Type: DERELICT LAND

Site Size: 0.53ha

Easting: 391243 Northing: 809204

OS Grid Reference: NJ9124309204

Site Code: 200020

Location Map:



Database History: EXISTING RECORD

Date First Inspection: 11-2000

Time Vacant/ Derelict: 1996-2000

Previous Use: RETAILING

Development Potential: DEVELOPABLE-UNDETERMINED Current or Last Known Owner: UNKNOWN PRIVATE

Current or Last Known Owner 2: OTHER NATIONAL/LOCAL GOVERNMENT

Is it a mixed use site: YES

Preferred Use 1: MIXED USE Preferred Use 2: RETAILING Preferred Use 3: BUSINESS CLASS Name: FORMER TILLYDRONE PRIMARY SCHOOL

Address: HARRIS DRIVE, TILLYDRONE ABERDEEN Easting: 393297 Northing: 808796

Site Type: VACANT LAND

Site Size: 2.11ha

Site Code: 200118

OS Grid Reference: NJ9330008800

Location Map:



Database History: EXISTING RECORD

Date First Inspection: 9-2001

Time Vacant/ Derelict: 2001-2004

Previous Use: EDUCATION

Development Potential: DEVELOPABLE-MEDIUM TERM Current or Last Known Owner: LOCAL AUTHORITY

Current or Last Known Owner 2: N/A

Is it a mixed use site: YES

Preferred Use 1: RESIDENTIAL Preferred Use 2: COMMUNITY & HEALTH Preferred Use 3: PASSIVE OPEN SPACE

Name: FREDERICK STREET EAST

Address: FREDERICK STREET ABERDEEN

Site Type: DERELICT LAND

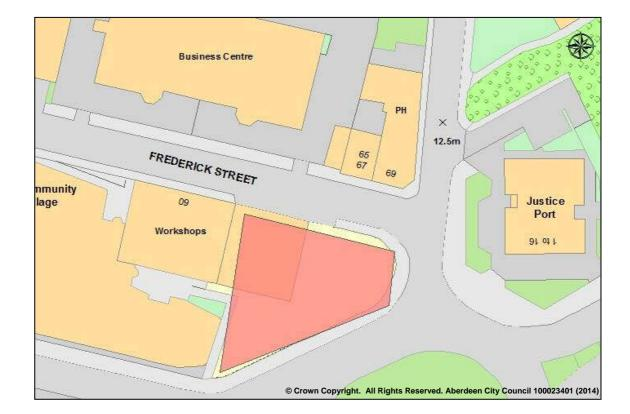
Site Size: 0.1ha

Location Map:

Easting: 394578 Northing: 806566

OS Grid Reference: NJ9457806566

Site Code: 2014-1



Database History: NEW RECORD	Current or Last Known Owner: UNKNOWN PRIVATE
Date First Inspection: 2014	Current or Last
Time Vacant/ Derelict: UNKNOWN	Known Owner 2: N/A
Previous Use: INDUSTRIAL/WAREHOUSE	Is it a mixed use site: YES
Development Potential: DEVELOPABLE-SHORT TERM	Preferred Use 1: MIXED USE Preferred Use 2: N/A
	Preferred Use 3: N/A

Name: FORMER JIMMY CHUNG'S RESTAURANT

Address: BEACH ESPLANADE ABERDEEN Easting: 395373 Northing: 806678

Site Type: DERELICT LAND

Site Size: 0.1ha

Site Code: 2014-2

OS Grid Reference: NJ9537306678

Location Map:



Database History: NEW RECORD

Date First Inspection: 2014

Time Vacant/ Derelict: 2014

Previous Use: RESTAURANT

Development Potential: DEVELOPABLE-SHORT TERM Current or Last Known Owner: UNKNOWN PRIVATE

Current or Last Known Owner 2: N/A

Is it a mixed use site: YES

Preferred Use 1: LEISURE/FOOD AND DRINK Preferred Use 2: N/A Preferred Use 3: N/A If you have any questions about this report, or you wish to update us on its content, please contact:



Grace Harrison Local Development Plan Team

grharrison@aberdeencity.gov.uk 01224 523325



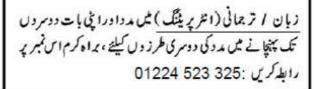
For help with **language / interpreting** and other formats of communication support, please contact:

ভাষা/ইন্টারপ্রেটিং এবং অন্যান্য ফরমেটের যোগাযোগ সাহায্যের জন্য দয়া করে : 01224 523 325 নম্বরে যোগাযোগ করবেন।

如果需要語言/傳譯及其他形式的傳訊支援服務 請聯絡:01224 523 325°

Если требуется помощь при выборе языка / переводчика или других способов общения, звоните по телефону:01224 523 325

للحصول على مساعدة بخصوص اللغة/الترجمة و وسائط الاتصال الأخرى، الرجاء الاتصال بالرقم التالي:325 523 01224



W razie potrzebu pomocy z językiem angielskim albo z tłumaczeniem, albo jakiej kolwiek innej pomocy do porozumienia, proszę skontaktować: 01224 523 325

Planning and Sustainable Development Enterprise, Planning and Infrastructure Aberdeen City Council Marischal College Broad Street ABERDEEN AB10 1AB www.aberdeencity.gov.uk