#### **CULTS BIELDSIDE AND MILLTIMBER COMMUNITY COUNCIL**



### Aberdeen City Local Development Plan Update

Comments and ideas developed at the CBMCC meeting 23 May 2013.

#### **Transport & Accessibility**

#### Strengths

- T1 Good bus service to and from the city (First and Stagecoach)
- T2 Deeside railway line footpath is highly valued and used; it should be maintained and protected.

#### **Problems**

- T3 The road network, particularly the North Deeside road, is running at capacity in peak travel times; new developments will only make it worse.
- T4 Congestion at the junction of the B979 and North Deeside road; will the design of the junction with AWPR eliminate this?
- T5 Traffic congestion in Cults village.
- T6 Too many speed bumps through Aberdeen area.
- T7 Need better parking throughout the Cults, Bieldside, Milltimber area.
- T8 Traffic speed along Baillieswells road.
- T9 Poor road maintenance and multiple potholes in roads throughout the area.

- T10 Persuade First Bus and Stagecoach to alter their schedules so that buses are staggered and do not run at exactly the same time along the route.
- T11 Build a footpath/cycle path on the northern side of the North Deeside road linking Peterculter to Cults and on to Aberdeen.
- T12 Publish a map of what the area will look like once the approved and planned housing developments are completed.
- T13 A new footpath along the bank of the river Dee.
- T14 A link road around Cults to take traffic out of the village centre.
- T15 Allow all school pupils in uniform to travel on local buses on child fares.
- T16 Ensure an early implementation of the Kirk Brae/Craigton road link around the Friarsfield deve lopment.
- T17 Small bus service to run through the housing developments to enable the elderly to travel to Aberdeen.

### **Aberdeen City Local Development Plan Update**

Comments and ideas developed at the CBMCC meeting 23 May 2013.

### **Housing, Business and Local Facilities**

#### Strengths

- H1 Cults, Bieldside and Milltimber is a pleasant area to live in.
- H2 The area has good schools
- H3 There are good local shops in Bieldside and Cults.

#### **Problems**

- H4 Too many large houses are being built in new developments where are the smaller houses for first time buyers and bungalows for elderly people wishing to downsize?
- H5 Splitting feus and overdevelopment along North Deeside Road and adjacent areas.
- H6 Parking near shops can be difficult.
- H7 There are significant new housing developments planned at Friarsfield and Oldfold which will place strain on local facilities e.g. schooling; no further developments should be planned until the impacts of these and the benefit of the AWPR can been seen.

- H8 Review business rates and reduce in the villages to encourage new businesses e.g. a bakery.
- H9 Ensure a mix of property size and type e.g. bungalows, is included in new housing development proposals to allow for first time buyers and elderly wishing to downsize.
- H10 Ensure new housing developments make a contribution to existing community facilities.
- H11 Build a new Cults primary school on a new site and release the buildings/space to use as an annexe for Cults academy.
- H12 Delay the Countesswells development until the road infrastructure in the surrounding area is improved to accommodate the increased traffic.

### **Aberdeen City Local Development Plan Update**

Comments and ideas developed at the CBMCC meeting 23 May 2013.

### **Architecture, Urban Design and Historic Environment**

#### Strengths

- A1 The new Cults Academy is attractive, light and airy.
- A2 -The historic "Shakin' Briggie" is a local landmark, which is at risk due to its deterioration.
- A3 Allan park

#### **Problems**

A4 - Continued development in the area is reducing the amount of green space and impacting the open feel of the area.

- A5 Ensure building materials for new developments match those of surrounding areas e.g. seeing sandstone buildings adjacent to granite buildings in Cults.
- A6 Preserve the larger granite houses along the North Deeside road and adjoining roads.
- A7 Enhance the amenity of Allan Park.

### <u>Aberdeen City Local Development Plan Update</u>

Comments and ideas developed at the CBMCC meeting 23 May 2013.

#### **Natural Environment**

#### Strengths

- E1 Deeside railway line footpath
- E2 Presence of trees along the railway line path and surrounding areas.
- E3 Green space on either side of the river Dee.

#### **Problems**

- E4 An increase in potential for flooding due to new housing developments reducing natural drainage capacity.
- E5 New housing developments are reducing the green space.
- E6 Stop developments of windfarms close to housing.

- E7 A new walking path around the local reservoir.
- E8 Establish and maintain a riverside footpath.
- E9 Stricter control of building in a flood plain.
- E10 Ensure the Deeside railway line path is maintained and protected; no new housing nearby and no closure of the path to enable housing development.
- E11 Ensure the design of the AWPR incorporates a safe routing of the Deeside railway line path.
- E12 Open up the path down Murtle Den which was blocked (illegally?) some years ago.

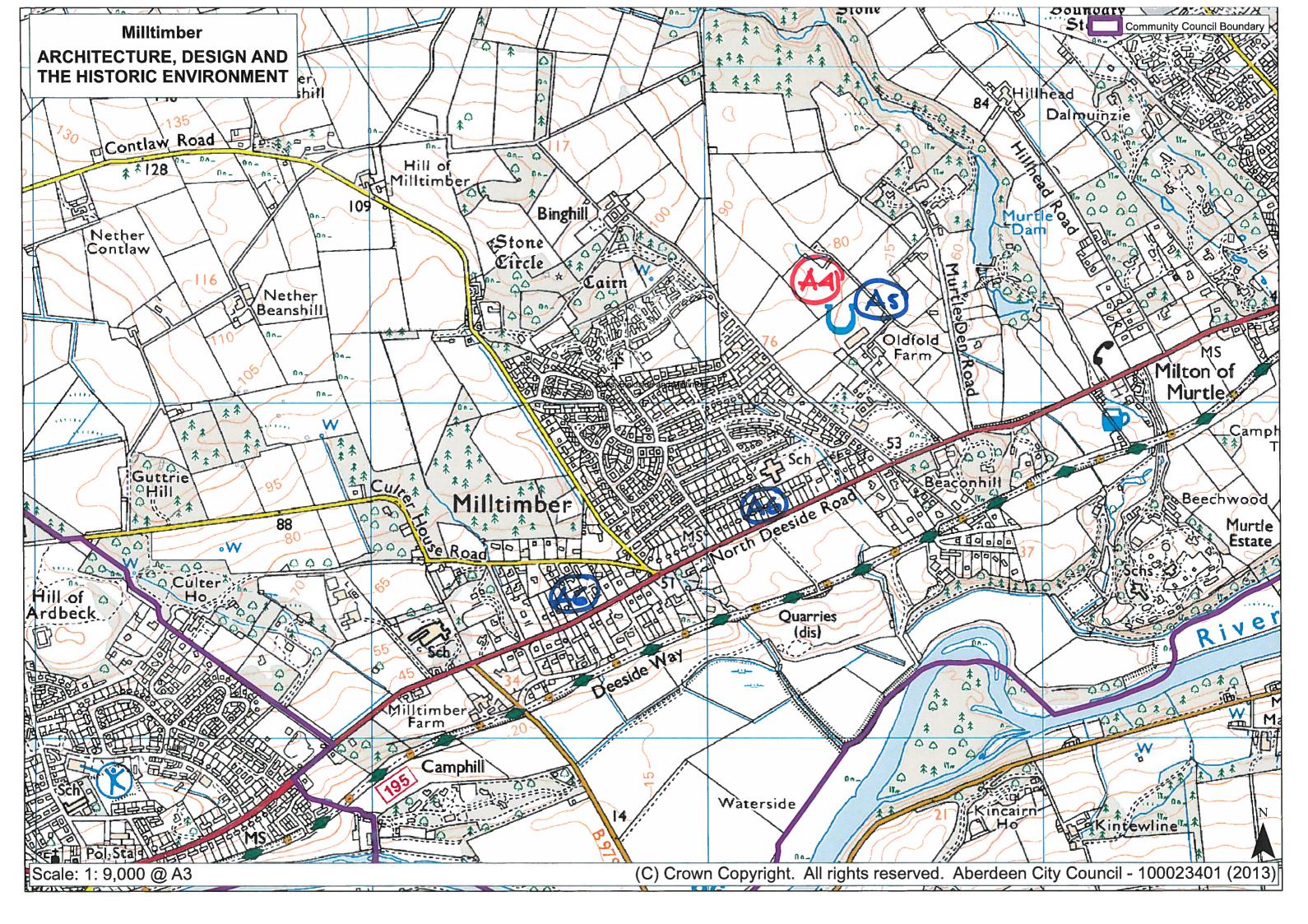
# **Photograph Challenge**

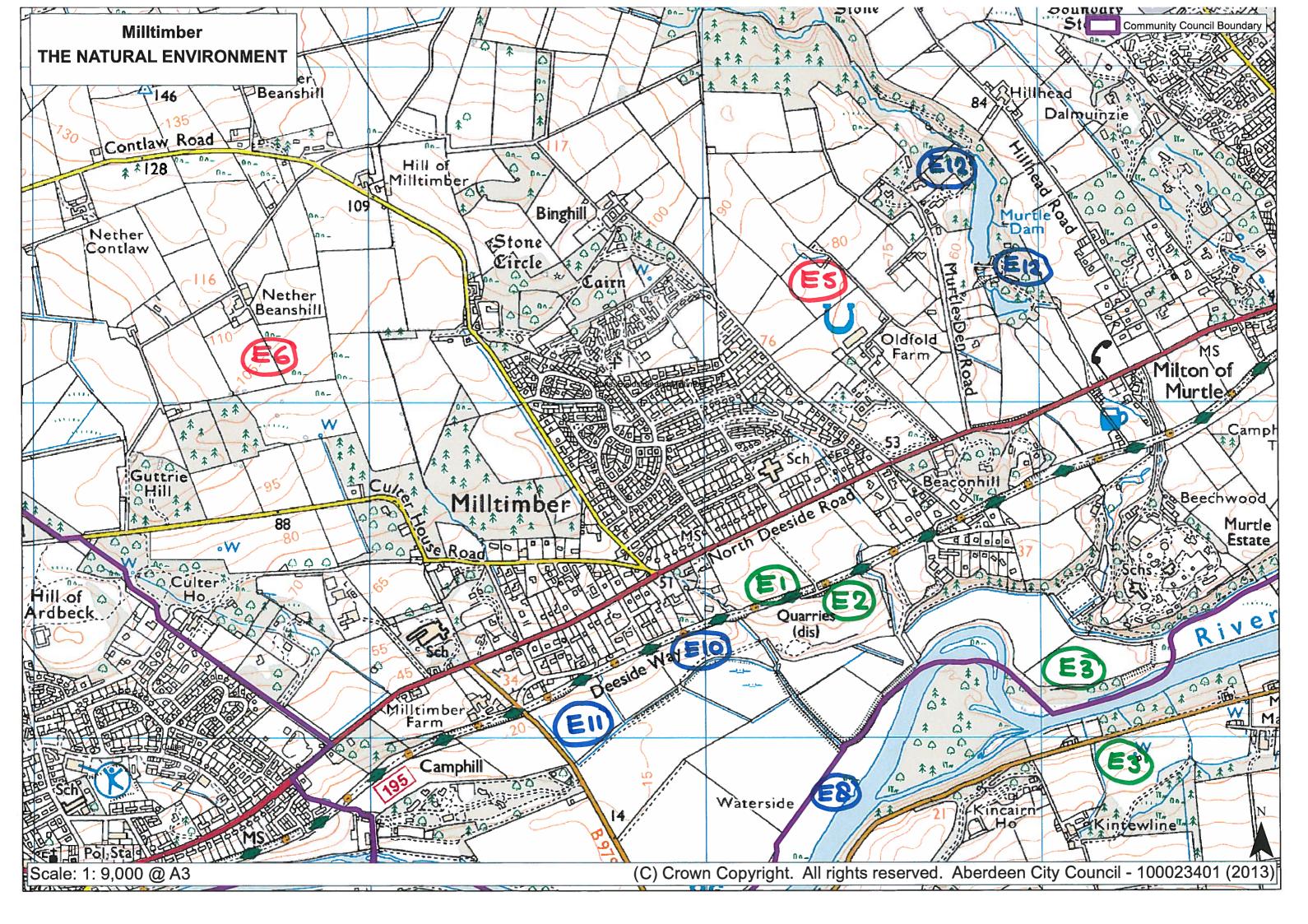
Please use the disposable camera provided to take pictures of **things you like** about your local area and **things you do not like** or would change (when doing this, please try and think of things which could be considered as planning issues). Each camera can take 27 shots - please try to take an equal number of pictures of things you like and things you do not like.

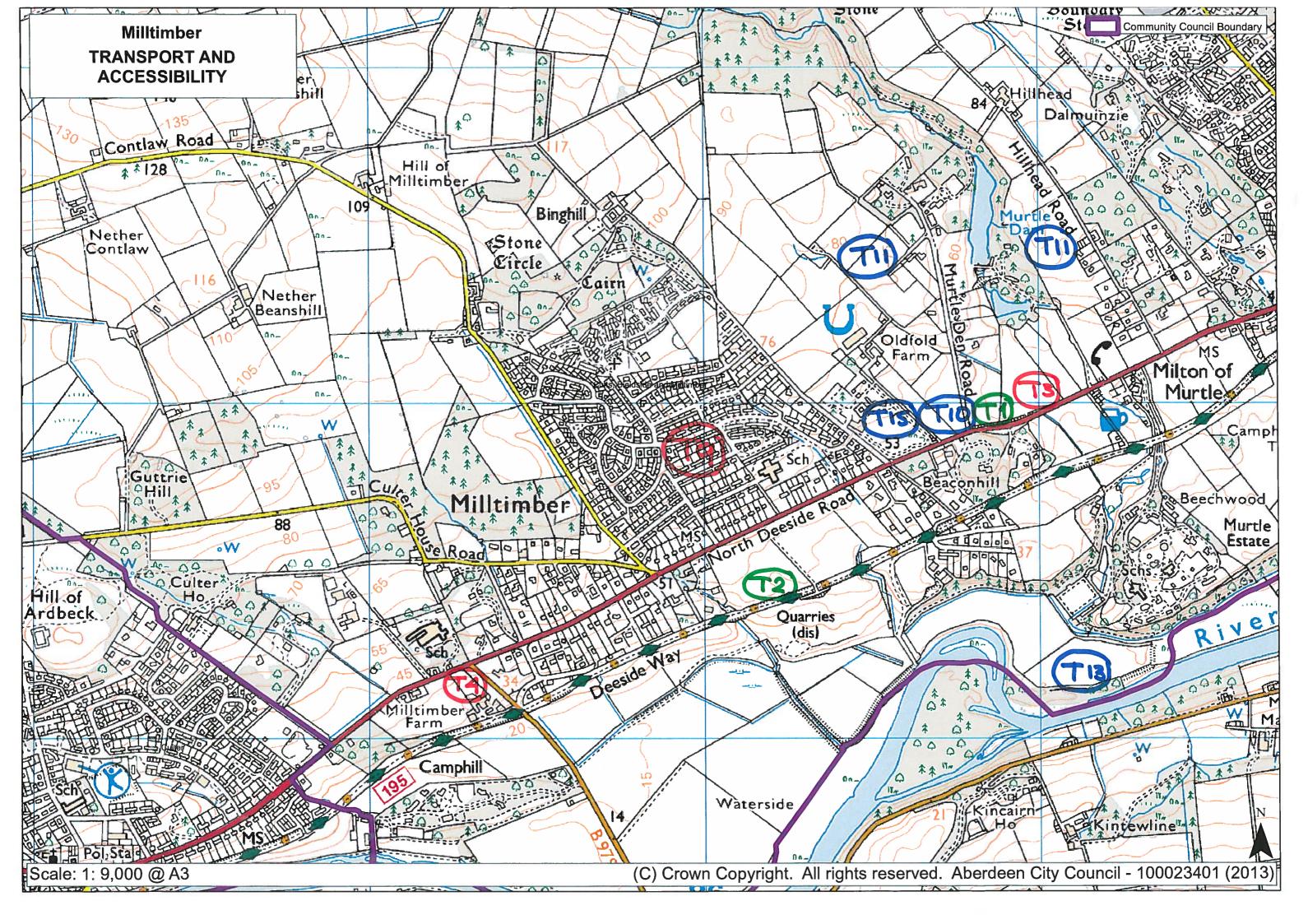
You may wish to relate these photographs to the planning issues you have identified on your maps, and mark a number on the map to show where you took each photograph.

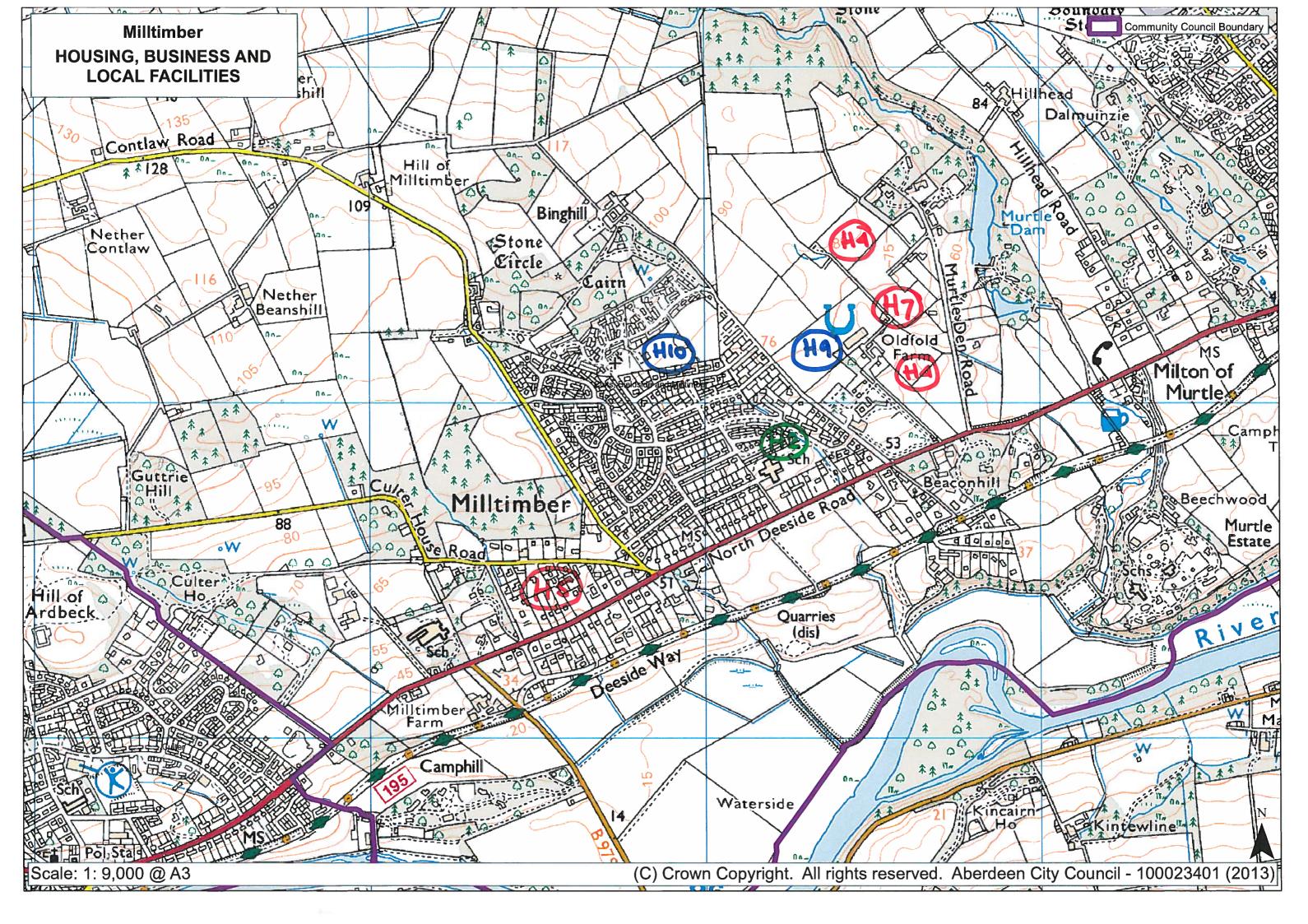
Please return cameras **undeveloped**. Please refer to the enclosed information sheet if you would prefer to use your own digital camera to complete this exercise.

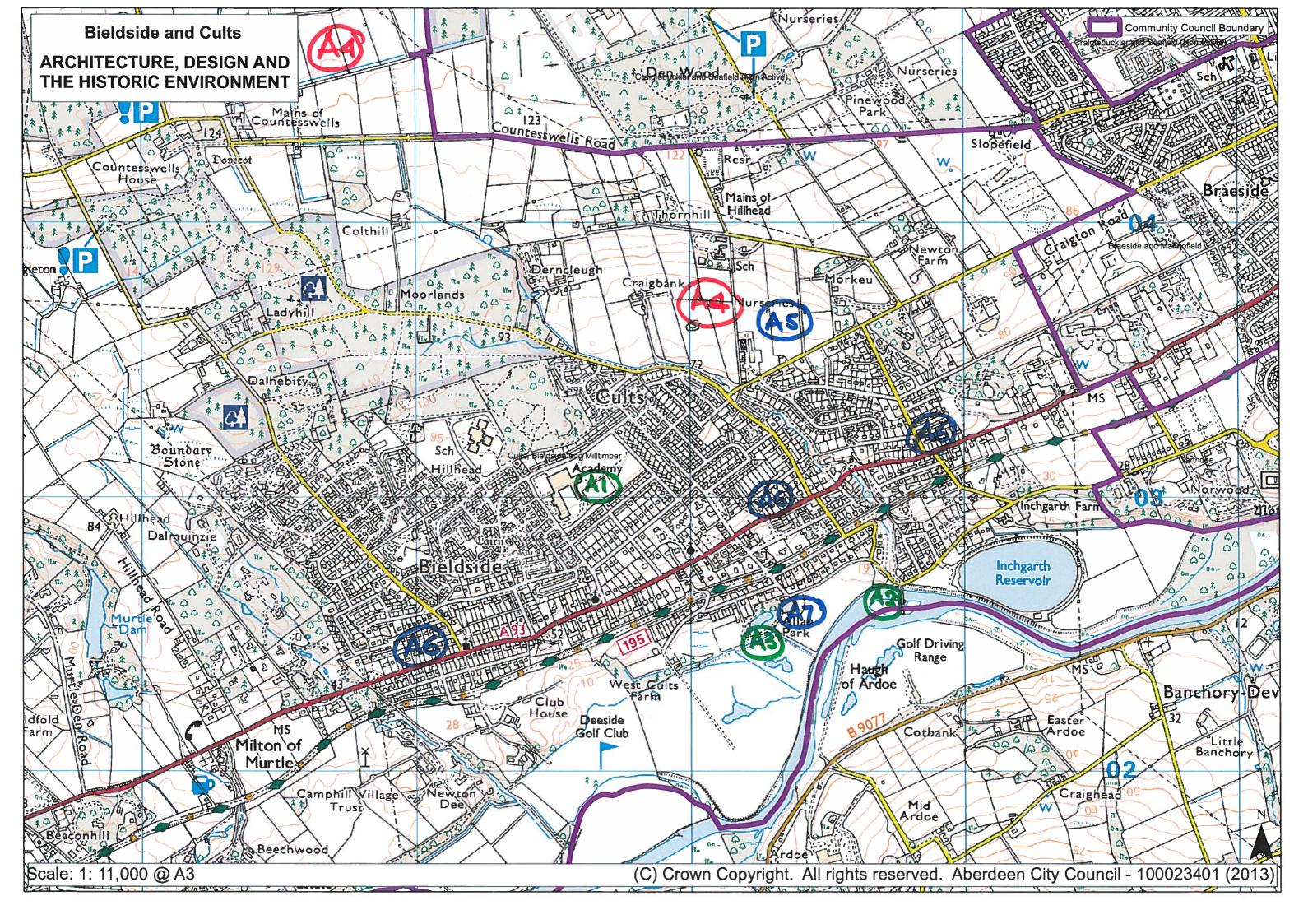
	Things I like about my area		Things I don't like about my area or would change	
	No.	Description	No.	Description
62	1	DELECTRE ROMENTY LINE PATH	3	PARMING QUITS
2	2	TRUES DERSIDE RATH	4	PARMING COUTS
EB	7	RIVER DEE	5	PARLLING CLUTS
2	9	SKALLN' BRIGGIB	6	POTHOLES GOLFROND, BIEL.
7	10	LOTAL RESERVOIR	8	THET N. DEES OR AD /B 9279
7	11	LOCA ASSENCIA	12	BUILDING NEAR FLOOD PLAN
A7	13	ALLOW PARK	16	SPRED BURPS
7	14	ALLAN PARK	17	SPEED BLUPS
7	15	Acian Rark		
	,			

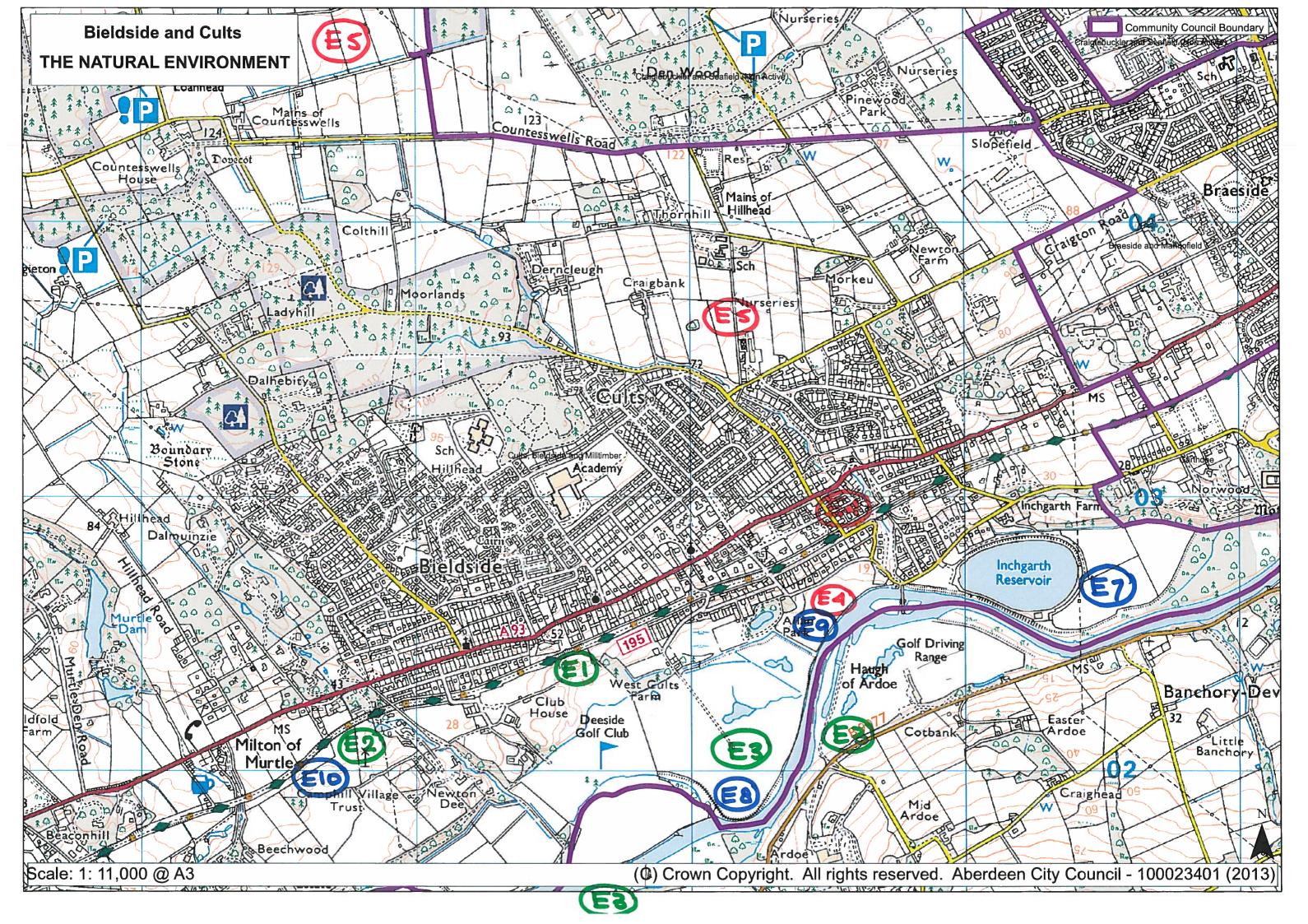


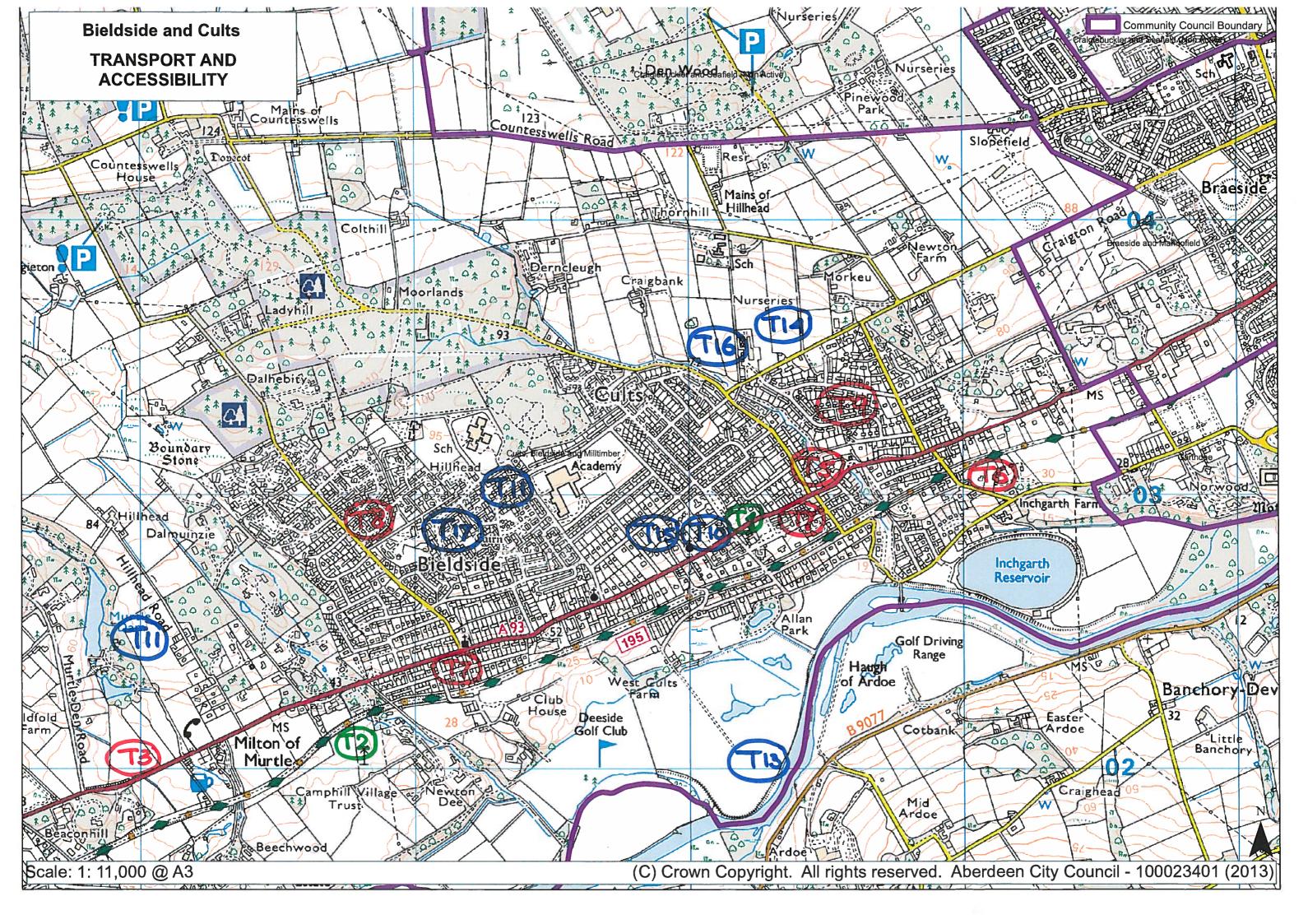


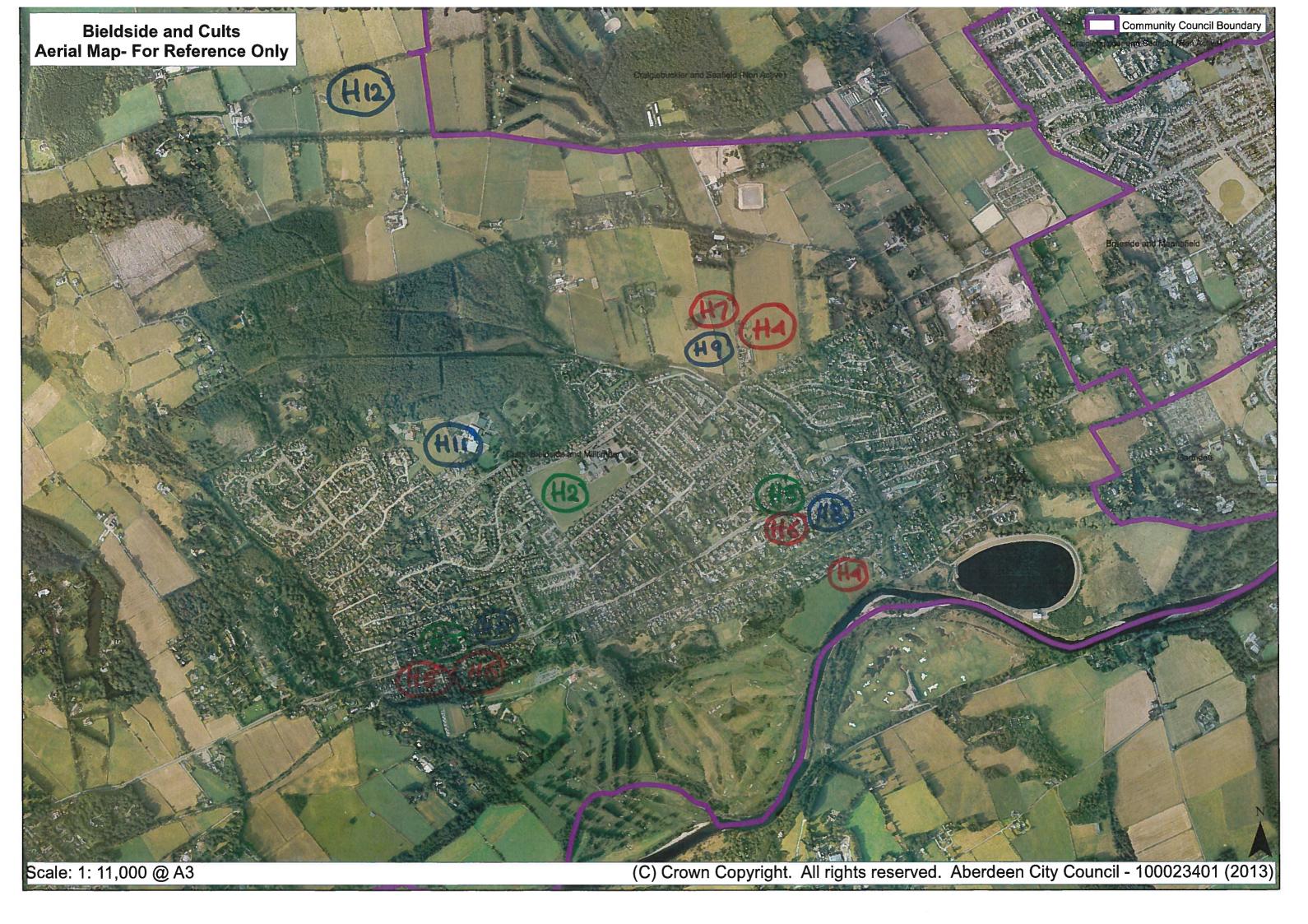












## **Cults Bieldside Milltimber : Likes**



Deeside Line Path



Shakin Briggie



River Dee



Local Reservoir


# **Cults Bieldside Milltimber : Likes**



Local Reservoir 2



Allan Park 2



Allan Park 1



Allan Park 3

# **Cults Bieldside Milltimber : Likes**



Trees on Deeside Line

# **Cults Bieldside Milltimber : Dislikes**



Limited Parking in Cults 1



Limited Parking in Cults 3



Limited Parking in Cults 2




Jct N Deeside Rd and B979

# **Cults Bieldside Milltimber : Dislikes**



Homes on the floodplain



Potholes on Golf Road

# **Cults Bieldside Milltimber : Dislikes**



Speed Bumps.



Speed Bumps 2