

Aberdeen Local Development Plan Review

Main Issues Report Consultation Response

**Question 2 – Housing Allowances beyond 2032** 

Is there a need for us to identify any further Housing Allowances or sites for the period beyond 2032?

Yes, bid reference: B0213 – Shielhill North and South

#### Introduction

Our client, Scotia Homes Ltd, wishes to promote bid reference B0213 – Shielhill North and South as a site that would be suitable for a mixed use residential development in the period beyond 2032 and contests the officers' conclusion that it is undesirable for allocation in the review of the ALDP.

In this regard, account must be taken of the fact that the Proposed Strategic Development Plan (PSDP) makes express provision for a Strategic Reserve of housing land to be identified for the period 2033 to 2040 to ensure the housing land supply is maintained, with evidence from the north east of Scotland over the last 10 years suggesting that there would be considerable benefit in doing that. Longer-term allocations would ensure that Aberdeen is ready and able to respond immediately to rapidly changing economic circumstances and any increase in the demand for housing as a result, with this being particularly important if current proposals in the Planning (Scotland) Bill for giving Local Development Plans a 10-year lifespan are implemented. It should also be noted that, as set out in the PSDP, the total effective housing land supply across the region is currently 37,077, this being only just over half of the total housing land requirement of 64,272 units for the Plan area for the period 2016 to 2040.

Should a longer-term strategic approach be taken to the future development of the City, then our client would propose that bid reference B0213 – Shielhill North and South should be supported and allocated for long-term mixed use residential development in the period beyond 2032 for the reasons given below. That is particularly so if considered in the context of other developer bids for sites in this part of the City (for details on which see below).

#### Site assessment

The officers' assessment of bid reference B0213 gives the site a maximum score of 3 against a number of the assessment criteria, confirming that the site has a good south/south-east facing aspect and is relatively flat, with good drainage and no significant landscape features that would constrain development here. It is also noted that the site is well located in terms of its proximity to facilities (shopping/health/recreation) and employment opportunities, with the Bridge of Don Retail Park, Denmore Industrial Estate and The Core Business Park all within close proximity of the site. There are no physical infrastructure capacity or other constraints identified, no concerns about any potential land use conflicts, and the site is assessed positively in terms of its contribution to the land use mix. The score for all of these supports the proposed allocation of the site for a mixed use residential development.

In terms of proximity to services it should also be noted that development at Dubford to the south includes local retail units and play areas, while the Scotstown Moor Local Nature Reserve, just a short distance away, also provides informal recreation and exercise opportunities – please see the *Local Features and Services* drawing submitted with this response for details. Photographs of the completed retail units at Dubford can also be seen in Figures 12 to 14 of Appendix One.

This notwithstanding, the assessment concludes that the site should remain as green belt on the basis that:

"This forms part of an area which acts as a green space buffer between Bridge of Don and Potterton and has the green belt function of helping to protect the identity of both areas. Its development would lead to urban sprawl. It is relatively remote from existing facilities and accessibility is poor. The local high school could not cater for the demand generated by a development of this size. It is unlikely this scale of development could support the necessary neighbourhood facilities and services to significantly reduce residents' need to travel. The site was considered during the Examination into the 2017 LDP. The reporters concluded that the greenbelt status of the land at Shielhill is appropriate and contributes to the landscape setting of Aberdeen. Such extensive development would intrude into the open countryside and have an unacceptable impact on the landscape setting of the city."

As set out below, our client strongly disagrees with that conclusion, particularly given that the site scores a maximum of 3 for a significant number of the assessment criteria as outlined above, including the criteria relating to proximity to facilities; as such, the assessment's conclusion in this regard is wholly unsupported by the assessment itself.

With regards to the criteria against which the site has not scored the maximum of 3, it still scored well (2) in terms of those set out below, with any concerns that were raised addressed as follows.

- **Exposure** in this regard, the assessment recognises that the southerly slope of the site helps mitigate any concerns that there may be about its elevation.
- Flood risk the assessment identifies that the Mundurno Burn follows the southern edge of the site and is prone to flooding, such that hard development would need to avoid this area. As set out in more detail in the supporting report submitted with our client's initial bid (see page 16), a Flood Risk Assessment undertaken by EnviroCentre in 2012 confirms that the proposed site is located above the areas identified as being susceptible to fluvial or surface water flooding. At the same time, it should be noted that the Burn of Mundurno runs on the opposite side of Shielhill Road from the site (closer to existing development at Dubford than to the development area now proposed) and the SEPA flood risk maps show that any risk of river flooding is to the south of Shielhill Road, whilst there is only a small area of the site at medium risk of surface water flooding. On the basis that there would be no hard development on any areas at risk of flooding, there is no reason for the site to be marked down in this regard.
- Built/cultural elements in not giving the site a maximum score in this regard, the only built/cultural elements that are identified in the assessment are described as (i) a spring, farmstead and waterwheel at Newton of Mudurno to the south, and (ii) a stone circle at Dubford to the east. These are not however within the site itself and would not be affected by any development here. This notwithstanding, it should be noted that the Council's own records make it clear that, while there is a standing stone to the east of the site, it is just "possibly the remains of a possible stone circle...", with nothing to indicate that any particular value should be attributed to this. Likewise, the other features referred to are not designated in any way, with nothing to indicate that they are of any particular historic interest. As such, there is no reason for the site to be marked down in this regard and it should instead be given a score of 3 in relation to this criterion.
- Natural conservation while the assessment indicates that the site is identified as an area of potential bat habitat and the presence of pipistrelle bats has been recorded within 100m of the site, it is important to recognise that the potential existence of bats on a site does not in itself preclude development. Rather it would require a bat survey to be undertaken and, in the event that bats were found to be roosting on the



site, any mitigation put in place before development can take place, with an appropriate licence for such works having been secured from SNH.

Likewise, while part of the site is covered by the Green Space Network designation (as part of the Denmore, Mundurno, Shielhill Farm link green space), this only extends to the southern most part of the site, comprising less than 11% of the total site area. At the same time, the designation listing notes that much of the habitat is comprised of amenity grounds throughout the industrial estate and some housing, and that the designation passes through ALDP allocated site OP3 and is adjacent to allocations OP2 and OP25, demonstrating that development can be accommodated within this part of the Green Space Network without having any adverse impact on it. Indeed, as set out in the supporting report submitted with our client's original bid, the Council's express view during the preparation of the current ALDP was that the site is largely devoid of any woodland, tree cover or natural habitat, such that it should be considered to make a limited contribution to the Green Space Network in this regard. This notwithstanding, the indicative layout plans submitted with the bid show how development on the site would deliver a high percentage of open green space (as described in more detail in the bid form), ensuring that green space links are maintained and improved.

Finally, as noted in the assessment, any Local Nature Conservation Site, Local Nature Reserve and SSSI designations in the area lie off-site, such that these would not be affected by development on the site itself.

- Accessibility It is not clear why the site has been scored only 2 in this regard given that the assessment notes that there is a bus stop within 130m of the site's boundary, providing connections along the B999 to Tarves and Methlick as well as into Aberdeen City Centre. In addition, although not noted in the assessment, the new x40 bus route now goes into the Dubford development to the south, with the nearest bus stop being approximately 50m from the site. This is considerably within the Council's current guidelines (as set out in Supplementary Guidance: Transport Accessibility), in terms of which up to 400m to the nearest bus stop is generally considered to be acceptable. As such, the site should be scored highly in terms of accessibility. A photograph of the completed bus terminus at Dubford is provided at Figure 11 of Appendix One.
- Contamination the assessment notes the presence of a former sand pit at Hillhead of Mundurno, and that part of the site forms part of Shielhill Quarry. As such, in order to confirm that there are no contamination issues, a risk-based site investigation will be required. This is also noted in the supporting report submitted with the bid, which includes a contamination statement by Cameron + Ross, in terms of which it is made



clear that any environmental risks that are identified would be remediated in full such that the site would not be adversely impacted, but rather would be fully regenerated. At the same time, it must be recognised that the potential for contamination will almost always need to be investigated when the redevelopment of a brownfield site is proposed, and this needs to be balanced against the benefits that the re-use of such brownfield sites brings, and the policy support for developing brownfield sites ahead of greenfield ones, in particular in the PSDP and through Scottish Planning Policy (SPP), as set out below. The site should not therefore be scored down in terms of this criteria.

 Service infrastructure capacity – the assessment notes that the site lies within Greenbrae Primary School and Old Machar Academy catchment areas and, while there is ample capacity at Greenbrae Primary School in the long term, there is not considered to be sufficient capacity at Old Machar Academy. Old Machar Academy does though have capacity until 2023. The advantage of allocating this site for long term development however is that, particularly when taken together with other proposals for this part of the City, this would allow for development here to be properly masterplanned, with a sufficient critical mass of housing to address any school capacity issues.

The only criteria against which the site scored the minimum of 1 then are Landscape fit, Relationship to the existing settlement, and Direct footpath/cycle connections to community, each of which are considered in turn below.

Landscape fit – the assessment describes the site as forming part of an area which acts as a green space buffer between the Bridge of Don and Potterton, and has the green belt function of helping to protect the identity of both areas, with the Shielhill Road north of Dubford forming a robust green belt boundary. This however ignores the fact that part of the site is brownfield land, the previously developed nature of which means that it does not contribute to the green space buffer between the Bridge of Don and Potterton. At the same time, as set out in more detail in the supporting report submitted with the original bid, the AWPR now establishes a clearer and more robust boundary between the Bridge of Don and settlements to the north than Shielhill Road does, inviting the green belt boundary to be reviewed accordingly. It should in particular be noted that, when previously granting planning permission for office and light industrial development on the southern part of the site, the Council expressly stated that the site does not contribute to the strategic function of the green belt. In light of the Council's own views in this regard, there is no justification for concluding that the proposed allocation would have a negative impact on the green belt's functions, or in terms of landscape fit.



Relationship to existing settlement – in considering the relationship to the existing settlement, the officers' assessment looks at the "subtle" feature of lower ground which is described as separating development at Denmore and Middleton Park from the higher ground to the north at Mundurno and Perwinnes and the woodland areas at Parkhill, stating that development breaking out over this feature would add to a sense of urban sprawl unconnected to the existing urban area. This however is largely an extension of the concerns about landscape fit set out above, rather than an assessment of the relationship to the existing settlement per se and, as such, constitutes double counting against that criteria.

If the relationship to the existing settlement is assessed properly, due regard must be given to the fact that the site has otherwise been assessed positively in terms of its proximity to facilities and employment opportunities (scoring a 3 against each of these) and hence it is not logical to state that it is not well related to the existing settlement.

In addition, development here would form a natural extension to the residential development to the south, on a site on which there is already existing development beyond the "*subtle*" line of lower ground referred to in the assessment, as well as bid reference B0208 which is now recommended for allocation in the new ALDP. It is accordingly submitted that the Council's assessment of the site in this regard is not justified, and the site should instead be assessed positively with regards to its relationship to the existing settlement.

• Direct footpath/cycle connection to community and recreation facilities and resources – whilst the assessment indicates that there are no pedestrian facilities on either the B999 to the east or Shielhill Road to the south, and no core paths or cycleways in the vicinity of this proposal, the concept masterplan included in the supporting report submitted with our client's initial bid shows how pedestrian and cycle access could be provided through to the development to the south, and further afield through this. In addition, the *Local Features and Services* drawing submitted with this response shows the existing network of footpath connections within our client's Dubford development to the south, and which will be extended upon completion of the final phase of that development, further enhancing pedestrian connectivity in the area. At the same time, the supporting report incorporates a Transport Statement from Cameron + Ross which notes that there are a number of informal countryside paths which will also encourage pedestrian and cycle travel, and accordingly states that the site is well located for pedestrian and cycle travel.

#### Other material considerations

#### Scottish Planning Policy and brownfield land

SPP states that "Previously developed land (also referred to as brownfield land) is a potential source of sites for new development and planning authorities should support and promote proposals to bring vacant or derelict land back into productive use for development or to create more attractive environments."

The PSDP then reiterates that support for the redevelopment of brownfield land, with the target of at least 40% of new development being on such sites.

Given that part of the site comprises brownfield land, and with short terms lets of the concrete mixing plant, yard, lorry park and workshop on the site due to end by the time the emerging ALDP is adopted, priority should now be given to finding a new use for what is a largely degraded site (see photographs included in Appendix One) in accordance with both SPP and the PSDP. A mixed-use development such as that proposed by way of this bid would be a positive improvement on the current use in terms both its compatibility with neighbouring residential development and its environmental impact, with opportunities provided for positive enhancements to that as set out above and in the supporting report submitted with the bid.

#### Other sites

Our client supports the proposed allocation of bid reference B0208 (WTR Site) for the reasons set out in the officers' assessment of the site. In making that allocation, the officers' assessment recognises the merits of redeveloping brownfield sites of this nature, particularly given the close proximity to the largely complete Dubford development, the limited contribution that a previously developed site makes to the green belt objectives, and the potential for pedestrian access into Dubford to be provided. In applying the same analysis to this site, it is considered that the combined allocation of this and bid reference B0208 presents an even better opportunity to improve the residential character of the area through the regeneration of surrounding brownfield land, and the provision of the appropriate balance between residential development and associated civic space and commercial facilities.

Our client is also supportive of bids for further development to the south of the WTR Site (B0209) and to the east of our client's own site (B0210) on the basis that, taken together, these present a sustainable direction for the future growth of Aberdeen. At the same time, as also noted above, this would provide the necessary critical mass of housing to address any



educational capacity issues, as well as providing all necessary services and facilities to create an integrated and balanced community; here, residents would benefit from the provision of much needed homes, jobs and services in one location and, accordingly, a high quality of life.

#### **Commercial centre**

Our client's initial bid describes the vision for Shielhill as including a civic square on the southern part of the site, with commercial premises in this to serve not only the proposed new housing on the site but also the existing development at Dubford to the south (with a new pedestrian link provided to facilitate easy access between the two). There is, however, a need for a critical mass of housing to support the commercial viability of that centre and hence the development of this site is required in addition to the housing at Dubford. This is confirmed in the letter from the Co-op which is submitted with this response, from which it is clear that the Co-op would consider the Dubford area to be "a great location for a new Co op store" if there were a viable catchment area of potential customers. However, as also set out in the letter, the Co-op are regretfully unable to invest in a store in the current Dubford development as there is not considered to be a viable catchment area at present. The residential development proposed in terms of our client's bid would directly help to address this, particularly when viewed together with other committed development at Chingmere and future development on the Walker Technical Site as proposed in bid reference B0208, which is assessed as desirable in the MIR as outlined above. Combined, it is considered that development across these three sites could provide the necessary catalyst for Co-op and others to take up commercial space in the proposed commercial centre, to the benefit of the whole area.

#### Deliverability

The Council's initial call for sites stressed the importance of bid sites being capable of being implemented within the Plan timeframe, with regards to which our client can demonstrate a positive track record of delivering high quality development, including on the Dubford site immediately to the south. Here, 164 units have been delivered by our client over the past four years, which compares favourably with other sites in the City.

#### Conclusion

For the reasons set out above, as well as those given in our client's initial response to the call for sites, it is submitted that the officers' reasons for concluding that the site is undesirable are not justified and that the site should be allocated for a mixed use residential development as set out in the original bid documentation, for the period beyond 2032.



#### Appendix One



Figure 1 - Site entrance



Figure 2 – Site at present



Figure 3 - Site at present



Figure 4 - Site at present





Figure 5 - Site at present



Figure 6 - Site at present





Figure 7 - Site at present



Figure 8 - Site at present

L 1



Figure 9 – Site at present



Figure 10 - development underway to south





Figure 11 - completed bus terminus at Dubford



Figure 12 – Completed retail units at Dubford





Figure 12 - Completed retail units at Dubford



Figure 13 - Completed retail units at Dubford







01/04/2019

Martin Forbes Land & Planning Manager Scotia Homes



#### **Dear Martin**

#### PROPOSED CO OP STORE, DUBFORD, BRIDGE OF DON

The Co-op are currently undertaking a major investment programme in our stores .We are building new convenience stores throughout Scotland as well as refurbishing and refitting existing stores. As part of a review of our trading estate, Scotia Homes mixed use residential development at Dubford was identified as an area where we would like to invest in a brand new, modern, fit for purpose store.

The Co-op is an ethically lead member owned Society that is ingrained into communities throughout Scotland. We support the communities we serve and have just introduced our new membership scheme which is unique amongst Scottish retailers.

The scheme returns 5% of spend on own band products back to members to spend in store. The new membership offer, also gives members an additional 1% off own brand transactions to spend on local community projects.

Since 2013 we have donated £249 million to community projects nationwide.

We consider that building a new store would bring about a number of benefits and that our store would anchor the new local centre, The benefits would include;

- Better choice of food shopping locally reducing the need for customers to travel to carry out top up food shopping. This is particularly beneficial to the elderly and those without access to cars.
- A new store will create additional employment opportunities. A store of the size proposed would employ between 12 full and 14 part time staff.
- Jobs will be created during the construction process.
- The typical investment in a new store of this size is between £500,000 and £1,000,000



Registered Office: Co-operative Group Limited, 1 Angel Square, Manchester, M60 0AG. Reg No 525R. Registered in England and Wales

Unfortunately, despite our willingness to invest in the site at this moment in time the "Busgate" restrictions renders a new Co op store unviable. As you will be aware any new store requires a viable catchment area of potential customers. While the current catchment would appear of offer a projection of 3900 customers, 2200 of these customers will live south of the "Busgate". This will mean the opportunity for these households to access and shop within our new store is severely restricted. This effectively renders any store unviable with the "Busgate" restrictions in place.

It is also worth noting that should the "Busgate" restrictions only be in place during peak morning and evening traffic conditions this would still render a new store unviable. In similar locations 33% of trade takes during these times with a further 17% of trade taking place close to these hours.

Therefore we must regretfully conclude that we are unable to invest at Dubford owing to the "Busgate" restriction. If this restriction were to be removed we consider this to be a great location for a new Co op store which will benefit the entire community and anchor the proposed local centre.

Yours Sincerely

Ian Mason

Acquisitions Manager



Registered Office: Co-operative Group Limited, 1 Angel Square, Manchester, M60 0AG, Reg No 525R. Registered in England and Wales

5.	Site Details	
5.1	What name would you like the site to be known by? (Please note if the site is currently included within the ALDP2017 please use the OP site number)	Shielhill North and South
5.2	Site Address	Shielhill, Bridge of Don
5.3	Postcode	
5.4	Have you any information for the site on the internet? If so please provide the web address:	No Details: n/a
5.5	Is the site currently being marketed?	No Details: n/a
5.6	Site Location Map (Please include an OS Map with the Boundary of the site clearly marked)	Details: OS location map provided along with this form
5.7	Please provide the National Grid reference of the site.	NJ940131
5.8	What is the current use of the site?	Agricultural, with industrial/haulage yard, concrete batching plant and former sand/gravel quarry in southern part of the site.
5.9	Has there been any previous development on the site? If yes please provide details	Yes Details: Industrial/haulage yard, concrete batching plant, outdoor storage associated with the offshore oil industry and formerly, brickworks and sand/gravel quarry.

6.1	Please indicate the relationship to	Sole owner	
	Organisation they are working on	Part owner	
		Option to purchase	
	benan of, has with the site.	No legal interest	
6.2	Is the site under option to a developer?	No Details: The site is already owned by Scotia Homes Ltd.	
6.3	Is the proposed site included in the ALDP2017?	No Details: n/a	
6.4	Is the proposed site included in the Aberdeen City Centre Masterplan?	No Details: n/a	
6.5	Has the site been subject of previous discussions with the Council or any agent there of?	No Details: n/a	
6.6	Has the site been subject of previous Planning Applications? (Please provide a planning reference)	Yes Details: Planning application reference 121292 for offices, workshop, open storage yard and erection of boundary fence was approved 24 September 2013. Planning application for change of use from mineral extraction to open storage was approved in September 2007.	
6.7	Has the site been subject of a previous Bid to a previous LDP? (Please provide the bid reference number)	Yes Details: Development Option B0205.	
6.8	Are there any legal restrictions on the title deeds such as rights of way, way leaves etc.	No Details: Houses to the east of the site are to retain a right of access, but this does not restrict development of the site itself.	

6.9	Are there any other legal factors that might prevent or restrict	No	
	development? (e.g. ransom strips / issues with accessing the site etc.)	Details: n/a	

7.	Your Proposal		
7.1	(Please provide as much detail a		-
7.1	Proposed Use	Housing	
		Employment	
		Mixed Use	X
		Retail	-
7.2	Do you have a specific occupier	Other (Please Specify) – primary school Yes	
	in mind for the site?	Details: Residential development to be take by Scotia Homes Ltd. Developers and occ other elements to be established following	upiers of
7.3	Site Area (hectares)	52.57ha	
	Housing		
7.4	Approx. no of units.	660	
7.5	Proposed Mix and Number (Number of Flats / Terraced / Semi-detached / detached etc.)	Flats – 66 Terraced – 99 Semi-detached – 165 Detached - 330	
7.6	Affordable Housing Percentage	25%	
7.7	Affordable Housing Partner	No	_
7.7	Affordable Housing Partner (Details of any partner organisation, Registered Social Landlord etc.)	No Details: Scotia Homes will engage with an housing partner following allocation of site.	
7.7	(Details of any partner organisation, Registered Social	Details: Scotia Homes will engage with an	
	(Details of any partner organisation, Registered Social Landlord etc.) Tenure (Details of tenure type, Private Rental Sector / private sale /	Details: Scotia Homes will engage with an housing partner following allocation of site. Private sale 75%	
	(Details of any partner organisation, Registered Social Landlord etc.) Tenure (Details of tenure type, Private Rental Sector / private sale / Housing for the elderly etc.)	Details: Scotia Homes will engage with an housing partner following allocation of site. Private sale 75%	
7.8	(Details of any partner organisation, Registered Social Landlord etc.) Tenure (Details of tenure type, Private Rental Sector / private sale / Housing for the elderly etc.) Employment	Details: Scotia Homes will engage with an housing partner following allocation of site. Private sale 75% Housing for social rent 25%	

7.12	Other Please specify	m <sup>2</sup>	
7.13	Housing	No of units and type	
		No of units and type	
7.14		No of units and type	
7.13 7.14 7.15	Employment	No of units and type	

	Other (Please Specify examples leisure and recreation, ins	could include retailing, tourism, renewable energy, sports, titutions and education.)
7.17	Details of proposal	Commerical floorspace, including retail – 680m <sup>2</sup> Community facility floorspace – 138m <sup>2</sup> Primary school – details to be agreed with the Council's education service
7.18	Approx. floor area	See above.

8.	Engagement and Delivery		
8.1	given the opportunity to influence/partake in the development proposal?	If there has been any community engagement please provide details of the way in which it was carried out and how it has influenced your proposals. If no consultation has yet taken place please detail how yo will do so in the future.	
		No Details: Scotia Homes Ltd has a good track record of community engagement and welcomes any feedback the community may have through the Local Development Plan process. Subject to the site being allocated, full consultation will be carried out with the community when preparing detailed plans for the development of the site, including using the Place Standard.	
8.2	Will the proposed development be phased?	Yes Details: It is envisaged that land to the south, in respect of which a separate bid has been made, could provide for a first phase of the same development, with one masterplan prepared for the two sites. Subsequent phases of around 200 units would then be completed.	
8.3	Expected development start post adoption of the plan in 2022	Phase 1: years 0-3 Phase 2: years 4-6 Phase 3: years 7-9	
8.4	Expected development completion	Phase 1: years 0-3 Phase 2: years 4-6 Phase 3: years 7-9	
8.5	Is finance in place and if so what form? (Secured Loan, Grant Funding etc.)	Yes Details: Scotia Homes has a rolling bank facility to fund the development.	

8.6	Are there any other issues with the delivery of the site that we	No	
	should be made aware of? (These should include any issues which may prevent or impact on the deliverability of the site.)	Details: n/a	

9.	Sustainable Development and De	esign			
9.1	Have you applied principles of sustainable siting and design to your site? The City Council has produced a Sustainability Checklist which provides guidance on the principles of sustainable siting and design and other issues which can be found on www.aberdeencity.gov.uk. Please provide the following information:				
	Orientation				
9.2	Exposure:-	Little shelter from northerly winds			
	(does the site currently have)	Some shelter from northerly winds	-		
		Good shelter from northerly winds	x		
9.3	Aspect:-	North facing			
	(is the site mainly)	East or west facing			
		South, south west or south east facing	X		
9.4	Slope:-	Yes	x		
	(do any parts of the site have a	If yes approx. what area (hectares or %)			
	gradient greater than 1 in 12?)	No	12%		
	Flooding & Drainage				
9.5	Flooding (is any part of the site at risk of flooding or has it previous flooded, if so provide detail You	Yes (If yes please use the SEPA flood maps to determine the risk)			
	can view the SEPA flood maps	Little or No Risk			
	http://map.sepa.org.uk/floodmap/ map.htm)	Low to Medium Risk			
	map.num)	Medium to High Risk			
		If yes approx. what area (hectares or %)			
		No	x		
9.6	Has a flooding strategy been developed for the site?	No			
		Details: n/a			
9.7	Have discussions been had with	No			
	the Council's flooding team?	Details: n/a			
9.8	Have discussion been had with Scottish Water?	No Details: Assessment of the site during pre- the extant ALDP 2017 confirms that there constraints to physical infrastructure capa location. Scottish Water are currently ass submitted Pre-Development Enquiry (PDI determine the network requirements in or	are no acity in this sessing the E) to		

9.9	Is there waste water capacity for the proposed development? http://www.scottishwater.co.uk/b u siness/Connections/Connecting- your-property/Asset-Capacity- Search)?	Yes- Details: Assessment of the site during preparation of the extant ALDP 2017 confirms that there are no constraints to physical infrastructure capacity in this location. Further studies required by Scottish Water to determine the waste water capacity within the Nigg PFI WwTW. Any mitigation works deemed necessary will be delivered by the developer and/or Scottish Water.
9.10	Is there water capacity for the proposed development? http://www.scottishwater.co.uk/b u siness/Connections/Connecting- your-property/Asset-Capacity- Search)?	Yes Details: Assessment of the site during preparation of the extant ALDP 2017 confirms that there are no constraints to physical infrastructure capacity in this location. Further studies required by Scottish Water to determine the water capacity within the Mannofield WTW. Any mitigation works deemed necessary will be delivered by the developer and/or Scottish Water.

	Land Use, Built and Cultural Heri	tage	
9.11	Built and Cultural Heritage (would the development of the	Significant loss or disturbance	
disturb sites o	site lead to the loss or disturbance of archaeological sites or vernacular or listed	Some potential loss or disturbance	
	buildings?)	No loss or disturbance	x
9.12	Natural conservation (would the development of the	Significant loss or disturbance	
	site lead to the loss or disturbance of wildlife habitats or		
	species?)	No loss or disturbance	x
9.13	Landscape features (would the development of the	Significant loss or disturbance	
	site lead to the loss or disturbance of linear and group features of woods, tree belts,	Some potential loss or disturbance	
	hedges and stone walls?)	No loss or disturbance	x
9.14	Landscape fit (would the development be	Significant intrusion	
	intrusive into the surrounding landscape?)	Slight intrusion	x
		No intrusion	
9.15	Relationship to existing settlements	Unrelated (essentially a new settlement)	
	(how well related will the development be to existing	Partially related	
	settlements?)	Well related to existing settlement	×
9.16	Land use mix (will the development contribute	No contribution	
	to a balance of land uses, or provide the impetus for attracting		
	new facilities?)	Significant contribution	x
9.17	Contamination (are there any contamination or	Significant contamination or tipping present	
	waste tipping issues with the site?)	Some potential contamination or tipping present	x
		No contamination or tipping present	

Will the site impact on any water courses?	No	
	Details: The Site Opportunities and Constraints drawing which has been prepared by Barton Wilmore shows that the Burn of Mundurno runs along the southern boundary of the site. The proposed SUDS and drainage measures will ensure that this burn will not be adversely affected by the development. The constraints drawing shows that no other watercourses would be affected by the development.	
Does the development site contain carbon-rich soils or peatland? http://www.snh.gov.uk/planning- and-development/advice-for- planners-and-developers/soils- and-development/cpp/	No Details: n/a	
Is the development site within the airport safety exclusion zone?	No Details: n/a	
Is the development site within the airport 57dB LAeq noise contours?	No Details: n/a	
Land use conflict (would the development conflict with adjoining land uses or have any air quality or noise issues?)	Significant conflict	
	Some potential conflict	
	No conflict	x
If there are significant conflicts, what mitigation measures are proposed?	Details: n/a	
Transport and Accessibility		
Has contact been made with the Council's transport team?	No Details: n/a	
	courses? Does the development site contain carbon-rich soils or peatland? http://www.snh.gov.uk/planning- and-development/advice-for- planners-and-developers/soils- and-development/cpp/ Is the development site within the airport safety exclusion zone? Is the development site within the airport 57dB LAeq noise contours? Land use conflict (would the development conflict with adjoining land uses or have any air quality or noise issues?) If there are significant conflicts, what mitigation measures are proposed? Transport and Accessibility Has contact been made with the	courses?Details: The Site Opportunities and Constraints drawing which has been prepared by Barton Wilmore shows that the Burn of Mundurno runs along the southern boundary of the site. The proposed SUDS and drainage measures will ensure that this burn will not be adversely affected by the development. The constraints drawing shows that no other watercourses would be affected by the development. The constraints drawing shows that no other watercourses would be affected by the development. The constraints drawing shows that no other watercourses would be affected by the development.Does the development site contain carbon-rich soils or peatland? nd-development/advice-for- planners-and-developers/soils- and-development/cpp/No Details: n/aIs the development site within the airport safety exclusion zone?No Details: n/aIs the development site within the airport 57dB LAeq noise contours?No Details: n/aLand use conflict (would the development conflict with adjoining land uses or have any air quality or noise issues?)Significant conflict Some potential conflictIf there are significant conflicts, what mitigation measures are proposed?Details: n/aIf there are significant conflicts, what mitigation measures are proposed?Details: n/aHas contact been made with the Council's transport team?No

9.25	Is access required onto a Trunk road and if so has contact been made with Transport Scotland?	No Details: n/a			
9.26	Accessibility (is the site currently accessible to		Bus Route	Rail Station	Major Road
	bus, rail, or major road network?)	More than 800m		X	
		Between 400-800m		1	10.00
		Within 400m	X		X
9.27	Proximity to services and facilities		400m	400- 800m	>800m
	(How close are any of the	Community facilities		1	X
	following?)	Local shops		Х	1
		Sports facilities		1	X
		Public transport	x	11	1
		Primary schools	x	1	
9.28	Footpath and cycle connections (are there any existing direct footpath and cycle connections	No available connect	ions		
	to community and recreation facilities or employment? Give the Core Path number if core path is present https://www.aberdeencity.gov.uk/ services/environment/core- paths- plan )	Limited range of con The indicative layout with the bid includes pedestrian and cycle which will provide ac network of green spa neighbourhood centr commercial centre w formed at the northe ongoing Scotia deve Dubford (Planning A P160630).	t plan submitt details of connections cess to the aces, the re, as well as which will be rn edge of the lopment at pplication Re	the	x

9.29	Proximity to employment opportunities	None	
	(are there any existing employment opportunities within 1.6km for people using or living in the development you propose?)	Limited	
		Significant	x
	Infrastructure		
9.30	Physical Infrastructure (does the site have connections to the following utilities?)	Electricity Gas	x x
9.31	Does the development have access to high speed broadband?	Yes Details: Please see attached Broadband Availability Checker	
9.32	Does the development include a Heat Network/District Heating Scheme?	1.00-2012 9.369 B	
9.33	How is the development proposing to satisfy the Councils Low and Zero Carbon Policy?	Details: A combination of photovoltaics and air source heat pumps will be used to satisfy the policy requirements.	
9.34	Are there any further physical or service infrastructure issues affecting the site?	No Details: Assessment of the site during preparation o the extant ALDP 2017 confirms that there are no constraints to infrastructure capacity in this location.	
	Public open space		
9.35	Will the site provide the required level of open space as per the current LDP (Please provide details of your calculations)	Yes Details: Circa 10 ha of open space is proposed requirements of the Council's Suppleme Type No. PEF Pop Eq. 1 bed flat 30 1.3 39 2 bed flat 36 1.9 88.4 1 bed house 20 1.3 26 2 bed house 79 1.9 150.1 3 bed house 195 2.6 507 4 bed house 300 2.9 870 Total 660 1660 1660 people require 4.46 ha of open sp	entary Guidance.
	What impact will the	Enhance the Network	x

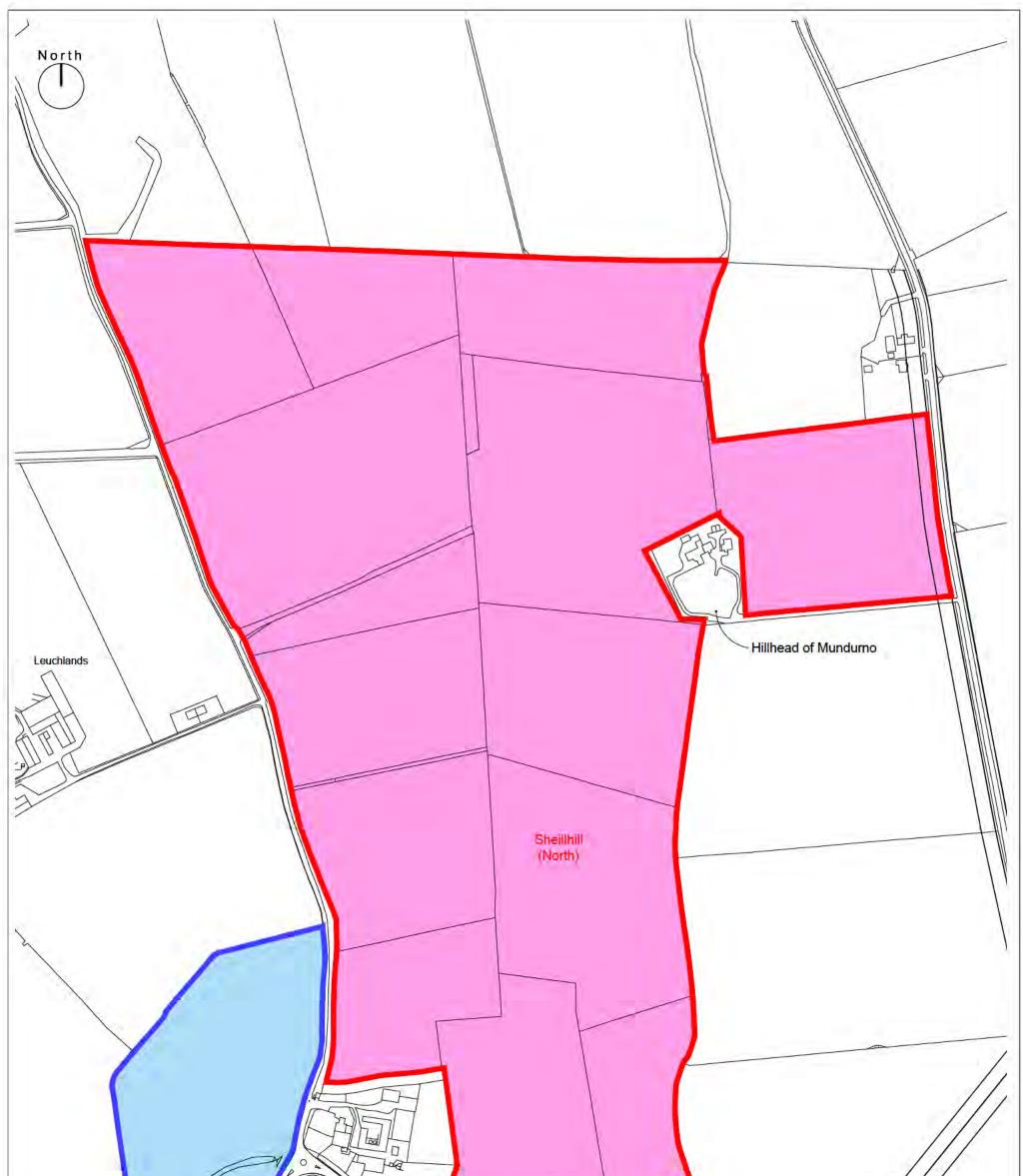
9	development have on the Green	No impact on the Network Negatively impact the Network Please see assessment of proposal in relation to Green Space Network in paper apart.		
	Space Network?			
10.	Education			
10.1	Have discussions been had with the Council's Education Department?	No Details: n/a		
10.2	Is there currently education capacity for the proposed development? https://www.aberdeencity.gov.uk/ services/education-and- childcare/schools-and- education/schools-pupil-roll- forecasts	Yes Details: There is available capacity at Oldmachar Academy and, whilst it is noted that the 2015 School Roll Forecasts project Greenbrae Primary to be over capacity at the time of adoption of the next ALDP, it is proposed to directly address this through the inclusion of land for a new primary school in the allocation. Please see paper apart for further details.		

11.	Community benefits			
	education, leisure and community and open spaces. Include eleme developer contributions from the	new community facilities (such as local shops, health, y facilities), affordable housing, green transport links ents which you anticipate may be required as development. (Please note, specific contributions will bouncil on the basis of the proposal.)		
11.1	Does the development proposal give any benefits to the community? If so what benefits does the development bring, and how would they likely be delivered?	Yes Details: Development of the site will bring significant community benefits with the provision of land for a new primary school, which would benefit both development on this site itself and the wider Bridge of Don area, as well as a community hall and garden, new commercial facilities, improved pedestrian and cycle connections and affordable housing contributions.		

12.	Masterplan Development Framework		
12.1	If you have prepared a framework or masterplan	Yes	
	showing a possible layout for the site, please include it with this form.	Details: A masterplan for development of the site is attached, along with a plan showing how this could also be developed as part of a larger development incorporating land to the south.	

13.	Additional attachments			
	No site is going to be perfect and the checklist above potential negative impacts from any development. W identified, please provide details of their nature and may be undertaken. Listed below are examples of fu included in your submission;	/here negative in extent and of an	mpacts are ly mitigation that	
		Included	Not Applicable	
13.1	Contamination Report	x		
13.2	Flood Risk Assessment	x		
13.3	Drainage Impact Assessment	X		
13.4	Habitat/Biodiversity Assessment		Х	
13.5	Landscape Assessment		х	
13.6	Transport Assessment	X	14	
13.7	Other as applicable (e.g. trees, noise, dust, smell, retail impact assessment etc. please state)	Broadband Availability Checker		

14.	Development Viability		
14.1	information provided above, and	I confirm that I consider the site to x be viable as per the details provided above.	
			adline viability



Shielhill Farm			
SHIELHILL ROAD Revision Date	Mixed Use Development E Shielhill, Aberdeen	awing Existing Site & Boundaries Coloured on OS Base rawn JJB Checkles Approved	Date         May 18         Scales         1:4000@A3           Project Nr:         1331         Drawng Nr:         SLP-North           Revision

#### CREATING GREAT PLACES TO LIVE



LOCATION

BRIDGE OF DON, ABERDEEN



# SCOTIA HOMES

## SHIELHILL (NORTH & SOUTH) BRIDGE OF DON

Created by:

### SCOTIA BARTON WILLMORE

Michael Gilmour Associates





122

## Contents

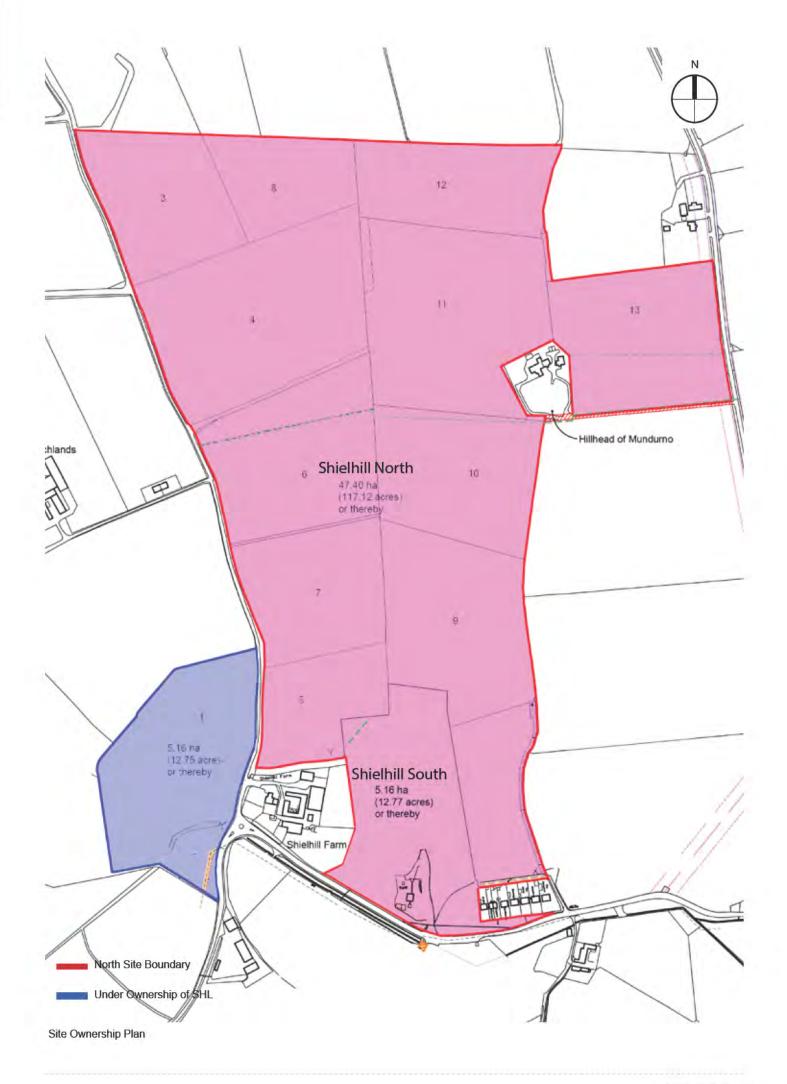
- 1 Introduction
- 2 Vision
- 3 Planning Context
- 4 Site Assessment
- 5 Justification for Allocation
- 6 Technical Deliverability
- 7 Appendix 1: Housing Demand
- 8 Appendix 2: Place Standard

# **1. Introduction**

Our client, Scotia Homes Ltd, submits land in their ownership at Shielhill Farm for allocation in the emerging Aberdeen Local Development Plan (ALDP) for a residential led development incorporating a site for a primary school, together with associated landscaping and public open space. Details of the site and an outline of the proposed development are set out in the Pre-MIR Bid form, while this paper provides further background and information in terms of the wider policy context that supports the allocation of the site.



Aerial Photograph showing Site Context & Completed Dubford Development to the South



# 2. Vision

Our vision for Shielhill Farm is shown opposite and includes a residential development with extensive landscaping and open space provision incorporating a neighbourhood centre and primary school.

Whilst the site is effectively composed of two parts, our client is keen to masterplan the combined area as shown here in order to deliver a high quality and sustainable development.

The masterplan shown opposite has developed out of a clear understanding of the location of the site and its surrounding context.

A number of key features have been developed to create a place which responds to its surroudings and yet delivers its own unique identity;

- A clear primary road structure knitting together the various elements of the masterplan
- Considerable buffer planting to the edges of the development, notably the eastern edge, yet retaining views to the adjoining site to the east with its Scheduled Ancient Monument.
- A series of high quality and well connected green spaces throughout the development, each responding to its specific location and providing opportunities for the development of character areas.
- A considered approach to density of development on the site, with lower density areas towards the edges of the development, creating a softer edge with the surrounding land.

We propose an integrated network of close knit residential streets to form a safe and attractive environment. The streets will have a varying but distinctive character depending on their location within the masterplan;

- Streets and public open spaces are designed to be well overlooked in order to be safe, attractive and well used.
- Building elevations, inter-linking garden walls and hedges are designed as a single composition to increase enclosure and strengthen placemaking.
- Narrow front garden threshold spaces in principal locations with close proximity of front doors to the street will encourage neighbourliness and the passive surveillance of activity within the street.
- Where the built form overlooks landscape or open space a consistent frontage and boundary treatment will be considered.
- A cohesive and coherent simple palette of materials will unify the streetscape and landscape design with the architecture.
- At junctions with principal and secondary streets the surface material should be designed to mark the transition into the shared space.
- Incorporate localised narrowing of the carriageway to reduce vehicle speeds using street trees or street furniture.
- Principles of Designing Places, Designing Streets policy and The National Roads Development Guide will be used along with detailed dialogue with Council's Roads Services.
- Car parking in general will be designed to be discreet with a minimum of front curtilage parking.
- On-street parking, where provided, will be designed as an integral part of the streetscape.



# 3. Planning Context

Currently, the site is largely farmland, although there is existing development in the southern section making that area of site brownfield land (see submission for Shielhill South). The site is not covered by the Scotstown Moor/Perwinnes Moss Local Nature Conservation Area or subject to any other special protections or constraints.

This bid includes an area of land at the southern end (Sheilhill South) which is the subject of a separate response to the call for sites, seeking an allocation for a mixed use residential development incorporating a neighborhood centre. Whilst that submission has been made our client is keen to masterplan the combined area in order to deliver a high quality and sustainable development that benefits both the place and the people who will live there, hence this bid which incorporates that site. Indicative layout plans which accompany each submission show how linkages can be made between the two sites.

It should however be noted that Shielhill South is capable of implementation in its own right and is not reliant on the development of the area of land to which this submission relates.

Our client is also currently taking forward development on land at Dubford further to the south (on the south side of Shielhill Road, on the land identified as OP10 in the extant ALDP (2017)), with this on target to deliver 550 units by 2021. This demonstrates our client's commitment and ability to deliver high quality development in this area, for which there is a clear demand.

Against this background, our client is keen to see this site developed in a way that complements the Dubford development to the south. In this regard, there are a number of points of particular pertinence that should be taken into account as follows:

- In terms of future housing growth, the Main Issues Report (MIR) for the review of the Strategic Development Plan (SDP) points to the need to anticipate high levels of growth and an increase in the housing land supply target, fueled by economic recovery. That being the case, there will be a requirement for additional housing land throughout the SDP area. The MIR also recognises that both greenfield and brownfield allocations will be required in this regard.
- Whilst it is accepted that the MIR also seeks new greenfield allocations to preferably be under 100 units in size (emphasis added), it is submitted that the fact that this site incorporates an element of brownfield land which can be delivered in the short term, and that our client has an excellent track record of delivery, means its allocation would contribute to the achievement of the SDP's objectives in terms of increasing housing growth in a sustainable and well planned way. It is

further submitted that it will be particularly important to ensure that such sites are available should the new ALDP require to have a 10 year time period, as proposed in the current Planning (Scotland) Bill. Further information on the regional and national policy context, and the emphasis it places identifying additional housing land is provided in Appendix 1.

- The changing nature of the area in which the site is located invites a review of the Green Belt boundary to ensure that this is still relevant and effective (see page 12 on the purpose of the Green Belt boundary in this regard). Perhaps most notable in this context is the development of the Aberdeen Western Peripheral Route (AWPR) just a little to the north of the site, which will create a new clear and robust boundary between development at Bridge of Don and settlements to the north, such that having the Green Belt boundary to the south of this would seem to be somewhat arbitrary.
- At the same time, in terms of housing land in this area, it should be noted that the Chingmere site to the south of Shielhill Road, which was expected to provide 99 houses here, does not seem to be deliverable. Planning application reference 131851 for that development has been pending determination since December 2013 and, having been referred to the Planning Development Management Committee in March 2018 with a recommendation for refusal, was then withdrawn from the agenda following issues with the developers being unable to demonstrate that they controlled the land required to provide associated path and road links. Given the ongoing frustrations with the delivery of that site, there is now a need to identify alternative land in this area for development.



Aerial Photograph showing Site Extents

# 4. Site Assessment

During preparation of the extant ALDP, this site was promoted together with the site to the south for a combined residential development of 1,000 homes plus a neighborhood centre and primary school (bid reference 0205). While the Council did not consider that bid desirable at the time, their assessment of it identified a number of points in favour of an allocation being made here at some point in the future.

In particular, the Council's assessment of that bid confirmed that allocation of the site for residential led development would be positive (and scored very highly) in terms of:

- Aspect and slope, as the site is south/south east facing with fairly gentle slopes;
- Flood risk and drainage, there being no identified flood risk or drainage issues;
- Natural conservation, the site being comprised of improved grassland, arable land and horticulture, and largely devoid of any woodland, tree cover or natural habitat;
- Landscape features, there being few landscape features on the site that might be negatively affected by development;
- Land use mix and proximity of employment opportunities, as the site is close to industrial areas (Denmore Industrial Estate and the Core, Murcar are both within 1.6km of the site);
- Land use conflict, as residential development of the site is unlikely to cause any conflict issues; and
- Physical infrastructure capacity, there being no known physical infrastructure constraints which would restrict development of the site.

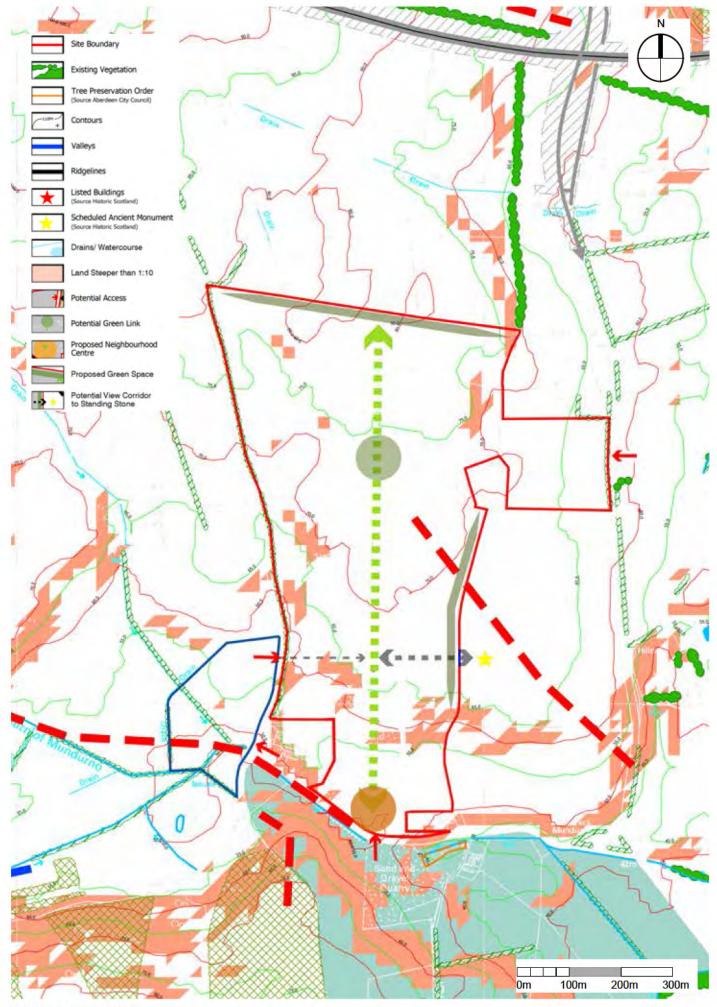
However, the larger combined site was not favoured for inclusion in the ALDP at that time due to concerns about its role as a green space buffer between the Bridge of Don and Potterton, the extent to which development here would contribute to urban sprawl, the distance from the existing settlement and facilities there, and traffic constraints at the Bridge of Don.

In addition, there were lesser concerns about educational capacity, potential areas of contamination, the existence of a Sites and Monuments Record feature in the vicinity of the site (albeit not on the site itself), and exposure (although it was recognised that this is mitigated by the site's southerly slope).

More generally, there was not seen to be a need to allocate a site of the scale proposed at that time in addition to other allocations already made at Dubford and Bridge of Don.

The planning authority's views in this regard were supported by the Reporter during Examination of the ALDP insofar as he considered the site's Green Belt status to be justified at that time and that, while acknowledging that releases of Green Belt land are sometimes required, did not consider there to be scope for additional such land to be allocated at that time. However, although concluding that the combined site should not be allocated in the current ALDP, he did recognise that there were potential merits of development at Shielhill Farm in the longer term.

In respect of those longer-term merits, and looking at each of the points in respect of which the Council raised concerns in turn, it is submitted that changes in both the policy landscape and in terms of built development on the ground mean that this larger site should now be assessed positively for allocation in the emerging ALDP as set out below.



Constraints and Opportunities Plan

Green Belt status, including role as green space buffer between the Bridge of Don and Potterton and extent to which development of the site would contribute to urban sprawl -Scottish Planning Policy 2014 (SPP) sets out a number of reasons why a green belt may be designated, these being to:

- direct development to the most appropriate locations and support regeneration;
- protect and enhance the character, landscape setting and identity of the settlement; and
- protect and provide access to open space.

These policy principles are reflected in the extant ALDP, which states that:

"The aim of the Green Belt is to maintain the distinct identity of Aberdeen and the communities within and around the city, by defining their physical boundaries clearly. Safeguarding the Green Belt helps to avoid coalescence of settlements and sprawling development on the edge of the city, maintaining Aberdeen's landscape setting and providing access to open space."

In this instance, it is submitted that the continued designation of this site as Green Belt does little or nothing to help achieve these objectives: the site provides no public access to open space; retaining this as Green Belt makes little contribution to the landscape setting; and the development of the AWPR to the north provides a far more obvious, less arbitrary and more robust line of separation between development at Bridge of Don and settlements to the north than the current Green Belt boundary does. On the site's contribution to the landscape setting in particular, this assessment was endorsed by the Council during preparation of the current ALDP, when they confirmed their view that the site had few landscape features that might be negatively affected by development. Conversely removing the site from the Green Belt and allocating it for high quality development with appropriate landscaping, the retention of green corridors and public access through the site, as shown on the indicative plans submitted with this bid will contribute a lot more towards Aberdeen's landscape setting than the current designation does.

- Green Space Network as identified above, the green space network extends only into the southern most corners of the site, comprising less than 11% of the total site area. The parts of the green space network which extend onto the site are described as 'linkage' green space, which is intended to provide links between green space habitats. As identified above however, the Council's express view during the preparation of the current ALDP was that the site is largely devoid of any woodland, tree cover or natural habitat, such that it should be considered to make a limited contribution to the site's green space value in this regard. This notwithstanding, the indicative layout plans submitted with the bid show how development on the site would deliver a high percentage of open green space (as described in more detail above and in the bid form), ensuring that green space links are maintained and improved.
- Relationship to the existing settlement and proximity to facilities - when assessing the site's relationship to the existing settlement and proximity to facilities during the last ALDP review, the Council did not seem to take development at Dubford into account. They did however take this into account when assessing bids for other sites in the area. For example, in assessing the nearby site at Shielhill (Bid reference B0206), the Council expressly commented that concerns about proximity to the existing settlement and facilities would be addressed through completion of the Dubford development, with the local shopping, health and recreation facilities that this will provide.

Given that the Dubford site is currently in the process of being developed out, and the proximity of this site to that development, there should be no question about the extent to which development on this site would also be well connected to existing settlements and facilities.



View from the Southern Boundary



Existing Concrete Plant / Quarry Entrance



Shielhill Road



View from the North West Boundary



Scotia Homes existing Dubford Development



View of B999 looking south

Similarly, in terms of public transport, the new x40 bus route now goes into the Dubford development, with the nearest bus stop being approximately 50m from the site.

- Traffic constraints at the Bridge of Don while this was said to be an issue at the time of the preparation of the current ALDP, it was also accepted that this would be addressed when the AWPR opens. Consequently, there is no reason to think this will be an issue that would prevent the allocation of the site in the emerging ALDP.
- Educational capacity while this may have been a concern previously, the 2015 school roll forecasts indicate that there will be capacity at Oldmachar Academy until at least 2023 and, while it is recognised that Greenbrae Primary is forecast to exceed capacity in this timeframe, this would be directly addressed by the early delivery of a primary school as part of the proposed allocation of this site, benefiting not just development on this site itself, but also the wider Bridge of Don area.
- Potential areas of contamination The subject site has largely been undeveloped and in agricultural use since sometime before the 1870's until the present time. Similarly, the surrounding area has also been used predominantly for agricultural use, interspersed with small dwellings and areas of woodland, over the same time period.
- A Sand and Gravel Quarry is however historically present to the south of the Subject Site from the 1950's through to present day. Extraction of materials from the quarry have since ceased however its remains in operation as an aggregate mixing facility and also operates as a base for a haulage company. From visual inspection the area does not suggest that it has been infilled.
- In view of the foregoing it will be necessary to undertake a detailed quantitative assessment of potential risks to the water environment and potential ground gas risk.
- Should any environmental risks be highlighted as part of the detailed quantitative assessment these shall be remediated in full such that the site would not be adversely impacted but rather fully regenerated following the former brownfield quarrying activities

- Sites and Monuments Record feature in the vicinity of the site - although the assessment of the site during the preparation of the ALDP 2017 identifies elements of the historic environment in the vicinity of the site, it should be noted that there are none within the site itself. The nearest feature is more than 50m outside the site boundary and, as shown on the indicative layout plan, will be screened by landscaping from any development on this site.
- **Exposure** again, although this was noted in the assessment of the site during the preparation of the ALDP 2017, it was recognised that it is mitigated by the site's southerly slope and, as such, is not considered to be a significant issue. With reference to the masterplan on page 7, there is a significant amount of buffer planting proposed along the eastern and northern edges of the site to further mitigate against any perceived issues with exposure.

In addition to the points above, the following sets out further justification for the allocation of the site in the emerging ALDP.

• Energetica corridor - account needs to be taken of the site's location within the Energetica corridor, which:

"...provides opportunities to invest in business facilities, leisure and housing with unique place-making planning guidance that will deliver energy efficient, high quality housing and communities among the best in the world. It is an integral part of Aberdeen City and Shire's work to strengthen its position as a global energy hub, building on the region's rich oil and gas heritage with opportunities for carbon capture and storage, hydrogen, onshore and offshore renewable energy."



At the same time, there is a focus on developing land within the corridor for complementary uses, including residential, to create a more balanced 'lifestyle' proposition.

For that part of the corridor which is located in Aberdeen City, specific criteria which any such developments are expected to demonstrate are set out in the Council's Supplementary Guidance: Energetica (SG), in terms of which there is a strong emphasis on sustainability - economic, social and environmental. In this regard, the allocation of this site along with the land at Shielhill Farm South allows for the development of an integrated and balanced community providing homes, jobs and services in the same location. In addition, the proposed reservation of part of the site to deliver a primary school should be given significant weight as it contributes not just to the sustainability of development on this site, but of the wider area as a whole.


As such, it is submitted that this site should be allocated for residential development incorporating a primary school, together with associated landscaping and public open space for the reasons outlined above. At the same time, it is further submitted that:

- Allocating the site as proposed in terms of this bid would enable a well-planned development in accordance with the six essential qualities of successful placemaking, in particular to the extent that it would be:
  - Distinctive in terms of, for example, responding to the site's context, being well-planned, and complementing the existing Dubford development;
  - Welcoming by employing well-considered use of materials, and creating both an attractive entrance from Shielhill Road and active street frontages within the development itself;
  - Safe and pleasant being designed with pedestrian movement as a priority, with natural surveillance and high quality public spaces, as well as not being at risk of flooding or increasing flood risk elsewhere;
  - Easy to get to/move around being well connected by sustainable modes of transport;
  - Adaptable with a mix of building tenures, densities and typologies;
  - Resource efficient through the use of low or zero carbon generating technologies; efficient use of infrastructure and provision of a mix of uses reducing the need to travel.

The indicative layout plans also show that the site is sufficiently large to provide high quality open space in accordance with the Council's requirements, as well as being well located to access more natural open space to the west. At the same time, the provision of sensitive landscaping, as shown on the indicative layout plans, would positively increase the ecological value of the site, such that this would make a significantly greater contribution to the natural environment in the area than it does at present.

The plans show that 25% of the units on the site can be affordable and this has been taken into account in the viability assessment.

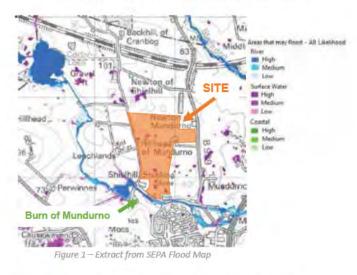
Finally, the site is deliverable within the timescale of the LDP as part of a phased development together with Sheilhill Farm South.



Scotia's nearby development at Dubford

# 6. Technical Deliverability

 Flooding – A 'high level' scoping study was undertaken in accordance with Scottish Planning Policy, June 2014 (SPP) which identified fluvial flows from the Burn of Mundurno and Pluvial (surface water) flooding due to intense rainfall related overland flows as the main sources of flooding which could potentially impact the new site An extract from SEPA's indicative flood map is contained below for information.



In terms of fluvial flooding, The Burn of Mundurno drains a catchment area approximately 8.9km<sup>2</sup> and flows in a northwest to southeast direction along the southern boundary of the site before crossing below the B999. An extract from the Flood Risk Assessment dated January 2012 undertaken by EnviroCentre confirms the proposed site is located above the areas identified as being susceptible to fluvial or surface water flooding.



Figure 2 - Extract from January 2012 Flood Risk Assessment

Regarding Pluvial (surface water) flooding as a result of intense rainfall related overland flows which could potential pond in localized depressions, this has been assessed resulting in a generous landscape buffer strips and areas of open space which together with the site topography and an enhanced drainage network, as part of any new development, will suitably mitigate the risk to overland flooding Surface Water Drainage Assessment - This scoping study
has been undertaken for the proposed development at Shielhill
to develop the surface water drainage network and appropriate
SuDS locations. Five drainage networks have been identified
and are outlines below.

The findings of the desktop study above have been used to inform design development, to identify the most appropriate location and estimated capacity of the required SuDS measures for each individual catchment thus ensuring a integrated drainage network at an early design stage.



 Hydraulic Catchment Assessment - This scoping study has been undertaken for the proposed development at Shielhill to assess the dominant geomorphological terrain and to help with the development of surface water drainage catchments and appropriate SuDS locations.

This study is 'high level' and consists of a desk study and a oneday site visit to gain a broad understanding of the surrounding watercourses, natural terrain and existing drainage network. The study area covers 52.5 hectares with a mean altitude between 50.0m and 80.0m above sea level. Three catchments with contributing catchment areas between 7.8km2 and 0.6km2 have been identified using the FEH webservice mapping database.

The findings of the desktop study discussed above have been used to inform design development, to assess potential impacts in terms of sensitivity and magnitude and contribute to the identification of SuDS measures for the project thus ensuring a holistic (and sustainable) approach early in the project design stage







South Catchment Area - 7.86km

- Water & Drainage Assessment Scottish Water are presently assessing the development site and it is likely further studies will require to be carried out to determine if the existing sewer / water network can adequately service the demands of the development. These studies will identify any mitigation or enhancement works necessary. It should be noted such improvement works will be delivered between the Developer and Scottish Water.
- Fresh Water Supply It is anticipated due to the proximity of the existing water infrastructure a connection will be made to the existing public water main recently installed in Shielhill Drive to the south of the development site.
- Drainage FOUL Due to the existing topography, foul water sewers from the site will drain either by gravity or pumped flow and discharge into the existing public sewer located in Shielhill Drive to the south of the development site.
- Drainage SURFACE There is often limited space for surface water drainage due to commercial pressures and planning principles adopted such as 'design streets. It is therefore critical to develop an overall drainage solution at the outset which fully integrates with the amenity space and surrounding landscape. Refer to separate Surface Water Drainage Assessment.

It is considered the site characteristic and development layout encourage the use of Sustainable Drainage System (SUDS) measures and these will be used to contain run-off volumes generated by critical rainfall events. Surface water will be attenuated and discharge at a controlled rate, not exceeding the greenfield runoff rate. This will mimic the natural drainage of the catchment and mitigate many of the adverse effects of surface water run-off from urban development.

By dealing with runoff at source, the volume of water and the potential amount of contamination is less, which requires smaller SuDS components downstream. Often source control components are within the curtilage of properties and maintained by the property owner and can include rain gardens, sometimes referred to as 'bioretention cells'. Generally, a shallow depression in free-draining soil rain gardens are planted with water tolerant plants. They include an over-flow to allow excess rainfall to be safely routed away from houses. This would either be directed towards a separate garden soakaway, watercourse or surface water drainage system.

Gravel filter trenches and swales are appropriate source control components for dealing with runoff from hard standing areas, including adoptable roadways. Where infiltration to ground cannot be integrated, site control will likely be established using strategically located detention basins providing a further level of treatment and overall attenuation/containment prior to discharging into the Burn of Mundurno at a controlled rate, not exceeding the greenfield run-off rate

# 7. Conclusion

For the reasons given in this paper apart, it is submitted that the allocation of this site for a residential led mixed use development incorporating a neighbourhood centre and a site for a primary school, together with associated landscaping and public open space would:

- be consistent with Council, regional and Scottish Government policy to deliver more housing, including affordable housing;
- make provision for sufficient housing land should the new ALDP require to have a 10 year life span;
- not undermine the purpose of the Green Belt or the Green Space Network;
- not impact on the road network and be accessible by a range of modes of transport;
- not impact on any natural or built heritage designations;
- be well related to existing development and services;
- be consistent with the aspirations for the Energetica corridor;
- meet Council requirements in terms of infrastructure and open space provision; and ultimately
- allow for the development of a well-designed, high quality, sustainable community consistent with the recent development of Dubford within the lifetime of the plan.

As such, it is submitted that the site should be allocated accordingly.



- The Preferred Option in the current review of the Strategic Development Plan (SDP) for housing land set out in the Main Issues Report (MIR) is for Local Development Plans (LDP) to identify sufficient land to allow for the delivery of new homes at levels not seen for 20 years, with the aim of building 2,190 homes over the next 25 years, and to allow for a higher rate of delivery if there is demand for this. The alternate option of having no further allocations in LDPs is not preferred, and the MIR recognises that both greenfield and brownfield allocations will be required in this regard.
- The need to identify housing sites on greenfield land was supported by the Reporter during the Examination of the current ALDP, who stated that it is not possible to provide sufficient housing land to meet the needs of the city region without some greenfield development [see p106], with the fact that most greenfield allocations in that LDP were carried over from the previous one, and are at an advanced stage of progressing through the planning process [see p107], indicating that additional greenfield allocations are now likely to be required and appropriate.
- The requirement to identify additional housing land is also in line with Scottish Government policy in terms of which priority has been accorded to the delivery of more new housing through:
  - Scotland's Economic Strategy, published in 2015, which identifies four priorities for sustainable growth, one of which, investment, specifically highlights housing.
  - The Joint Housing Delivery Plan for Scotland (2015) which identifies a number of themes with regards to housing, including a lack of housing supply in both public and private sectors.
  - Related to that, the Government launched its More Homes Scotland approach in 2016 to deliver more homes across all tenures.
  - Recognising the centrality of housing in its overall ambitions for Scotland, the Government also made supplying more homes a national strategic "social infrastructure" priority in the 2015 Infrastructure Investment Plan.
- It is therefore clear that the Government is seeking to increase the supply of housing throughout Scotland, placing the impetus on local authorities to allocate more housing land accordingly.
- This emphasis on increasing the supply of housing land lends significant support for the allocation of this site as proposed in terms of this bid. That is particularly so since the site will provide a 25% contribution towards affordable housing.



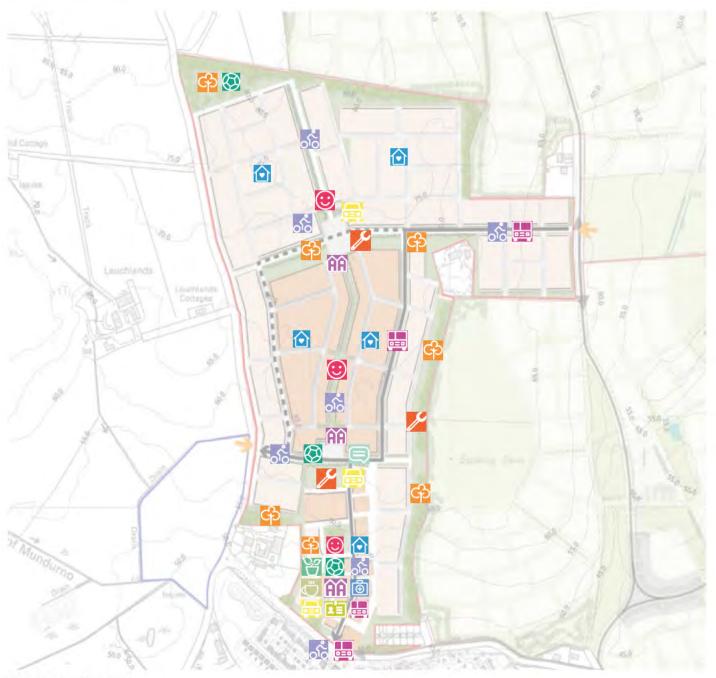
Scotia's development at Dubford



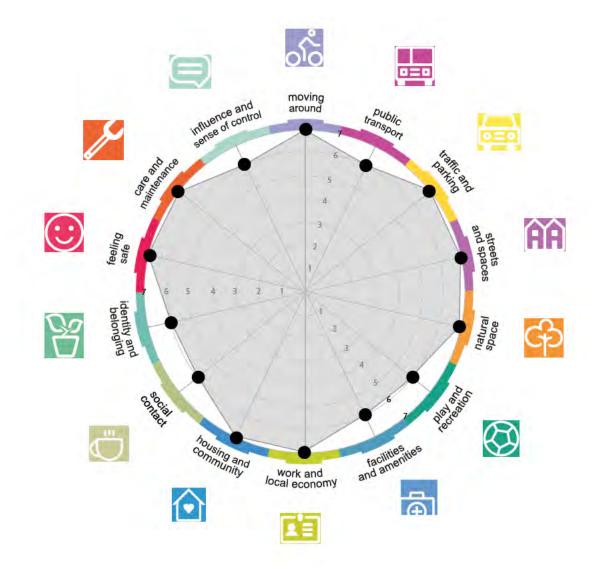
# 9. Appendix 2 - Place Standard

We are aware that the Scottish Government and Aberdeen City Council are prioritising the use of the Place Standard as an important tool in the assessment of existing places and proposed developments.

Scotia Homes is committed to the creation of great places and all of their proposed developments are assessed using the Place Standard method. The assessment opposite has been carried out for the land at Shielhill Farm North and South.



Place Standard Heat Map



### **Summary Statement**

This will be a well connected expansion to the north of the city which builds upon the successful urban design principles which have been delivered in the Dubford development to the south. It offers the opportunity to improve the range of services in this part of the city. The development will be set within an attractive landscape framework which will provide opportunities for recreation and habitat creation, whilst supporting the regeneration of the redundant former extraction quarry.

#### ACCESS AND MOVEMENT

Within the wider context of the site, there is a provision of a new link between the B999 and A90, this provides an opportunity to restructure the pattern of circulation to an east -west axis, which is supported in the Council responses. The elements of this pattern of movement restructuring are as follows:

- The new link to the A90 from the B999 is located within the adjacent proposed development, this is due to the B999 splitting said site into two parts. There is also a need for a new roundabout junction to be constructed on the eastern extents of the adjacent site, as this allows for the new link road to access the A90, this will also provide another access point from the North to the new developments. The exact road alignment and junction configuration will need to be subject of further design work, but will provide the adjacent development with a suitable access road, while also providing an acceptable link to the Shielhill development;
- A network of footpaths and cycleways will link the development to the existing community and attractions to the south, this includes the new development area of Dubford and the potential development at Murcar to the east.

#### SHIELHILL

The emphasis of the development is on promoting sustainable methods of transport and offering choice for a wide range of journeys. The modes which substantial reduce car journeys are:

- Walking and Cycling along safe streets, through the provision of a network of dedicated paths which link adjoining neighbourhoods and open countryside
- Link the neighbourhood with the city of Aberdeen

The inclusion of a local centre within the development, along with a number of open spaces reduces the need to travel outside the site. These facilities will also significantly enhance the sustainability of the adjoining Bridge of Don community.



Example of residential square

# Public Transport

### TRANSPORT

Bridge of Don is served by a number of bus routes. The majority of those bus routes include numerous stops on Jesmond Drive, Scotstown Road and the A90, which are all connected and lead to the Bridge of Don Industrial Estate.

Similarly, in terms of public transport, the newly extended x40 bus route now goes into the Dubford development, with the nearest bus stop being approximately 50 metres from the site. It is likely that futures bus services will be adaptable to make sure that future demand for the growing population and employment opportunites are met in the Murcar area.

Bridge of Don is linked to Aberdeen Train Station via the range of bus services.

Aberdeen Station is the nearest train station and is located approximately 5 miles south of the site.



Public Transport Service

### TRAFFIC CONSTRAINTS

While this was said to be an issue at the time of the preparation of the current ALDP, it was also accepted that this would be addressed when the AWPR opens. Consequently, there is no reason to think this will be an issue that would prevent the allocation of the site in the emerging ALDP.

#### TRAFFIC CALMING

The emphasis of traffic calming needs to be focussed around the southern gateway, as currently traffic travels at high speeds along Shielhill Road. With a local centre been proposed on the southern gateway, it has the potential to create a 'town square' which will reduce the speeds of vehicles along Shielhill Road. Within the proposed development site there will be potential to incorporate some shared surfaces or transitional spaces at key points, for example where the 'loop road' meets the view corridor of the SAM.

### PARKING

Car parking integral to the design of streets and public realm will be provided in accordance with both local and national parking standards. This will include the provision of visitor parking, disabled access and loading requirements;

- In curtilage parking for residential properties will be designed to be discreet so as not to dominate the streetscape;
- Discreet car parking is integrated with the streetscape design and architecture;
- Parking formats will include on-street, in-curtilage, in courtyards or in mews streets;
- Frontage parking in 6m driveways will be minimised, expecially on primary routes.



Example of 'Town Square' Development

# **Street and Spaces**

#### SHIELHILL

Within the new development, networks of streets and paths will be developed in line with the philosophy outlined in 'Designing Streets', giving pedestrians priority over vehicles. It aims to promote a better quality of living for all users and appropriately influence sustainable patterns of behaviour. 'Designing Places' highlights six qualities of sustainable places, and key considerations for street design:

- Distinctive street design should respond to local context to deliver places that are distinctive;
- Safe and Pleasant streets should be designed to be safe and attractive places;
- Easy to move around streets should be easy to move around for all users and connect well to existing movement networks;
- Welcoming street layout and detail should encourage positive interaction for all members of the community;
- Adaptable street networks should be designed to accommodate future adaptation;
- Resource efficient street design should consider orientation, the integration of sustainable drainage and use attractive, durable materials that can be easily maintained.

It is proposed that the street and path networks within the development will be well designed and maximise the output of the above qualities through implementation of the recommendations of this Policy Statement and in compliance with requirements of the City Council.

### **Residential Streets**

We propose an integrated network of close knit residential streets to form a safe and attractive environment. The streets will have a varying but distinctive character depending on their location within the masterplan.

- Streets and public open spaces are designed to be well overlooked in order to be safe, attractive and well used.
- Building elevations, inter-linking garden walls and hedges designed as a single composition to increase enclosure and strengthen placemaking.

- Narrow front garden threshold spaces in principal locations with close proximity of front doors to the street to encourage neighbourliness and the passive surveillance of activity within the street.
- Where the built form overlooks landscape or open space a consistent frontage and boundary treatment will be considered.
- A cohesive and coherent simple palette of materials to unify the streetscape and landscape design with the architecture.
- At junctions with principal and secondary streets the surface material should be designed to mark the transition into the shared space.
- Incorporate localised narrowing of the carriageway to reduce vehicle speeds using street trees or street furniture.
- Principles of Designing Places, Designing Streets policy and The National Roads Development Guide to be followed along with detailed dialogue with Council's Roads Department.
- Car parking in general will be designed to be discreet with a minimum of front curtilage parking.
- On-street parking, where provided, will be designed as an integral part of the streetscape.

#### Accessibility

One of the principles for the masterplan is to create a place offering barrier-free access to people with a disability. Apart from the need for dropped kerbs at road crossings there should be no need for special measures to achieve at-grade access to all buildings.

# අ Natural Space

#### GREEN BELT

Green Belt status, including role as green space buffer between the Bridge of Don and Potterton and extent to which development of the site would contribute to urban sprawl - Scottish Planning Policy 2014 (SPP) sets out a number of reasons why a green belt may be designated, these being to:

- direct development to the most appropriate locations and support regeneration;
- protect and enhance the character, landscape setting and identity of the settlement; and
- protect and provide access to open space.

These policy principles are reflected in the extant ALDP, which states that:

"The aim of the Green Belt is to maintain the distinct identity of Aberdeen and the communities within and around the city, by defining their physical boundaries clearly. Safeguarding the Green Belt helps to avoid coalescence of settlements and sprawling development on the edge of the city, maintaining Aberdeen's landscape setting and providing access to open space."

In this instance, it is submitted that the continued designation of this site as Green Belt does little or nothing to help achieve these objectives: the site provides no public access to open space; the development of the AWPR to the north provides a far more obvious, less arbitrary and more robust line of separation between development at Bridge of Don and settlements to the north than the current Green Belt boundary does; and retaining the site as Green Belt does nothing to support regeneration. Conversely, removing the site from the Green Belt and allocating it for high quality development with appropriate landscaping will contribute a lot more towards Aberdeen's landscape setting than the current designation does.

At the same time, it is submitted that this site is of limited landscape value, and does little or nothing to contribute to the Green Belt or Green Space Network designations in this regard, with the potential for this contribution to be increased if the site is redeveloped. Indeed, the Council concurred with this view when granting planning permission for offices and a workshop, open storage yard and the erection of a boundary fence on the site in January 2013 (application reference P121292), the committee report for which expressly states that:

"The site is already considerably degraded, so that it does not represent a landscape asset or feature of significant value in terms of natural heritage. It does not currently contribute positively to the strategic function of the green belt or green space network...."

Given the Council's own recognition that the site does not contribute to either the Green Belt or Green Space Network, it is submitted that there is no justification for it being retained as such in the emerging ALDP, and that re-zoning the site to allow for its redevelopment in a way that will significantly improve both its ecological and landscape value as proposed in terms of this bid is the far better option.

#### OPEN SPACE

Bridge of Don offers a number of large open spaces and fields. Scotstown Moor Local Nature Reserve (LNR) is located less than 500m south of the site. The LNR is open to the public and provides a large network of paths, with the inclusion of Core Paths and Aspirational Paths, which provide a link between the reserve and the coast. The 34ha reserve encompasses the B997 joining to the adjacent Middleton Park to the west, and stretches south into Denmore.

### ENERGETICA

The Energetica Project will significantly enhance the green space network in and around the local and wider areas through the provision of linkages to the coastline.



Scotstown Moor Local Nature Reserve (LNR)

# Play and Recreation

#### SHIELHILL

### Ecology

Much of the site is actively farmed (especially the small parcel to the west and the northern parts of the large parcel), there are no known species or habitats of significant importance within the site. A green corridor could provide ecological connectivity between the land to the north and the Dubford Development to the south.

#### Provision

Approximately 10 hectares are proposed for open space, this will include both formal and informal areas of open space, structural planting, SUDs and green networks.

The sequence of open spaces, view corridors and landscape edges are basically described in this section;

- Eastern Edge
- SAM View
- Shielhill Park
- Green Corridor

### Eastern Edge

This holds a crucially role within the concept masterplan as there is a need to provide a suitable buffer on the eastern edge from the Standing Stone SAM, it will also allow for an attractive frontage to be created along the eastern edge.

#### SAM View

The access road on the western boundary is coordinated on a viewing axis of the SAM. There is a series of spaces along the view corridor, the eastern gateway leads to a central transition space with continuation of the corridor leading to a green edge on the eastern extents.

#### Shielhill Park

This central open space provides a space for a SUDs to be located depending on topography. This space also holds a key role as it is along the view corridor to the SAM, and with development on all sides of this space it could act as a focal point and 'village green'.

#### **Green Corridor**

The Green Corridor which commences at the southern gateway, provides an axis for development to be based from it as it heads to the northern extents. The central section will feature two transitional spaces, this is where the 'loop road' interacts with the green corridor, with these two transitional spaces being connected by a green link through the core the development.



Examples of Open Spaces



The context of the site provides a basis for design decisions. An analysis of the local character, including the retail and leisure opportunities has been undertaken to inform the proposals.

#### RETAIL

Bridge of Don is not particularly well served by retail facilities and services considering the size of the settlment. The two District Centres at Middleton Park and Danestone, which offers a wide range of facilities, are detached from the Denmore/Murcar area.

However in recent years, a Marks and Spencer's and Costa have been developed to the North of the Murcar Industrial Estate, which is approximately 1km south east of the site.

There are a number of convenience stores and services which are disseminated throughout the area, for example Boots Pharmacy on Scotstown Road approximately 2km from the site, and the Bank of Scotland on Ellon Road approximately 2.4km from the site. The nearest large supermarket is Asda which is located at the Middleton Park District Centre on Jesmond Drive, which is around 2km from the site.

### LEISURE

There are three main leisure attractions within close proximity to the site: Murcar Links Golf Course located 2.3km east of the site; and indoor go-karting centre; and an indoor football centre, which are both located on the Bridge of Don Industrial Estate, around 2km south of the site.

#### RELATIONSHIP

Relationship to the existing settlement and proximity to facilities when assessing the site's relationship to the existing settlement and proximity to facilities during the last ALDP review, the Council did not seem to take development at Dubford into account. They did however take this into account when assessing bids for other sites in the area. For example, in assessing the nearby site at Shielhill (Bid B0206), the Council expressly commented that concerns about proximity to the existing settlement and proximity to facilities would be addressed through completion of the Dubford development, with the local shopping, health and recreation facilities that this will provide.

Given that the Dubford site is currently in the process of being developed out, and the proximity of this site to that development, there should be no question about the extent to which development on this site would also be well connected to existing settlements and facilities.

### LOCAL CENTRE

A small local centre provision will offer a range of facilities to help meet the local needs. Also answering some of the questions around the demand for local retail and community facilities in the existing community. The range of potential facilities are as follows:

- Convenience Store
- Small Shops
- Business Space
- Community/Health Facilities

The significance of providing a local centre within the development should not be underestimated. The intention is to deliver a fully intergrated sustainable urban extension which will make a positive contribution to the function, character and appearance of both the new development and the existing locality.



Example of Ground Floor Retail Units - Cove, Aberdeen

# Work and Local Economy

The context of the site provides a basis for design decisions. An analysis of the local character, inlcuding employment opportunities has been undertaken to inform the proposals.

#### EMPLOYMENT

At present the closest employment opportunties to the site are within the converted Mill of Mundurno, which is less than a 1km to the south east of the site. The Mill of Mundurno offers a range of job opportunities in hospitality since its transformation into a restaurant and hotel.

Murcar Industrial Estate and Commercial Park are located just over 1km to the south east of the site, runs adjacent to the A90/Ellon Road and can be easily accessed by residents or visitors through either public transport sevices or private transport.

Directly south of the Murcar Industrial Estate and Commerical Park are Denmore and Bridge of Don Industrial Estates. Combined, these industrial estates provide a substantial strip of employment land which links directly to the Science and Energy Park at the heart of Bridge of Don.

Masterplan Zone 1 shows the allocation of 27 hectares of land to be utilised for employment, and to be developed between 2024 and 2030. The Energetica Project may have some influence in the locality through more investment and employment opportunities. Provision of the nearby residential developments must be capabale of adhering to the the principles of sustainable development, by reducing the need to travel by providing a sufficient number of homes near employment areas.

Beyond the Industrial Estates there are a number of hospitality offers such as; hotels, pubs and restaurants which are spread throughout the locailty. These facilities are mostly outside the walking distance from the site. This nature of facilities spread is an issue for the existing population of Bridge of Don. New development at Shielhill should consider the provision of local facilities that would also provide benefits to the existing local community.







Examples of Local Employment Opportunties

#### HOUSING DEMAND

In terms of future housing growth, the Main Issues Report (MIR) for the review of the Strategic Development Plan (SDP) points to the need to anticipate high levels of growth and an increase in the housing supply target, fuelled by economic recovery. That being the case, there will be a requirement for additional housing land throughout the SDP area.

Specifically, the Preferred Option in terms of the MIR is for Local Development Plans to identify sufficient land to allow for the delivery of new homes at levels not seen for 20 years, with the aim of building 2,190 homes over the next 25 years, and to allow for a higher rate of delivery if there is demand for this. The alternate option of having no further allocations in LDPs is not preferred.

In taking forward this Preferred Option, the MIR recognises that both greenfield and brownfield allocations will be required, but states that councils would be expected to prioritise brownfield sites and the currently 'constrained' supply before making any new allocations. The allocation of this site for residential development would be in line with that expectation.

The requirement to identify additional housing land is also in line with Scottish Government policy in terms of which priority has been accorded to the delivery of more new housing through:

- Scotland's Economic Strategy, published in 2015, which identifies four priorities for sustainable growth, one of which, investment, specifically highlights housing.
- The Joint Housing Delivery Plan for Scotland (2015) which identifies a number of themes with regards to housing, including a lack of housing supply in both public and private sectors.
- Related to that, the Government launched its More Homes Scotland approach in 2016 to deliver more homes across all tenures.
- Recognising the centrality of housing in its overall ambitions for Scotland, the Government also made supplying more homes a national strategic "social infrastructure" priority in the 2015 Infrastructure Investment Plan.

It is therefore clear that the Government is seeking to increase the supply of housing throughout Scotland, placing the impetus on local authorities to allocate more housing land accordingly, with brownfield sites to be prioritised in this regard.

At the same time, the approach taken to brownfield sites in the MIR for the SDP is in line with that taken in Scottish Planning Policy 2014 (SPP), which states that spatial strategies within development plans should promote a sustainable pattern of development, to which end decisions should be guided by a number of policy principles, including looking at the re-use or re-development of brownfield land before new development takes place on greenfield sites.

This emphasis on increasing the supply of housing land, in particular on brownfield sites as set out above, lends significant support for the allocation of this site as proposed in terms of this bid. That is particularly so since the site will provide a 25% contribution towards affordable housing.

#### RESIDENTIAL

The dwellings will be primarily be family housing with a range of types and tenures. A small amount of flatted units may be provided within the local centre. These would be located within mixed use blocks, consisting of retail/businesses on the ground floor and residential use on the upper floors. Affordable housing will be provided in line with the current LDP Policy.

The proposed residential area would have a variety of densities. With these differing densities there will be a series of character areas which reflect localised typography, landscape and view corridors.

# 📛 Social Contact

### LOCAL CENTRE

The provision of a local centre within the proposed Shielhill development will have a crucial role in the delivery of a fully integrated sustainable urban extension. The Local Centre will offer a range of facilities that will meet the demands of the existing and future community. However the 'Town Square' aspect will play a completely different role as it will reduce the speed of vehicles along Shielhill Road.

### PARKLAND

A range of open spaces will be offered with the proposed development that serve the proposed and existing community of the Bridge of Don. There will be a mixtue of informal and formal areas of open space, along with areas for structural planting, SUDs and green links.

### ROUTES

One emphasis of the development been the creation of a sustainable extension, to local walking and cycling routes, improving sustainable transport options. A result of this will see a substantial reduction in car journeys between adjoining neighbourhoods and the countryside.





Examples of Walking and Cycling Routes



### SCHEDULED ANCIENT MONUMENT (SAM)

Although the assessment of the site during the preparation of the ALDP 2017 identifies elements of the historic environment in the vicinity of the site, it should be noted that there are none within the site itself. The nearest feature is [50m] away and, as shown on the indicative layout plan will be screened by landscaping from any development on this site.

#### MIX

In terms of types and tenures there will be a vairety, this will create a dynamic community within the development. Primarily the development will be family housing, however within the local centre there will be flatted units above the retail/businesses that occupy the ground floor space.



Scotia Homes existing development

# ☺ Feeling Safe

### SURVEILLANCE

Natural Surveillance is the basis for promoting safety within a development or space. Within the proposed Shielhill development, streets will be well lit and open spaces will be overlooked to help aid surveillance of these spaces, this will help combat against vandalism and other anti-social behaviour.



Example of Natural Surveillance

# Care and Maintenance

#### **OPEN SPACE**

The open space provision will be of high quality and will be maintained accordingly. This can be aided through passive surveillance that occurs throughout the development, in particular over the open spaces where it has the potential to reduce the potential of littering, dog fouling and vandalism from occuring.

### REFUSE

There will be suitable locations for refuse collections, and for the local centre there will be appropriate stores for refuse and recycling to be stored.





Examples of Care and Maintenance



# Influence and Sense of Control

### CONSULTATION

Once this site has been alloacted, the next stage of design would involve engagement with the existing community and local stakeholders through community consultation.





Examples of Public Consultations



# **BT BROADBAND AVAILABILITY CHECKER**

For Postcode AB23 8BJ

ADSL Products	Downstream Line Rate(Mbps)	Upstream Line Rate(Mbps)	Downstream Range (Mbps)	Availability Date
WBC ADSL 2+	Up to 4		2.5 to 6.5	Available
ADSL Max	Up to 3		2 to 6	Available
WBC Fixed Rate	1			Available
Fixed Rate	1			Available
Other Offerings				Availability Date
ADSL Multicast				Available

Postcode only checks will not return any result for fibre services (FTTP, FTTC:VDSL and G.fast).

For all ADSL services, the stable line rate will be determined during the first 10 days of service usage.

Throughput/download speeds will be less than line rates and can be affected by a number of factors within and external to BT's network, Communication Providers' networks and within customer premises.

The Stop Sale date for Datastream is from 30-Jun-2012; the Formal Retirement date for Datastream is from 30-Jun-2014. The Stop Sale date for IPstream is from 31-Oct-2012; the Formal Retirement date for IPstream is from 30-Jun-2014.

Please note that postcode and address check results are indicative only. Most accurate results can be obtained from a telephone number, NAD, UPRN or Access Line ID (ALID) check.

Note: If you decide to place an order for a WBC fibre product, an appointment may be required for an engineer to visit the end user's premises to supply the service.

Thank you for your interest.



## North & South Bid

The subject site has largely been undeveloped and in agricultural use since sometime before the 1870's until the present time. Similarly, the surrounding area has also been used predominantly for agricultural use, interspersed with small dwellings and areas of woodland, over the same time period.

A Sand and Gravel Quarry is however historically present to the immediate south of the Subject Site from the 1950's through to present day. Extraction of materials from the quarry have since ceased however its remains in operation as an aggregate mixing facility and also operates as a base for a haulage company. From visual inspection the area does not suggest that it has been infilled.

In view of the foregoing it will be necessary to undertake a detailed quantitative assessment of potential risks to the water environment and potential ground gas risk.

Should any environmental risks be highlighted as part of the detailed quantitative assessment these shall be remediated in full such that the site would not be adversely impacted but rather fully regenerated following it former brownfield quarrying activities.

#### South Bid

The subject site is a former Sand and Gravel Quarry from the 1950's through to present day. Extraction of materials from the quarry have since ceased however its remains in operation as an aggregate mixing facility and also operates as a base for a haulage company. From visual inspection the area does not suggest that it has been infilled.

There is a small eastern section of the site which is undeveloped and in agricultural use since sometime before the 1870's until the present time. Similarly, the surrounding adjacent area has also been used predominantly for agricultural use, interspersed with small dwellings and areas of woodland, over the same time period.

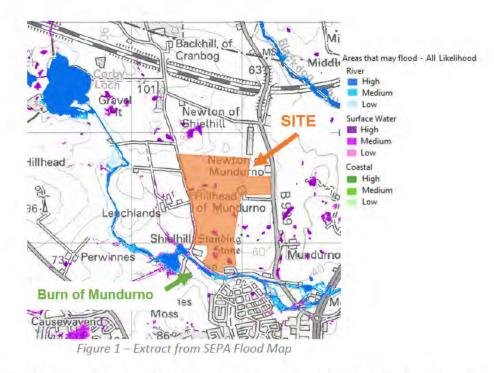
In view of the foregoing it will be necessary to undertake a detailed quantitative assessment of potential risks to the water environment and potential ground gas risk.

Should any environmental risks be highlighted as part of the detailed quantitative assessment these shall be remediated in full such that the site would not be adversely impacted but rather fully regenerated following it former brownfield quarrying activities.



#### Flooding:

A 'high level' scoping study was undertaken in accordance with Scottish Planning Policy, June 2014 (SPP) which identified fluvial flows from the Burn of Mundurno and Pluvial (surface water) flooding due to intense rainfall related overland flows as the main sources of flooding which could potentially impact the new site. An extract from SEPA's indicative flood map is contained below for information.



In terms of fluvial flooding, The Burn of Mundurno drains a catchment area approximately 8.9km<sup>2</sup> and flows in a northwest to southeast direction along the southern boundary of the site before crossing below the B999. An extract from the Flood Risk Assessment dated January 2012 undertaken by EnviroCentre confirms the proposed site is located above the areas identified as being susceptible to fluvial or surface water flooding.



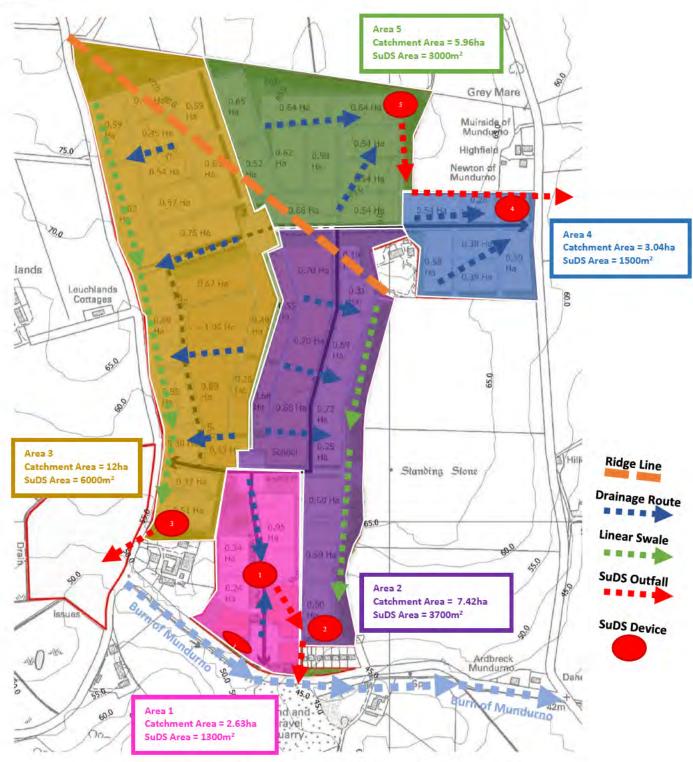
Figure 2 – Extract from January 2012 Flood Risk Assessment

Regarding Pluvial (surface water) flooding as a result of intense rainfall related overland flows which could potential pond in localized depressions, this has been assessed resulting in a generous landscape buffer strips and areas of open space which together with the site topography and an enhanced drainage network, as part of any new development, will suitably mitigate the risk to overland flooding.



# **Drainage Network Analysis:**

This scoping study has been undertaken for the proposed development at Shielhill to develop the surface water drainage network and appropriate SuDS locations. Five drainage networks have been identified and are outlines below.



Proposed Surface Water Drainage Network

The findings of the desktop study above have been used to inform design development, to identify the most appropriate location and estimated capacity of the required SuDS measures for each individual catchment thus ensuring a integrated drainage network at an early design stage.



#### **Transport Statement:**

Access to the development will be provided via a new priority junction located on the southern boundary with Shielhill Road. The site will benefit from an internal road network to maximise permeability and provide access to the wider road network. Further connections will include a secondary access to the west linking with the unclassified "Corby Loch" road. It is envisaged that local road improvements will be necessary such as road widening for which the developer has control of adjacent land. At an appropriate time and as part of future phases a new access will also be formed to east via a new priority junction linking with the B999 Tarves Road.

The internal road design will adopt the "Designing Streets" philosophy set out within the Scottish Government policy documentation introduced in 2010. This involves forming shared surface carriageways introducing "Courtyard" areas and using hard and soft landscaping to visually soften the development. The proposed street design will adopt features, such as landscaping, on street parking for visitors, shared (communal) courts, reduced lengths of road, differing surface materials, blocks & squares, the lack of junction radii. These enhanced streets all encourage pedestrian accessibility providing a visual and physical cue encouraging lower vehicle speeds.

It is envisaged that the urban expansion along Shielhill Road linking with the existing Dubford development will enhance the existing road creating a safe and easily accessible development. Allocation of the Shielhill site will ensure enhancements such as traffic calming, pedestrian crossings and lighting upgrades can be delivered. The urban expansion along Shielhill Road would allow the implementation of a 30mph speed limit together with traffic calming measures proposed either side of the entrance along with a change in road surfacing. Such surfacing would extend into the site, forming part of a civic square with abutting commercial premises. Pedestrian linkages to Dubford will be formed and enhanced to provide clear and direct routes to the proposed new civic square and commercial premises. The addition of street lighting would link the Dubford vehicle entrances, Shielhill entrance and the Roundabout to west with formal street lighting which will promote safer use of road at night and enhance pedestrian and cyclist usage between the neighboring Dubford developments.

The site is well located to encourage pedestrian and cycle travel with access to the wider network and local community via a number of informal countryside paths as-well-as existing public footways to local services frequently used throughout the day. Existing bus services are within a short walking distance operating along Shielhill Drive. The existing bus stops both northbound and southbound have excellent facilities including modern bus shelter and up-to-date timetable information. It is anticipated that bus service could extend north to meet demand.

As part of any future planning application, a transportation assessment will be required and will determine the need for Local road improvements. The recent road improvements carried out as part of the neighboring Dubford development at Scotstown Junction, Denmore Road Junction and future B999 Tarves realignment and Murcar Roundabout upgrades will benefit the capacity of the local road network.

In summary the site is well located in terms of proximity to existing walking and cycling routes and is within a reasonable walking distance to existing public transport in compliance with Scottish Planning Policy, June 2017 (SPP). Allocation of the Shielhill site will ensure improvements to the local road network.



Scottish Water are presently assessing the development site and it is likely further studies will require to be carried out to determine if the existing sewer / water network can adequately service the demands of the development. These studies will identify any mitigation or enhancement works necessary. It should be noted such improvement works will be delivered between the Developer and Scottish Water.

#### **Fresh Water Supply:**

It is anticipated due to the proximity of the existing water infrastructure a connection will be made to the existing public water main recently installed in Shielhill Drive to the south of the development site.

#### Drainage FOUL:

Due to the existing topography, foul water sewers from the site will drain either by gravity or pumped flow and discharge into the existing public sewer located in Shielhill Drive to the south of the development site.

#### Drainage SURFACE:

There is often limited space for surface water drainage due to commercial pressures and planning principles adopted such as 'design streets. It is therefore critical to develop an overall drainage solution at the outset which fully integrates with the amenity space and surrounding landscape. Refer to separate Surface Water Drainage Assessment.

It is considered the site characteristic and development layout encourage the use of Sustainable Drainage System (SUDS) measures and these will be used to contain run-off volumes generated by critical rainfall events. Surface water will be attenuated and discharge at a controlled rate, not exceeding the greenfield run-off rate. This will mimic the natural drainage of the catchment and mitigate many of the adverse effects of surface water run-off from urban development.

By dealing with runoff at source, the volume of water and the potential amount of contamination is less, which requires smaller SuDS components downstream. Often source control components are within the curtilage of properties and maintained by the property owner and can include rain gardens, sometimes referred to as 'bioretention cells'. Generally, a shallow depression in free-draining soil rain gardens are planted with water tolerant plants. They include an over-flow to allow excess rainfall to be safely routed away from houses. This would either be directed towards a separate garden soakaway, watercourse or surface water drainage system.

Gravel filter trenches and swales are appropriate source control components for dealing with runoff from hard standing areas, including adoptable roadways. Where infiltration to ground cannot be integrated, site control will likely be established using strategically located detention basins providing a further level of treatment and overall attenuation/containment prior to discharging into the Burn of Mundurno at a controlled rate, not exceeding the greenfield run-off rate.



Aberdeen Local Development Plan Review

Main Issues Report Consultation Response

# **Question 1 – New Housing Sites**

# Are there any other sites that would be suitable for housing?

Yes, bid reference: B0214 – Shielhill South (although noting that, whereas not all of the most northern part of the original bid is brownfield land, the site could be restricted to just the most extensively developed area to the south of this without impacting on the quality of the place to be created or on the viability of the development. The indicative masterplan submitted with this response shows the revised boundary and how this brownfield site could be developed to provide a high quality residential development with extensive landscaping, in particular to the north, and good connections to both existing development at Dubford and potential future development in the area).

# **Question 3 – Brownfield and other Opportunity Sites**

# Are there any further brownfield or other opportunity sites which would be suitable for redevelopment?

Yes, bid reference: B0214 – Shielhill South, with the site boundary revised as outlined above.

## Introduction

Our client, Scotia Homes Ltd, wishes to promote bid reference B0214 – Shielhill South as a site that would be suitable for a mixed-use residential development and contests the officers' conclusion that it is undesirable for allocation in the review of the ALDP.

In considering this, particular regard should be given to provisions of Scottish Planning Policy (SPP) and the Proposed Aberdeen City and Shire Strategic Development Plan (PSDP) which make it clear that brownfield sites should be given priority when bringing land forward for housing, with a target for at least 40% of all new housing to be on brownfield sites (see below). At the same time, the PSDP also emphasises the importance of reducing travel distances, and making walking, cycling and public transport more attractive to people.

As set out in our client's initial response to the call for sites and in the following paragraphs, our client's site at Shielhill complies with these criteria, and should accordingly be looked on positively for inclusion in the new Local Development Plan.

# Site assessment

The officers' assessment of bid reference B0214 confirms that the site is south facing and relatively flat, with good drainage and no significant landscape features that would constrain development here. It is also noted that the site is well located in terms of its proximity to existing bus routes, facilities and employment opportunities, with the Murcar and Denmore Industrial Estate, Denmore Commercial Centre and the Bridge of Don Retail Park all within close proximity of the site, as well as bus links to the city centre, Aberdeen Royal Infirmary and beyond. There are no infrastructure capacity or other constraints identified, no concerns about any potential land use conflicts, and the site is assessed positively in terms of its contribution to the land use mix. On all these points, the site scored a maximum of 3, with this supporting the proposed allocation of the site for a mixed use residential development.

In addition, in terms of access to services it should be noted that development at Dubford to the south includes local retail units and play areas, while the Scotstown Moor Local Nature Reserve, just a short distance away, also provides informal recreation and exercise opportunities The locations of nearby services and facilities are highlighted on the enclosed Local Features and Services drawing, which shows the vast majority of the site is within 400m of local services at Dubford. The completed bus terminus at Dubford is shown at Figure 11 of Appendix One, with Figures 12 to 14 showing the completed retail units.

This notwithstanding, the assessment concludes that the site should remain as green belt on the basis that

"This forms part of an area which acts as a green space buffer between Bridge of Don and Potterton and has the green belt function of helping to protect the identity of both areas. Its development would lead to urban sprawl. It is relatively remote from existing facilities and accessibility is poor. Part of the site was considered during the Examination into the 2017 LDP. The reporters concluded that the greenbelt status of the land at Shielhill is appropriate and contributes to the landscape setting of Aberdeen. The current Shielhill Road is an easily identifiable and robust green belt boundary in this area. Residential development would intrude into the open countryside and have an unacceptable impact on the landscape setting of the city."

As set out below, our client strongly disagrees with that conclusion, particularly given that the site scores a maximum of 3 for 13 of the 21 assessment criteria as outlined above, including



the criteria relating to accessibility and proximity to services; as such, the assessment's conclusion with regards to these criteria is wholly unsupported by the assessment itself.

And indeed, if the provisions of the PSDP outlined above are taken into account, it would indicate that brownfield sites which are in close proximity to services and employment opportunities, and which are easily accessible by means of travel other than private car, should be favoured for development. As our client's site is both a brownfield site and scores a maximum of 3 in terms of the criteria on accessibility, proximity to facilities, and proximity to employment opportunities, it is submitted that it should be favoured for development accordingly.

With regards to the criteria against which the site has not scored the maximum of 3, it still scored well (2) in terms of those set out below, with any concerns that were raised addressed as follows.

- Exposure as set out above, it is recognised that the site is south facing, in addition to which it is noted that existing vegetation gives some shelter from northerly winds. To the extent that this vegetation is described in the officers' assessment as being *"limited"*, the concept masterplan submitted with the initial bid shows the potential for further planting to be incorporated along the northern edge of the site to provide additional shelter. At the same time, the Council's assessment of the existing vegetation as *"limited"* supports the conclusion that the site currently contributes little to the green belt, and should accordingly be considered appropriate for reallocation, as discussed further below.
- Flood risk the assessment identifies that the Mundurno Burn follows the southern edge of the site and is prone to flooding, such that hard development would need to avoid this area. As set out in more detail in the supporting report submitted with the bid (see page 16), a Flood Risk Assessment undertaken by EnviroCentre in 2012 confirms that the proposed site is located above the areas identified as being susceptible to fluvial or surface water flooding. At the same time, it should be noted that the Burn of Mundurno runs on the opposite side of Shielhill Road from the site (closer to existing development at Dubford than to the development area now proposed) and the SEPA flood risk maps show that any risk of river flooding is to the south of Shielhill Road, whilst there is only a small area of the site at medium risk of surface water flooding, there is no reason for the site to be marked down in this regard. Likewise, during preparation of the extant ALDP, the Council's assessment of the Dubford site concluded that there were no flood risk issues and, in recommending approval of planning application reference P121292 for the erection of offices and



light industrial development on part of the site, the Committee Report for that application confirms that the flooding team had no objection to development on the site.

- **Built/cultural elements** in not giving the site a maximum score in this regard, the only built/cultural elements that are identified in the assessment are a row of detached inter-war houses to the east (with it being noted that these are set at a higher level and screened by a bund) and disused farm/industrial buildings to the west. None of these are identified by Historic Environment Scotland as being of any historic significance and they are not covered by any historic environment designations which accords them any degree of protection. That being the case, along with the fact that there would be no impact on the existing houses as a result of the difference in levels, there is no reason for the site to be marked down in this regard and it should instead be given a score of 3 in relation to this criteria.
- Natural conservation while the assessment indicates that the site is identified as an area of potential bat habitat and the presence of Pipistrelle Bats has been recorded within 100m of the site, it is important to recognise that the potential existence of bats on a site does not in itself preclude development. Rather it would require a bat survey to be undertaken and, in the event that bats were found to be roosting on the site, any mitigation put in place before development can take place, with an appropriate licence for such works having been secured from Scottish Natural Heritage.

Likewise, while the site is covered by the Green Space Network designation (as part of the Denmore, Mundurno, Shielhill Farm link green space), the designation listing notes that much of the habitat is comprised of amenity grounds throughout the industrial estate and some housing. It also notes that the designation passes through ALDP allocated site OP3 and is adjacent to allocations OP2 and OP25, demonstrating that development can be accommodated within this part of the green space network. Indeed, as set out in the supporting report submitted with the original bid, the development proposed by way of this bid provides the opportunity to enhance the habitats and biodiversity that the site supports, as well as improving its amenity value.

It should also be noted that, as stated above, the officers' assessment elsewhere describes the vegetation on the site as "*limited*". Given the "*limited*" vegetation at present, and the potential that development of the site presents in terms of enhancing this, the proposed allocation should be assessed positively in nature conservation terms.



Finally, as noted in the assessment, Local Nature Conservation Site, Local Nature Reserve and SSSI designations covering the Scotstown Moor/Perwinnes Moss area lie off-site to the south west, such that these would not be affected by development on the site itself.

- Direct footpath/cycle connection to community and recreation facilities and resources – whilst that assessment indicates that there are no pedestrian facilities on Shielhill Road to the south, and no core paths or cycleways in the vicinity of this proposal, the concept masterplan included in the supporting report submitted with the initial bid shows the proposed incorporation of a traffic calming and crossing feature to facilitate pedestrian access to the development to the south, and further afield through this. At the same time, the supporting report incorporates a Transport Statement from Cameron + Ross which notes that there are a number of informal countryside paths which will also encourage pedestrian and cycle travel, and accordingly states that the site is well located for pedestrian and cycle travel.
- Contamination the assessment notes that the site forms part of Shielhill Quarry and, in order to confirm that there are no contamination issues, a risk-based site investigation will be required. This is also noted in the supporting report submitted with the bid, which includes a contamination statement by Cameron + Ross, in terms of which it is made clear that any environmental risks that are identified would be remediated in full such that the site would not be adversely impacted, but rather would be fully regenerated. At the same time, it must be recognised that the potential for contamination will almost always need to be investigated when the redevelopment of a brownfield site is proposed, and this needs to be balanced against the benefits that the re-use of such brownfield sites brings, and the policy support for developing brownfield sites ahead of greenfield ones, in particular in the PSDP as set out above and through SPP. The site should not therefore be scored down in terms of this criteria.

The only criteria against which the site scored the minimum of 1 are then Landscape fit and the Relationship to the existing settlement, each of which are considered in turn below.

Landscape fit – the assessment describes the site as forming part of an area which acts as a green space buffer between the Bridge of Don and Potterton and has the green belt function of helping to protect the identity of both areas, with the Shielhill Road north of Dubford forming a robust green belt boundary. This however ignores the fact that the site is brownfield land, the previously developed nature of which means that it does not contribute to the green space buffer between the Bridge of Don and Potterton. The former quarry also lies much lower than the adjoining



landform, as illustrated in Figure 2 of Appendix One. As such, any development here would be at a lower level than the surrounding agricultural land, helping this to fit naturally into the landscape.

At the same time, as set out in more detail in the supporting report submitted with the bid, the AWPR now establishes a clearer and more robust boundary between the Bridge of Don and settlements to the north than Shielhill Road does, inviting the green belt boundary to be reviewed accordingly. It should in particular be noted that, when previously granting planning permission for office and light industrial development on the site, the Council expressly stated that the site does not contribute to the strategic function of the green belt. In light of the Council's own views in this regard, there is no justification for concluding that the proposed allocation would have a negative impact on the green belt's functions, or in terms of landscape fit.

Relationship to existing settlement – in considering the relationship to the existing settlement, the officers' assessment looks at the "subtle" feature of lower ground which is described as separating development at Denmore and Middleton Park from the higher ground to the north at Mundurno and Perwinnes and the woodland areas at Parkhill, stating that development breaking out over this feature would add to a sense of urban sprawl unconnected to the existing urban area. This however is largely an extension of the concerns about landscape fit set out above, rather than an assessment of the relationship to the existing settlement per se and, as such, constitutes double counting against that criteria.

If the relationship to the existing settlement is assessed properly, due regard must be given to the fact that the site has otherwise been assessed positively in terms of its proximity to facilities and employment facilities (scoring a 3 against each of these) and hence it is not logical to state that it is not well related to the existing settlement.

In addition, development here would form a natural extension to the residential development to the south, on a site on which there is already existing development beyond the "*subtle*" line of lower ground referred to in the assessment, as well as bid reference B0208 which is now recommended for allocation in the new ALDP. It is accordingly submitted that the Council's assessment of the site in this regard is not justified, and the site should instead be assessed positively with regards to its relationship to the existing settlement.



# Other material considerations

# Scottish Planning Policy and brownfield land

SPP states that "Previously developed land (also referred to as brownfield land) is a potential source of sites for new development and planning authorities should support and promote proposals to bring vacant or derelict land back into productive use for development or to create more attractive environments." It also stresses that development of such sites is preferred to development on greenfield sites.

As set out above, the PSDP then reiterates that support for the redevelopment of brownfield land, with the target of at least 40% of new development being on such sites.

Given that the site comprises brownfield land as stated previously, with part of this having been used as a quarry in the past, and short terms lets of the concrete mixing plant, yard, lorry park and workshop on the site due to end by the time the emerging ALDP is adopted, priority should now be given to finding a new use for what is a largely degraded site (see photographs included in Appendix One) in accordance with both SPP and the PSDP. A mixeduse development such as that proposed by way of this bid would be a positive improvement on the current use in terms both its compatibility with neighbouring residential development and its environmental impact, with opportunities provided for positive enhancements to that as set out above and in the supporting report submitted with the bid.

# Proposed allocation of bid reference B0208

Our client supports the proposed allocation of bid reference B0208 for the reasons set out in the officers' assessment of the site. In making that allocation, the officers' assessment recognises the merits of redeveloping brownfield sites of this nature, particularly given the close proximity to the largely complete Dubford development, the limited contribution that a previously developed site makes to the green belt objectives, and the potential for pedestrian access into Dubford to be provided. In applying the same analysis to this site, it is considered that the combined allocation of this and bid reference B0208 presents an even better opportunity to improve the residential character of the area through the regeneration of surrounding brownfield land, and the provision of the appropriate balance between residential development and associated civic space and commercial facilities.

## **Commercial centre**

Our client's initial bid describes the vision for Shielhill as including a civic square on the southern part of the site, with commercial premises in this to serve not only the proposed



new housing on the site but also the existing development at Dubford to the south (with a new pedestrian link provided to facilitate easy access between the two). There is, however, a need for a critical mass of housing to support the commercial viability of that centre and hence the development of this site is required in addition to the housing at Dubford. This is confirmed in a letter from the Co-op which is submitted with this response, from which it is clear that the Co-op would consider the Dubford area to be "a great location for a new Co op" if there were a viable catchment area of potential customers. However, as also set out in the letter, the Co-op are regretfully unable to invest in a store in the existing Dubford development as there is not considered to be a viable catchment area at present. The residential development proposed in terms of our client's bid would directly help to address this, particularly when viewed together with other committed development at Chingmere and future development on the Walker Technical Site as proposed in bid reference B0208 (which is assessed as desirable in the MIR as outlined above). Combined, it is considered that development across these three sites could provide the necessary catalyst for the Co-op and others to take up commercial space in the proposed commercial centre, to the benefit of the whole area.

# Deliverability

The Council's initial call for sites stressed the importance of bid sites being capable of being implemented within the Plan timeframe, with regards to which our client can demonstrate a positive track record of delivering high quality development, including on the Dubford site immediately to the south. Here, 164 units have been delivered by our client over the past four years, which compares favourably with other sites in the City.

## Conclusion

For the reasons set out above, as well as those given in our client's initial response to the call for sites, it is submitted that the officers' reasons for concluding that the site is undesirable are not justified and that, as a brownfield site which is demonstrably well located for access to services, facilities and employment opportunities, it should favoured for development. It is accordingly submitted that the site should be allocated for a mixed use residential development as set out in the original bid documentation.



# Appendix One



Figure 1 - Site entrance



Figure 2 – Site at present



Figure 3 - Site at present



Figure 4 - Site at present





Figure 5 - Site at present



Figure 6 - Site at present





Figure 7 - Site at present



Figure 8 - Site at present

L 1



Figure 9 – Site at present



Figure 10 - development underway to south





Figure 11 - completed bus terminus at Dubford



Figure 12 – Completed retail units at Dubford





Figure 12 - Completed retail units at Dubford



Figure 13 - Completed retail units at Dubford





01/04/2019

Martin Forbes Land & Planning Manager Scotia Homes



#### **Dear Martin**

#### PROPOSED CO OP STORE, DUBFORD, BRIDGE OF DON

The Co-op are currently undertaking a major investment programme in our stores .We are building new convenience stores throughout Scotland as well as refurbishing and refitting existing stores. As part of a review of our trading estate, Scotia Homes mixed use residential development at Dubford was identified as an area where we would like to invest in a brand new, modern, fit for purpose store.

The Co-op is an ethically lead member owned Society that is ingrained into communities throughout Scotland. We support the communities we serve and have just introduced our new membership scheme which is unique amongst Scottish retailers.

The scheme returns 5% of spend on own band products back to members to spend in store. The new membership offer, also gives members an additional 1% off own brand transactions to spend on local community projects.

Since 2013 we have donated £249 million to community projects nationwide.

We consider that building a new store would bring about a number of benefits and that our store would anchor the new local centre, The benefits would include;

- Better choice of food shopping locally reducing the need for customers to travel to carry out top up food shopping. This is particularly beneficial to the elderly and those without access to cars.
- A new store will create additional employment opportunities. A store of the size proposed would employ between 12 full and 14 part time staff.
- Jobs will be created during the construction process.
- The typical investment in a new store of this size is between £500,000 and £1,000,000



Registered Office: Co-operative Group Limited, 1 Angel Square, Manchester, M60 0AG. Reg No 525R. Registered in England and Wales

Unfortunately, despite our willingness to invest in the site at this moment in time the "Busgate" restrictions renders a new Co op store unviable. As you will be aware any new store requires a viable catchment area of potential customers. While the current catchment would appear of offer a projection of 3900 customers, 2200 of these customers will live south of the "Busgate". This will mean the opportunity for these households to access and shop within our new store is severely restricted. This effectively renders any store unviable with the "Busgate" restrictions in place.

It is also worth noting that should the "Busgate" restrictions only be in place during peak morning and evening traffic conditions this would still render a new store unviable. In similar locations 33% of trade takes during these times with a further 17% of trade taking place close to these hours.

Therefore we must regretfully conclude that we are unable to invest at Dubford owing to the "Busgate" restriction. If this restriction were to be removed we consider this to be a great location for a new Co op store which will benefit the entire community and anchor the proposed local centre.

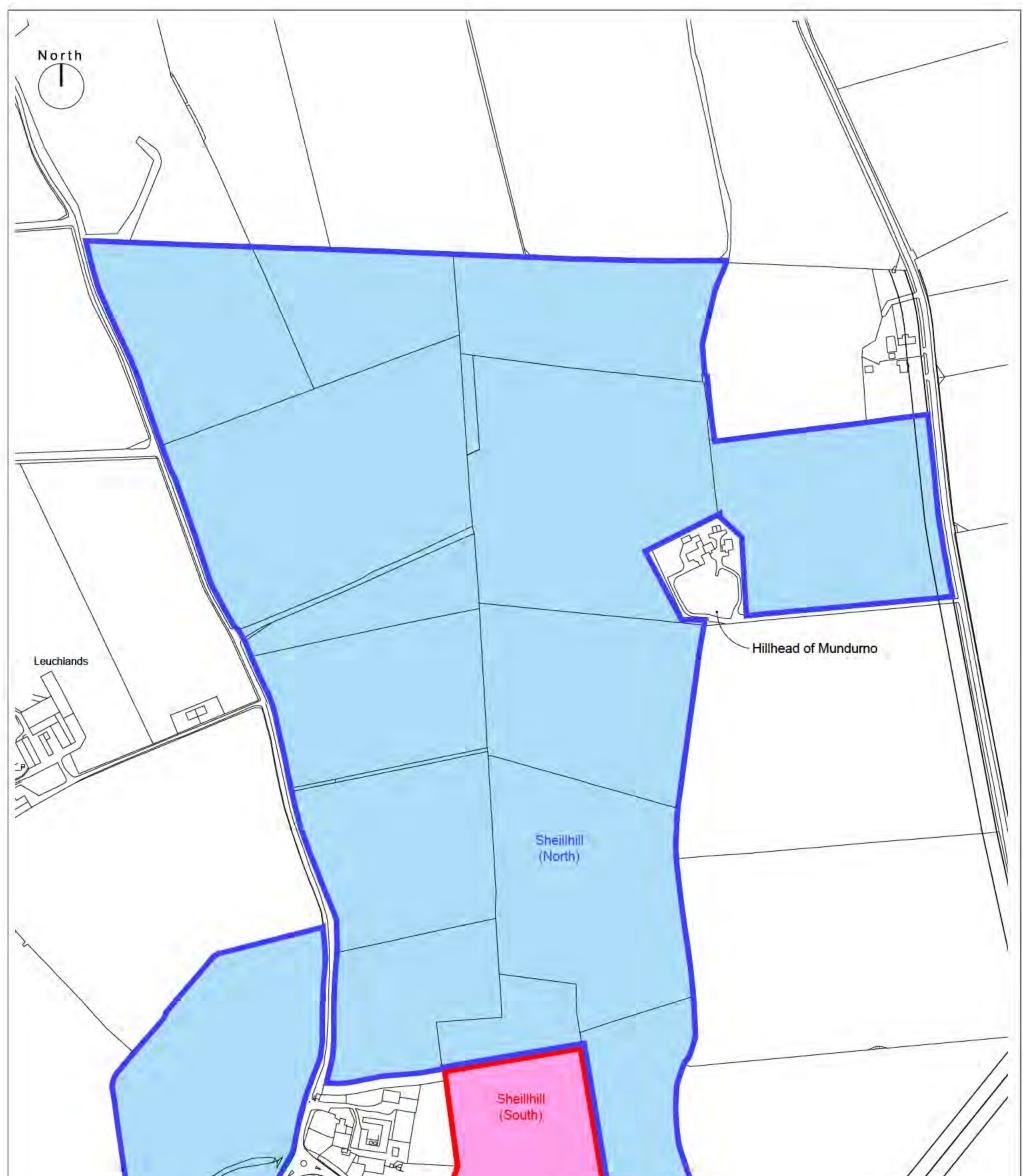
Yours Sincerely

Ian Mason

Acquisitions Manager



Registered Office: Co-operative Group Limited, 1 Angel Square, Manchester, M60 0AG. Reg No 525R. Registered in England and Wales



Shielhill Fam			
SHIELHILL ROAD	Mixed Use Development E Shielhill, Aberdeen	raverg Existing Site & Boundaries Coloured on Coloured Traver JJB Checkel Approved	Date         May 18         Scale         1:4000@A3           Project Nr:         1331         Drawing Nr:         LDP01           Resistion         A         B         Image: Content of the second secon



Revision Date	Project Mixed Use Development Shielhill, Aberdeen	Drawing Existing Site & Boundaries on OS Base & Aerial Image	Date         May 18         Scales         1:4000@A3           Project Nr.         1331         Drawing Nr.         LDP02
	for Scotia Homes Ltd	Drawn JJB Checked Approved	Revision A B



Revision Date	Project Mixed Use Development Shielhill, Aberdeen for Scotia Homes Ltd	Drawing Existing Site & Boundaries on Aerial Image Base Drawn JJB Checked Approved	Date         May 18         Scales         1:4000@A3           Project Nr.         1331         Drawing Nr.         LDP03           Revision         A         B         Image: Control of the second secon



		Pedestriah Link to Dubled Develop	Development
Revision Date	Project Mixed Use Development Shielhill, Aberdeen	Site Layout wth Existing Contours	Date         May 18         Scales         1:1500@A3           Project Nr.         1331         Drawing Nr.         LDP05
	for Scotia Homes Ltd	Drawn JJB Checked Approved	Revision A B



Revision Dat	<ul> <li>Project</li> <li>Mixed Use Development</li> <li>Shielhill, Aberdeen</li> </ul>	Drawing Site Layout	Date         May 18         Scales         1:1500@A3           Project Nr.         1331         Drawing Nr.         LDP06
	for Scotia Homes Ltd	Drawn JJB Checked Approved	Revision A B C D



5.	Site Details	
5.1	What name would you like the site to be known by? (Please note if the site is currently included within the ALDP2017 please use the OP site number)	Shielhill South
5.2	Site Address	Shielhill, Bridge of Don
5.3	Postcode	
5.4	Have you any information for the site on the internet? If so please provide the web address:	No Details: n/a
5.5	Is the site currently being marketed?	No Details: n/a
5.6	Site Location Map (Please include an OS Map with the Boundary of the site clearly marked)	Details: OS location map provided along with this form
5.7	Please provide the National Grid reference of the site.	NJ940131
5.8	What is the current use of the site?	Agricultural, with industrial/haulage yard, concrete batching plant and former sand/gravel quarry in southern part of the site.
5.9	Has there been any previous development on the site? If yes please provide details	Yes Details: Industrial/haulage yard, concrete batching plant, outdoor storage associated with the offshore oil industry and formerly, brickworks and sand/gravel quarry.

6.1	Please indicate the relationship to	Sole owner	
	the Proposer or Person /	Part owner	
	benali of, has with the site.	Option to purchase	
		No legal interest	
6.2	Is the site under option to a developer?	No Details: The site is already owned by Scotia Home	s
		Ltd.	
6.3	Is the proposed site included in the ALDP2017?	No	
		Details: n/a	
6.4	Is the proposed site included in the Aberdeen City Centre	No	
	Masterplan?	Details: n/a	
6.5	Has the site been subject of previous discussions with the	No	
	Council or any agent there of?	Details: n/a	
6.6	Has the site been subject of previous Planning Applications? (Please provide a planning reference)	Yes	
		Details: Planning application reference 121292 for offices, workshop, open storage yard and erection of boundary fence was approved 24 September 2013.	
		Planning application for change of use from minera extraction to open storage was approved in Septen 2007.	
6.7	Has the site been subject of a	Yes	
	previous Bid to a previous LDP? (Please provide the bid reference number)	Details: Included in previous bid for larger area at Shielhill Farm (Development Option B0205)	
6.8	Are there any legal restrictions on	No	
	the title deeds such as rights of way, way leaves etc.	Details: Houses to the east of the site are to retain right of access, but this does not restrict developme of the site itself.	-

6.9	Are there any other legal factors that might prevent or restrict	No	
	development? (e.g. ransom strips / issues with accessing the site etc.)	Details: n/a	

7.	Your Proposal (Please provide as much detail a	s possible on your site proposal)		
7.1	Proposed Use	Housing	x	
		Employment		
		Mixed Use	x	
		Retail	x	
		Other (Please Specify)		
7.2	Do you have a specific occupier in mind for the site?	Yes Details: Residential development to be by Scotia Homes Ltd. Occupiers of com use elements to be established followin	mercial/mixed	
7.3	Site Area (hectares)	5.16 ha		
	Housing			
7.4	Approx. no of units.	100		
7.5	Proposed Mix and Number	1 bed flat 9		
	(Number of Flats / Terraced /	2 bed flat 22		
	Semi-detached / detached etc.)	1 bed house 3		
		2 bed house 16		
		3 bed house 36		
		4 bed house 14		
7.6	Affordable Housing Percentage	25%		
7.7	Affordable Housing Partner	No		
	(Details of any partner	A Carton A Contractor and the		
	organisation, Registered Social Landlord etc.)	Details: Scotia Homes will engage with housing partner following allocation of s		
7.8	Tenure			
	(Details of tenure type, Private	Private sale 75%		
	Rental Sector / private sale /	and the second second second		
	Housing for the elderly etc.)	Housing for social rent 25%		
	Employment			
7.9	Business and Office	m <sup>2</sup>		
7.10	General Industrial	m <sup>2</sup>		
7.11	Storage and distribution	m <sup>2</sup>		
7.12	Other Please specify	m <sup>2</sup>		

7.13	Housing	No of units and type: 100 (see details above)
7.14	Employment	m <sup>2</sup>
7.15	Retail	m <sup>2</sup>
	Retail	
7.16	Approx. floor area	m <sup>2</sup>

	Other (Please Specify examples c leisure and recreation, instit	ould include retailing, tourism, renewable energy, sports, tutions and education.)
7.17	Details of proposal	Commercial floorspace (including retail) – 680m <sup>2</sup> Community facility floorspace – 138m <sup>2</sup>

8.	Engagement and Delivery	
8.1	given the opportunity to influence/partake in the development proposal?	If there has been any community engagement please provide details of the way in which it was carried out and how it has influenced your proposals. If no consultation has yet taken place please detail how you will do so in the future.
		No
		Details: Scotia Homes Ltd has a good track record of community engagement and welcomes any feedback the community may have through the Local Development Plan process. Subject to the site being allocated, full consultation will be carried out with the community when preparing detailed plans for the development of the site, including the use of the Place Standard.
8.2	Will the proposed development	No
	be phased?	Details: The scale of the development proposed makes it appropriate to be delivered in a single phase. However, it is envisaged that land to the north, in respect of which a separate bid has been made, could provide for future phases of the same development, with one masterplan prepared for the two sites.
8.3	Expected development start post adoption of the plan in 2022	0-5
8.4	Expected development completion	6-10
8.5	Is finance in place and if so what form? (Secured Loan, Grant Funding etc.)	Yes Details: Scotia Homes has a rolling bank facility to fund the development.

8.6	Are there any other issues with the delivery of the site that we	No	
	should be made aware of? (These should include any issues which may prevent or impact on the deliverability of the site.)	Details: n/a	

9.	Sustainable Development and De	esign		
9.1	Council has produced a Sustaina principles of sustainable siting an	stainable siting and design to your site? Th ability Checklist which provides guidance or nd design and other issues which can be fo e provide the following information:	n the	
	Orientation			
9.2	Exposure:- (does the site currently have)	Little shelter from northerly winds Some shelter from northerly winds		
9.3	Aspect:- (is the site mainly)	Good shelter from northerly winds North facing East or west facing South, south west or south east facing	x	
9.4	Slope:- (do any parts of the site have a gradient greater than 1 in 12?)	Yes If yes approx. what area (hectares or %) No	x 12%	
	Flooding & Drainage			
9.5	Flooding (is any part of the site at risk of flooding or has it previous flooded, if so provide detail You	Yes (If yes please use the SEPA flood maps to determine the risk)		
	can view the SEPA flood maps at http://map.sepa.org.uk/floodmap/	Little or No Risk Low to Medium Risk		
	map.htm)	Medium to High Risk		
		If yes approx. what area (hectares or %)		
		No	x	
9.6	Has a flooding strategy been developed for the site?	No Details: n/a		
9.7	Have discussions been had with the Council's flooding team?	No Details: n/a		
9.8	Have discussion been had with Scottish Water?	Yes Details: Assessment of the site during preparation of the extant ALDP 2017 confirms that there are no constraints to physical infrastructure capacity in this location. Scottish Water are currently assessing the submitted Pre-Development Enquiry (PDE) to determine the network requirements in order to service the demands on the site		

9.9	Is there waste water capacity for the proposed development? http://www.scottishwater.co.uk/b u siness/Connections/Connecting- your-property/Asset-Capacity- Search)?	Yes Details: Assessment of the site during preparation of the extant ALDP 2017 confirms that there are no constraints to physical infrastructure capacity in this location. Further studies required by Scottish Water to determine the waste water capacity within the Nigg PFI WwTW. Any mitigation works deemed necessary will be delivered by the developer and / or Scottish Water.
9.10	Is there water capacity for the proposed development? http://www.scottishwater.co.uk/b u siness/Connections/Connecting- your-property/Asset-Capacity- Search)?	Yes Details: Assessment of the site during preparation of the extant ALDP 2017 confirms that there are no constraints to physical infrastructure capacity in this location. Further studies required by Scottish Water to determine the water capacity within the Mannofield WTW. Any mitigation works deemed necessary will be delivered by the developer and / or Scottish Water.

	Land Use, Built and Cultural Heri	tage	
9.11	Built and Cultural Heritage (would the development of the	Significant loss or disturbance	
	site lead to the loss or disturbance of archaeological sites or vernacular or listed	Some potential loss or disturbance	
	buildings?)	No loss or disturbance	x
9.12	Natural conservation (would the development of the	Significant loss or disturbance	
	site lead to the loss or disturbance of wildlife habitats or		
	species?)	No loss or disturbance	x
9.13	Landscape features (would the development of the	Significant loss or disturbance	
	site lead to the loss or disturbance of linear and group	Some potential loss or disturbance	
	features of woods, tree belts, hedges and stone walls?)	No loss or disturbance	x
9.14	Landscape fit (would the development be	Significant intrusion	
	intrusive into the surrounding landscape?)	Slight intrusion	x
		No intrusion	
9.15	Relationship to existing settlements	Unrelated (essentially a new settlement)	
	(how well related will the development be to existing	Partially related	
	settlements?)	Well related to existing settlement	×
9.16	Land use mix (will the development contribute	No contribution	
	to a balance of land uses, or provide the impetus for attracting		
	new facilities?)	Significant contribution	x
9.17	Contamination (are there any contamination or	Significant contamination or tipping present	
	waste tipping issues with the site?)	Some potential contamination or tipping present	x
		No contamination or tipping present	

Will the site impact on any water courses?	No	
	Details: The Site Opportunities and Constraints drawing which has been prepared by Barton Wilmore shows that the Burn of Mundurno runs along the southern boundary of the site. The proposed SUDS and drainage measures will ensure that this burn will not be adversely affected by the development. The constraints drawing shows that no other watercourses would be affected by the development.	
Does the development site contain carbon-rich soils or peatland? http://www.snh.gov.uk/planning- and-development/advice-for- planners-and-developers/soils- and-development/cpp/	No Details: n/a	
Is the development site within the airport safety exclusion zone?	No Details: n/a	
Is the development site within the airport 57dB LAeq noise contours?	No Details: n/a	
Land use conflict (would the development conflict with adjoining land uses or have	Significant conflict	
	Some potential conflict	
any an quality of holde looded : )	No conflict	x
If there are significant conflicts, what mitigation measures are proposed?	Details: n/a	
Transport and Accessibility		
Has contact been made with the Council's transport team?	No Details: n/a	
	courses? Does the development site contain carbon-rich soils or peatland? http://www.snh.gov.uk/planning- and-development/advice-for- planners-and-developers/soils- and-development/cpp/ Is the development site within the airport safety exclusion zone? Is the development site within the airport 57dB LAeq noise contours? Land use conflict (would the development conflict with adjoining land uses or have any air quality or noise issues?) If there are significant conflicts, what mitigation measures are proposed? Transport and Accessibility Has contact been made with the	courses?Details: The Site Opportunities and Constraints drawing which has been prepared by Barton Wilmore shows that the Burn of Mundurno runs along the southern boundary of the site. The proposed SUDS and drainage measures will ensure that this burn will not be adversely affected by the development. The constraints drawing shows that no other watercourses would be affected by the development. The constraints drawing shows that no other watercourses would be affected by the development. The constraints drawing shows that no other watercourses would be affected by the development.Does the development site contain carbon-rich soils or peatland? nd-development/advice-for- planners-and-developers/soils- and-development/cpp/No Details: n/aIs the development site within the airport safety exclusion zone?No Details: n/aIs the development site within the airport 57dB LAeq noise contours?No Details: n/aLand use conflict (would the development conflict with adjoining land uses or have any air quality or noise issues?)Significant conflict Some potential conflictIf there are significant conflicts, what mitigation measures are proposed?Details: n/aIf there are significant conflicts, what mitigation measures are proposed?Details: n/aHas contact been made with the Council's transport team?No

9.25	Is access required onto a Trunk road and if so has contact been made with Transport Scotland?	No Details: n/a			
9.26	Accessibility (is the site currently accessible to		Bus Route	Rail Station	Major Road
	bus, rail, or major road network?)	More than 800m		X	
		Between 400-800m			1.0
		Within 400m	X		X
9.27	Proximity to services and facilities		400m	400- 800m	>800m
	(How close are any of the	Community facilities		1	X
	following?)	Local shops		Х	1
		Sports facilities		1	X
		Public transport	x	101	1
		Primary schools		-	x
9.28 Footpath and cycle connections (are there any existing direct footpath and cycle connections to community and recreation facilities or employment? Give the Core Path number if core path is present https://www.aberdeencity.gov.uk/ services/environment/core- paths- plan )		No available connection Limited range of connection The indicative layout with the bid includes pedestrian and cycle which will provide accone network of green spat neighbourhood centro the commercial centro formed at the norther ongoing Scotia devel Dubford (Planning App P160630).	plan submitt details of connections cess to the ces and the e, as well as e which will n edge of the opment at oplication Re	to be e	x
		Good range of connec	CUOIIS		

Proximity to employment opportunities	None			
(are there any existing	Limited			
employment opportunities within 1.6km for people using or living in the development you propose?)	Significant		x	
Infrastructure				
Physical Infrastructure (does the site have connections	Electricity		x	
to the following utilities?)	Gas		x	
Does the development have access to high speed broadband?		attache	ed Broadband Av	vailability
Does the development include a Heat Network/District Heating Scheme?				
How is the development proposing to satisfy the Councils Low and Zero Carbon Policy?				
Are there any further physical or service infrastructure issues affecting the site?	No Details: Assessment of the site during preparation of the extant ALDP 2017 confirms that there are no constraints to infrastructure capacity in this location.		re no	
Public open space				
Will the site provide the required level of open space as per the current LDP (Please provide details of your calculations)				
	Accommodation Type 1 Bed Flat 2 Bed Flat 1 Bed House 2 Bed House 3 Bed House 4 Bed House	No. 9 22 3 16 36 14	Pop. Eq. Factor 1.3 1.9 1.3 1.9 2.6 2.9	Pop. Eq. 11.7 41.8 3.9 30.4 93.6 40.6
	<ul> <li>(are there any existing employment opportunities within 1.6km for people using or living in the development you propose?)</li> <li>Infrastructure</li> <li>Physical Infrastructure (does the site have connections to the following utilities?)</li> <li>Does the development have access to high speed broadband?</li> <li>Does the development include a Heat Network/District Heating Scheme?</li> <li>How is the development proposing to satisfy the Councils Low and Zero Carbon Policy?</li> <li>Are there any further physical or service infrastructure issues affecting the site?</li> <li>Public open space</li> <li>Will the site provide the required level of open space as per the current LDP (Please provide</li> </ul>	(are there any existing employment opportunities within 1.6km for people using or living in the development you propose?)LimitedSignificantSignificantInfrastructurePhysical Infrastructure (does the site have connections to the following utilities?)ElectricityDoes the development have access to high speed broadband?Yes Details: Please see Checker.Does the development include a Heat Network/District Heating Scheme?No Details: n/aHow is the development proposing to satisfy the Councils Low and Zero Carbon Policy?Details: A combinati heat pumps will be u requirements.Are there any further physical or service infrastructure issues affecting the site?No Details: Assessment the extant ALDP 20 constraints to infrastPublic open spaceYes Details 0.73ha of op exceeds that required guidance.Will the site provide the required etails of your calculations)Yes Details 0.73ha of op exceeds that required guidance.Accommodation Type 1 Bed Flat 2 Bed House 2 Bed HouseAccommodation Type	(are there any existing employment opportunities within 1.6km for people using or living in the development you propose?)LimitedInfrastructureSignificantPhysical Infrastructure (does the site have connections to the following utilities?)ElectricityDoes the development have access to high speed broadband?Yes Details: Please see attache Checker.Does the development include a Heat Network/District Heating Scheme?NoHow is the development proposing to satisfy the Councils Low and Zero Carbon Policy?Details: A combination of p heat pumps will be used to requirements.Are there any further physical or service infrastructure issues affecting the site?NoPublic open spaceVes Details: 0.73ha of open space exceeds that required by th guidance.Will the site provide the required details of your calculations)Yes Details: 0.73ha of open space a 2 Bed HauseWill the site provide the required details of your calculations)Yes Details: 0.73ha of open space a 2 Bed Hause	(are there any existing employment opportunities within 1.6km for people using or living in the development you propose?)       Limited         Infrastructure       Significant       X         Infrastructure       Electricity       X         (does the site have connections to the following utilities?)       Electricity       X         Does the development have access to high speed broadband?       Yes         Does the development include a Heat Network/District Heating Scheme?       No         How is the development proposing to satisfy the Councils Low and Zero Carbon Policy?       Details: A combination of photovoltaics and heat pumps will be used to satisfy the policy requirements.         Are there any further physical or service infrastructure issues affecting the site?       No         Public open space       Ves         Will the site provide the required evel of open space as per the current LDP (Please provide details of your calculations)       Yes         Public open space       Details: 0.73ha of open space will be provide exceeds that required by the Council's supp guidance.         Accommodation Type       No.       Pop. Eq. Factor 1 Bed Flat       9       1.3         2 Bed House       1.3       2 Bed House       1.9       1.3

		Enhance the Network	х
	development have on the Green Space Network?	No impact on the Network	
		Negatively impact the Network	
		Please see assessment of proposal in r Green Space Network in paper apart.	elation to

10.	Education	
10.1	Have discussions been had with the Council's Education Department?	No Details: n/a
10.2	Is there currently education capacity for the proposed development? <u>https://www.aberdeencity.gov.uk/</u> <u>services/education-and-</u> <u>childcare/schools-and-</u> <u>education/schools-pupil-roll-</u> <u>forecasts</u>	Yes Details: There is available capacity at Oldmachar Academy to accommodate the development. Whilst it is noted that the 2015 School Roll Forecasts project Greenbrae Primary to be over capacity at the time of adoption of the next ALDP, it is anticipated that this can be addressed through developer contributions. In the longer term, should the site to the north also be allocated then it could accommodate a new primary school.

11.	Community benefits	
	education, leisure and community and open spaces. Include eleme developer contributions from the	new community facilities (such as local shops, health, facilities), affordable housing, green transport links ents which you anticipate may be required as development. (Please note, specific contributions will buncil on the basis of the proposal.)
	Does the development proposal give any benefits to the community? If so what benefits does the development bring, and how would they likely be delivered?	Yes Details: Development of the site will bring significant community benefits with the provision of a new community hall and garden, new commercial facilities, improved pedestrian and cycle connections, and affordable housing contributions.

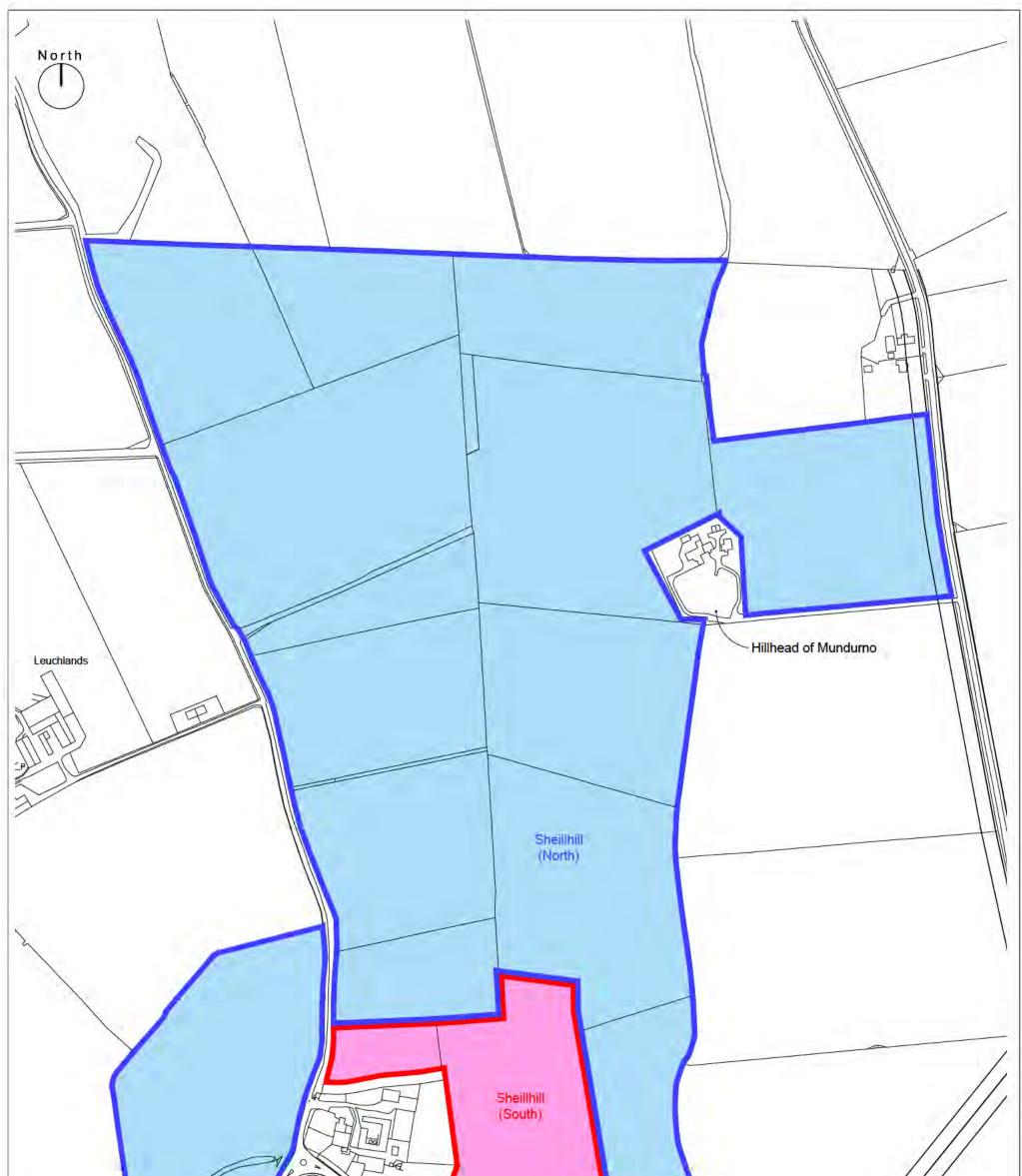
12.	Masterplan Development Framework	
12.1	If you have prepared a framework or masterplan showing a possible layout for the site, please include it with this form.	Yes Details: A masterplan for development of the site is attached, along with a plan showing how this could also be developed as part of a larger development
		incorporating land to the north whilst not being reliant upon that.

#### 13. Additional attachments

No site is going to be perfect and the checklist above will inevitably raise some potential negative impacts from any development. Where negative impacts are identified, please provide details of their nature and extent and of any mitigation that may be undertaken. Listed below are examples of further information that may be included in your submission;

		Included	Not Applicable
13.1	Contamination Report	X	
13.2	Flood Risk Assessment	X	
13.3	Drainage Impact Assessment	X	
13.4	Habitat/Biodiversity Assessment		X
13.5	Landscape Assessment		х
13.6	Transport Assessment	X	10
13.7	Other as applicable (e.g. trees, noise, dust, smell, retail impact assessment etc. please state)	Broadband Availability Checker	

14.	Development Viability		
	information provided above, and	I confirm that I consider the site to be viable as per the details provided above.	x
		eadline viability	



Shielhill Farm	A		
HIELHILL ROAD	Here Revelopment Shielhill, Aberdeen for Scotia Homes Ltd	Drawing Existing Site & Boundaries Coloured on OS Base Drawn JJB Checked Approved	Date         May 18         Scale:         1:4000@A3           Project Nr:         1331         Drawing Nr:         LDP01           Resider         1         1         1

#### **BT BROADBAND AVAILABILITY CHECKER**

For Postcode AB23 8BJ

ADSL Products	Downstream Line Rate(Mbps)	Upstream Line Rate(Mbps)	Downstream Range (Mbps)	Availability Date
WBC ADSL 2+	Up to 4		2.5 to 6.5	Available
ADSL Max	Up to 3		2 to 6	Available
WBC Fixed Rate	1			Available
Fixed Rate	1			Available
Other Offerings				Availability Date
ADSL Multicast				Available

Postcode only checks will not return any result for fibre services (FTTP, FTTC:VDSL and G.fast).

For all ADSL services, the stable line rate will be determined during the first 10 days of service usage.

Throughput/download speeds will be less than line rates and can be affected by a number of factors within and external to BT's network, Communication Providers' networks and within customer premises.

The Stop Sale date for Datastream is from 30-Jun-2012; the Formal Retirement date for Datastream is from 30-Jun-2014. The Stop Sale date for IPstream is from 31-Oct-2012; the Formal Retirement date for IPstream is from 30-Jun-2014.

Please note that postcode and address check results are indicative only. Most accurate results can be obtained from a telephone number, NAD, UPRN or Access Line ID (ALID) check.

Note: If you decide to place an order for a WBC fibre product, an appointment may be required for an engineer to visit the end user's premises to supply the service.

Thank you for your interest.

# SHIELHILL (SOUTH) BRIDGE OF DON

# LDP SITE BID REPORT FOR SCOTIA HOMES



LOCATION

BRIDGE OF DON, ABERDEEN

# SCOTIA

#### CREATING GREAT PLACES TO LIVE

Created by:



Michael Gilmour Associates





3.8

12

#### Contents

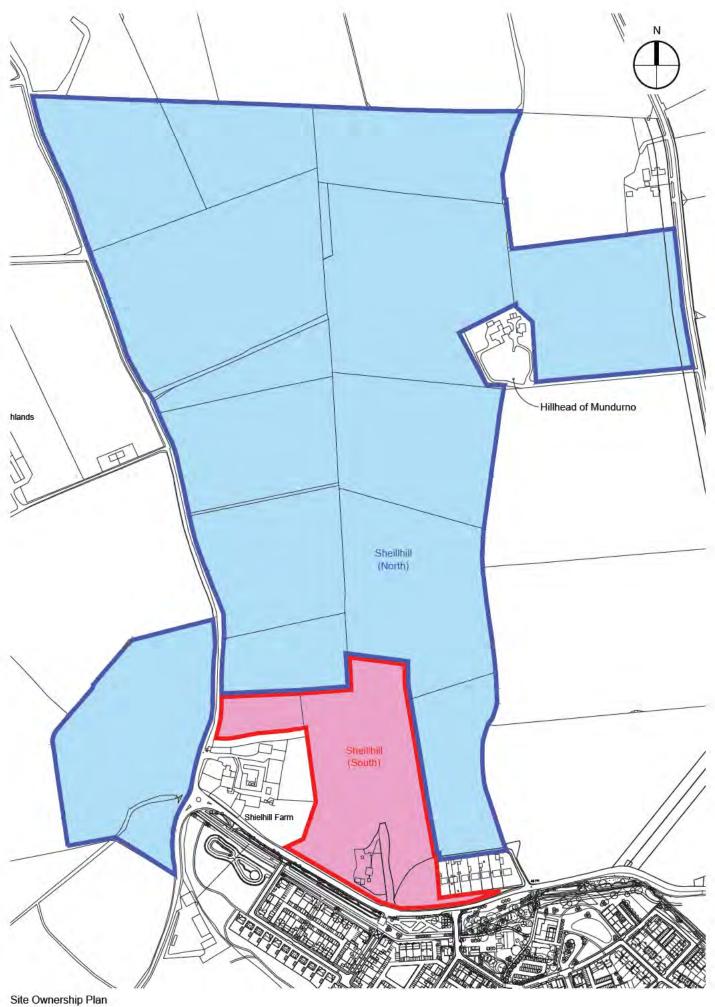
- 1 Introduction
- 2 Vision
- 3 Planning Context
- 4 Site Assessment
- 5 Justification for Allocation
- 6 Technical Deliverability
- 7 Appendix 1: Housing Demand
- 8 Appendix 2: Place Standard

### 1. Introduction

Our client, Scotia Homes Ltd, submits land in their ownership at Shielhill Farm for allocation in the emerging Aberdeen Local Development Plan (ALDP) for a mixed use residential development incorporating a neighborhood centre. Details of the site and an outline of the proposed development are set out in the Pre-MIR Bid form, while this paper provides further background and information in terms of the wider policy context that supports the allocation of the site.



Aerial Photograph showing Site Context & Completed Dubford Development to the South



### 2. Vision

### Our vision for Shielhill is shown opposite and includes a residential development incorporating a neighbourhood centre.

The proposed development at Shielhill South is an extension of Scotia Homes' existing and successful development at Dubford.

The main vehicular & pedestrian entrance to the site is located directly off the B997, with traffic calming measures proposed either side of the entrance and a change in the surfacing.

The surfacing at the proposed entrance extends further into the site, forming part of a civic square with commercial premises at the ground floor and apartments above.

Pedestrian linkages to Dubford will be formed and enhanced to provide clear and direct routes to the proposed new civic square and commercial premises.

A proposed main street will lead off the square to a central park providing conveniently and centrally located open space. This main street will continue northwards connecting to further residential streets and future connections to the larger surrounding area of Shielhill. All of the streets within the proposed development will adopt the principles of "Designing Streets".

The main street is designed as an inviting tree lined boulevard, with development sufficiently located off the road to allow planting to front gardens as well as a large pedestrian footpath either side. Adjacent to the open space the street is broken with a central island, which is intended to provide interest as well as traffic calming and safer crossing to the open space.

Subsidiary streets feed off the main street, creating a pattern of efficient 'blocks' of housing. The housing blocks are generally serviced by internal lanes which provide additional access to back gardens, parking areas and services. The lanes and housing blocks are further broken down and accessed by pedestrian footpath links, providing increased permeability and encouraging walking. The proposed layout indicates a mixture of terraces, apartments, tenement flats, detached and semi-detached houses. The proposed development would also include a mixture of tenures.

The proposals include a community building and gardens, adjacent to the commercial area and civic square, making it accessible to the occupants of Shielhill South as well as the larger area of Dubford. The provision of a community building and gardens is intended to instill a sense of place and belonging.



Concept Masterplan

## 3. Planning Context

In considering this bid it should be noted that our client also owns adjacent land to the north of this site, and a separate response seeks the allocation of that land, in combination with this site for a residential development incorporating a primary school, together with associated landscaping and public open space. Whilst two separate submissions have been made, as can be seen for the plans included in the bid for the larger, combined site, our client is keen to masterplan the entire area in order to deliver a high quality and sustainable development that benefits both the place and the people who will live there. As such, the indicative layout plans which accompany this submission show how linkages can be made to the land to the north. However, it should be stressed that the site to which this bid relates is capable of implementation in its own right and is not reliant in any way on the development of the adjacent land.

Currently, the land to which this bid relates is occupied by a concrete mixing plant, while part is let to a local logistics company for use as a yard, lorry park and workshop. Both of these are short term lets however, the last of which is due to end by the time the emerging ALDP is adopted, with a sustainable long-term use for the site sought for after that. At the same time, and although this is brownfield land, the site forms part of the Green Belt and the Green Space Network, the protection and enhancement of which underpin the proposals set out in this bid. It is not however covered by the Scotstown Moor/Perwinnes Moss Local Nature Conservation Area or subject to any other special protections or constraints.

It should also be noted that our client is currently taking forward development on land immediately to the south at Dubford (OP10 in the extant ALDP (2017)), with this on target to deliver 550 units by 2021. This demonstrates our client's commitment and ability to deliver high quality development in this area, for which there is a clear demand.

Against this background, our client is keen to see the land to which this bid relates developed in a way that complements the Dubford development to the south, either on its own or as Phase 1 of a wider residential led development on both this site and the land to the north. In this regard, there are a number of points of particular pertinence that should be taken into account as follows:

 In terms of future housing growth, the Main Issues Report (MIR) for the review of the Strategic Development Plan (SDP) points to the need to anticipate high levels of growth and an increase in the housing land supply target, fuelled by economic recovery. That being the case, there will be a requirement for additional housing land throughout the SDP area. The MIR also recognises that both greenfield and brownfield allocations will be required for this, but expects councils to prioritise brownfield sites and the currently 'constrained' supply before making any new greenfield allocations. The allocation of this site for residential development would be in line with that expectation. Further information on the regional and national policy context, and the emphasis it places on identifying additional housing land, is provided in Appendix 1.

- Our client appreciates that there are potential conflicts between the site's current uses and residential development to the south, in particular in terms of the visual appearance of the site as it is at present. And our client is concerned that, should they seek to re-let the site when the current leases expire, this will do nothing to improve on the existing situation (not least because the current economic climate means there is a high risk of the site remaining unoccupied for a significant period of time before it is re-let). However, these issues can be addressed by allocation of the site for redevelopment in a way that offers the best possible fit with both neighbouring land uses and the surrounding landscape, as is proposed in terms of this bid. That is particularly so in terms of the area of land formerly used for quarrying, where the proposed development would contribute to the regeneration of the area in both natural and built environment terms.
- Similarly, the changing nature of the surrounding area invites a review of the Green Belt boundary to ensure that this is still relevant and effective (see page 12 on the purpose of the Green Belt boundary in this regard). Perhaps most notable in this context is the development of the Aberdeen Western Peripheral Route (AWPR) just a little to the north of the site, which will create a new, clear and robust boundary between development at Bridge of Don and settlements to the north, such that having the Green Belt boundary to the south of this would seem to be somewhat arbitrary. More detail on the Green Belt status is provided below.
- At the same time, our client is conscious that there are currently issues with traffic on Shielhill Road (which separates Shiehill Farm from the Dubford development to the south) travelling at speeds in excess of 40mph, and there is scope for development to the north of the road to provide traffic calming measures to address this. For example, a minor realignment of the road combined with the introduction of a shared surface, as shown on the indicative plan submitted with this bid, would have a significant benefit.
- Finally, in terms of housing land in this area, it should be noted that the Chingmere site to the south of Shielhill Road, which was expected to provide 99 houses here, does not seem to be deliverable. Planning application reference 131851 for that development has been pending determination since December 2013 and, having been referred to the Planning Development Management Committee in March 2018 with a recommendation for refusal, was then withdrawn from the agenda following issues with the developers being unable to demonstrate that they controlled the land required to provide associated path and road links. Given the ongoing frustrations with the delivery of that site, there is now a need to identify alternative land in this area for development.



Aerial Photograph showing site extents

### 4. Site Assessment

During preparation of the extant ALDP, this site was promoted together with the land to the north for a combined residential development of 1,000 homes plus a neighborhood centre and primary school (bid reference 0205). While the Council did not consider that bid desirable at the time, their assessment of it identified a number of points in favour of an allocation being made here at some point in the future.

In particular, the Council's assessment of that bid confirmed that allocation of the site for residential led development would be positive (and scored very highly) in terms of:

- Aspect and slope, as the site is south/south east facing with fairly gentle slopes;
- Flood risk and drainage, there being no identified flood risk or drainage issues;
- Natural conservation, the site being comprised of improved grassland, arable land and horticulture, and largely devoid of any woodland, tree cover or natural habitat;
- Landscape features, there being few landscape features on the site that might be negatively affected by development;
- Land use mix and proximity of employment opportunities, as the site is close to industrial areas (Denmore Industrial Estate and the Core, Murcar are both within 1.6km of the site);
- Land use conflict, as residential development of the site is unlikely to cause any conflict issues; and
- Physical infrastructure capacity, there being no known physical infrastructure constraints which would restrict development of the site.

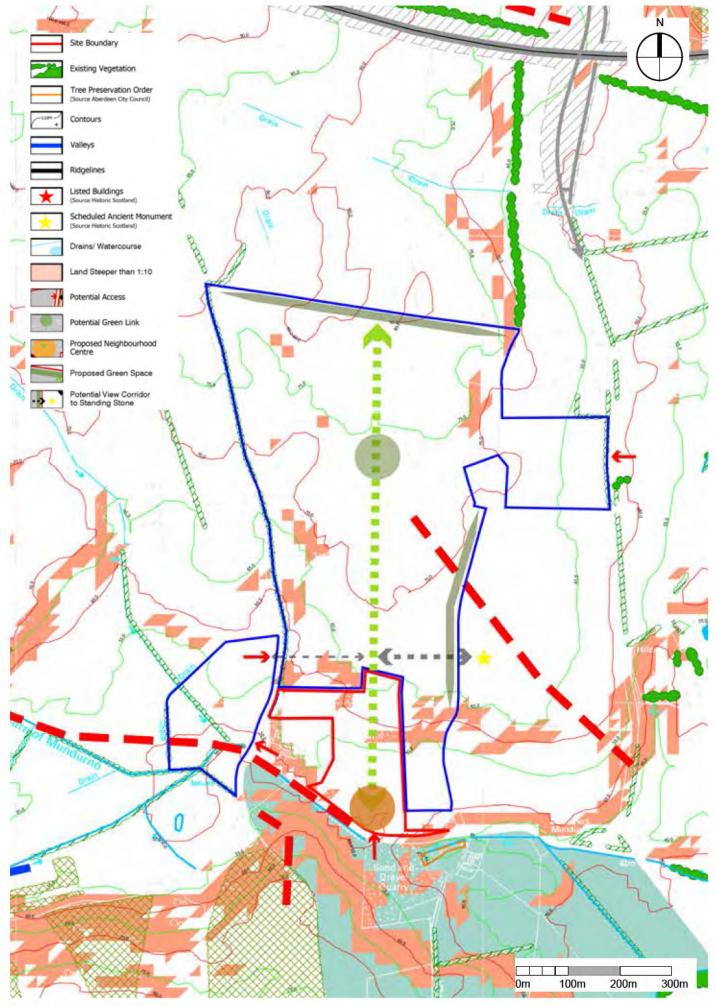
However, the larger combined site was not favoured for inclusion in the ALDP at that time due to concerns about its role as a green space buffer between the Bridge of Don and Potterton, the extent to which development here would contribute to urban sprawl, the distance from the existing settlement and facilities there, and traffic constraints at the Bridge of Don.

In addition, there were lesser concerns about educational capacity, potential areas of contamination, the existence of a Sites and Monuments Record feature in the vicinity of the site (albeit not on the site itself), and exposure (although it was recognised that this is mitigated by the site's southerly slope).

More generally, there was not seen to be a need to allocate a site of the scale proposed at that time in addition to other allocations already made at Dubford and Bridge of Don.

The planning authority's views in this regard were supported by the Reporter during Examination of the ALDP insofar as he considered the site's Green Belt status to be justified at that time and, while acknowledging that releases of Green Belt land are sometimes required, did not consider there to be scope to do so then. However, although concluding that the combined site should not be allocated in the current ALDP, he did recognise that there were potential merits of development at Shielhill Farm in the longer term.

In respect of those longer term merits, and looking at each of the concerns raised by the Council previously in turn, it is submitted that changes in both the policy landscape and in terms of built development on the ground mean that this smaller site should now be assessed positively for allocation in the emerging ALDP as set out below.



Constraints and Opportunities Plan

Green Belt and Green Space status, including role as green space buffer between the Bridge of Don and Potterton and extent to which development of the site would contribute to urban sprawl - Scottish Planning Policy 2014 (SPP) sets out a number of reasons why a green belt may be designated, these being to:

- direct development to the most appropriate locations and support regeneration;
- protect and enhance the character, landscape setting and identity of the settlement; and
- protect and provide access to open space.

These policy principles are reflected in the extant ALDP, which states that:

"The aim of the Green Belt is to maintain the distinct identity of Aberdeen and the communities within and around the city, by defining their physical boundaries clearly. Safeguarding the Green Belt helps to avoid coalescence of settlements and sprawling development on the edge of the city, maintaining Aberdeen's landscape setting and providing access to open space."

In this instance, it is submitted that the continued designation of this site as Green Belt does little or nothing to help achieve these objectives: the site provides no public access to open space; the development of the AWPR to the north provides a far more obvious, less arbitrary, and more robust line of separation between development at Bridge of Don and settlements to the north than the current Green Belt boundary does; and retaining the site as Green Belt does nothing to support regeneration. Conversely, removing the site from the Green Belt and allocating it for high quality development with appropriate landscaping will contribute a lot more towards Aberdeen's landscape setting than the current designation does.

**Green Space Network** - that part of the network which covers the site is identified as linkage greenspace, the value of which is in providing links between other green spaces rather than necessarily providing a valuable green space it is own right (which, given the site's current use, it could never do). Against this background, the indicative layout plan submitted with the bid shows how residential development of the site would increase the quality greenspace provision, providing improved green corridors through the site notwithstanding its removal from the Green Space Network as a whole.

Likewise, it is submitted that this site is of limited landscape value, and does little or nothing to contribute to the Green Belt or Green Space Network designations in this regard, with the potential for this contribution to be increased if the site is redeveloped. Indeed, the Council concurred with this view when granting planning permission for offices and a workshop, open storage yard and the erection of a boundary fence on the site in January 2013 (application reference P121292), the committee report for which expressly states that:

"The site is already considerably degraded, so that it does not represent a landscape asset or feature of significant value in terms of natural heritage. It does not currently contribute positively to the strategic function of the green belt or green space network...."

This view was then re-iterated during preparation of the current ALDP, when the Council expressly referred to the site as being largely devoid of any woodland, tree cover or natural habitat, such that it should be considered to make a limited contribution to the site's green space value in this regard.

Given the Council's own recognition that the site does not contribute to either the Green Belt or Green Space Network, it is submitted that there is no justification for it being retained as such in the emerging ALDP, and that re-zoning the site to allow for its redevelopment in a way that will significantly improve both its ecological and landscape value as proposed in terms of this bid is the far better option.

#### Relationship to the existing settlement and proximity to

**facilities** - when assessing the site's relationship to the existing settlement and proximity to facilities during the last ALDP review, the Council did not seem to take development at Dubford into account. They did however take this into account when assessing bids for other sites in the area. For example, in assessing the nearby site at Shielhill (Bid B0206), the Council expressly commented that concerns about proximity to the existing settlement and facilities would be addressed through completion of the Dubford development, with the local shopping, health and recreation facilities that this will provide.

Given that the Dubford site is currently in the process of being developed out, and the proximity of this site to that development, there should be no question about the extent to which development on this site would also be well connected to existing settlements and facilities.

Similarly, in terms of public transport, the new x40 bus route now goes into the Dubford development, with the nearest bus stop being approximately 50m from the site. It is also likely that, should this site be allocated, the increased population will mean that additional bus services would be provided to meet the growing demand in future.



View from the Southern Boundary



Existing Concrete Plant / Quarry Entrance



Shielhill Road



View from the North West Boundary



Scotia Homes existing Dubford Development



View of B999 looking south

- Traffic constraints at the Bridge of Don while this was said to be an issue at the time of the preparation of the current ALDP, it was also accepted that this would be addressed when the AWPR opens. Consequently, there is no reason to think this will be an issue that would prevent the allocation of the site in the emerging ALDP.
- Educational capacity while this may have been a concern previously, the 2015 school roll forecasts indicate that there will be capacity at Oldmachar Academy until at least 2023 and, while it is recognised that Greenbrae Primary is forecast to exceed capacity in this timeframe, it is anticipated that this can be dealt with by way of developer contributions.
- Potential areas of contamination the site is a former Sand and Gravel Quarry from the 1950s through to present day. Extraction of materials from the quarry has since ceased however its remains in operation as an aggregate mixing facility and also operates as a base for a haulage company. From visual inspection the area does not suggest that it has been infilled.
- There is a small eastern section of the site which is undeveloped and in agricultural use since sometime before the 1870s until the present time.
- In view of the foregoing it will be necessary to undertake
  a detailed quantitative assessment of potential risks to the
  water environment and potential ground gas risk. Should
  any environmental risks be highlighted as part of the detailed
  quantitative assessment these shall be remediated in full such
  that the site would not be adversely impacted but rather fully
  regenerated following it former brownfield quarrying activities.
- Sites and Monuments Record feature in the vicinity of the site - although the assessment of the site during the preparation of the ALDP 2017 identifies elements of the historic environment in the vicinity of the site, it should be noted that there are none within the site itself. The nearest feature is approximately 50m away from the site boundary and, as shown on the indicative layout plan, will be screened by landscaping from any development on this site.

**Exposure** – again, although this was noted in the assessment of the site during the preparation of the ALDP 2017, it was recognised that it is mitigated by the site's southerly slope and, as such, is not considered to be a significant issue.

In addition to the points above, the following sets out further justification for the allocation of the site in the emerging ALDP:


- Brownfield land perhaps most importantly, it should be recognised that a substantial part of this site is brownfield land for which, given the lack of demand for industrial units in the current economic climate and that the existing use is incongruous to this area, an alternative suitable use requires to be found when the current leases expire. Notably, while part of the site was historically a quarry, no extraction works have been carried out for many years, with the cement plant that is on the site working with materials that are brought onto the site. As such, there is no locational need for the operations which are taking place on the site at present to remain here in the longer term.
- Energetica corridor in addition, account needs to be taken of the site's location within the Energetica corridor, which:

"...provides opportunities to invest in business facilities, leisure and housing with unique place-making planning guidance that will deliver energy efficient, high quality housing and communities among the best in the world. It is an integral part of Aberdeen City and Shire's work to strengthen its position as a global energy hub, building on the region's rich oil and gas heritage with opportunities for carbon capture and storage, hydrogen, onshore and offshore renewable energy."

At the same time, there is a focus on developing land within the corridor for complementary uses, including residential, to create a more balanced 'lifestyle' proposition.

For that part of the corridor which is located in Aberdeen City, specific criteria which any such developments are expected to demonstrate are set out in the Council's Supplementary Guidance: Energetica (SG), in terms of which there is a strong emphasis on sustainability - economic, social and environmental. In this regard, the contribution that the proposed development would make to improving road safety on Shielhill Road needs to be given weight, as does the extent to which the proposed allocation would allow the sustainable re-development of a brownfield site, both of which are demonstrative of the sustainability of the proposal. As such, it is submitted that this site should be allocated for a mixed use residential development incorporating a neighborhood centre for the reasons outlined above. At the same time, it is further submitted that:

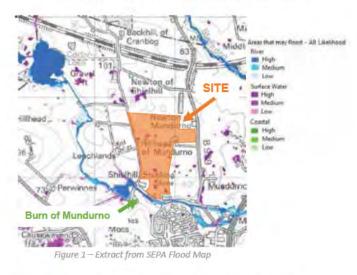
- Allocating the site as proposed in terms of this bid would enable a well-planned redevelopment of the site in accordance with the six essential qualities of successful placemaking, in particular to the extent that it would be:
  - Distinctive in terms of, for example, responding to the site's context, being well-planned, and complementing the existing Dubford development;
  - Welcoming by employing well-considered use of materials, and creating both an attractive entrance from Shielhill Road and active street frontages within the development itself;
  - Safe and pleasant being designed with pedestrian movement as a priority, with natural surveillance and high quality public spaces, as well as not being at risk of flooding or increasing flood risk elsewhere. Of particular note in this regard is the emphasis on traffic calming measures at the southern gateway to reduce traffic speeds along Shielhill Road;
  - Easy to get to/move around being well connected by sustainable modes of transport (see page 12 above regarding connectivity);
  - Adaptable with a mix of building tenures, densities and typologies, including the provision of affordable housing, commercial units and community spaces (hall and garden);
  - Resource efficient through the use of low or zero carbon generating technologies, efficient use of infrastructure and provision of a mix of uses reducing the need to travel.
- The indicative layout plans also show that the site is sufficiently large to provide high quality open space in accordance with the Council's requirements, as well as being well located to access more natural open space to the west. At the same time, the provision of sensitive landscaping, as shown on the indicative layout plans, would positively increase the ecological value of the site, such that this would make a significantly greater contribution to the natural environment in the area than it does at present.
- The plans show that 25% of the units on the site can be affordable and this has been taken into account in the viability assessment.
- Finally, the site is deliverable within the timescale of the LDP, either on its own or as part of a phased development together with land to the north.



Scotia's nearby development at Dubford

### 6. Technical Deliverability

 Flooding – A 'high level' scoping study was undertaken in accordance with Scottish Planning Policy, June 2014 (SPP) which identified fluvial flows from the Burn of Mundurno and Pluvial (surface water) flooding due to intense rainfall related overland flows as the main sources of flooding which could potentially impact the new site An extract from SEPA's indicative flood map is contained below for information.



In terms of fluvial flooding, The Burn of Mundurno drains a catchment area approximately 8.9km<sup>2</sup> and flows in a northwest to southeast direction along the southern boundary of the site before crossing below the B999. An extract from the Flood Risk Assessment dated January 2012 undertaken by EnviroCentre confirms the proposed site is located above the areas identified as being susceptible to fluvial or surface water flooding.



Figure 2 - Extract from January 2012 Flood Risk Assessment

Regarding Pluvial (surface water) flooding as a result of intense rainfall related overland flows which could potential pond in localized depressions, this has been assessed resulting in a generous landscape buffer strips and areas of open space which together with the site topography and an enhanced drainage network, as part of any new development, will suitably mitigate the risk to overland flooding Surface Water Drainage Assessment - This scoping study
has been undertaken for the proposed development at Shielhill
to develop the surface water drainage network and appropriate
SuDS locations. Five drainage networks have been identified
and are outlined below.

The findings of the desktop study above have been used to inform design development, to identify the most appropriate location and estimated capacity of the required SuDS measures for each individual catchment thus ensuring a integrated drainage network at an early design stage.



 Hydraulic Catchment Assessment - This scoping study has been undertaken for the proposed development at Shielhill to assess the dominant geomorphological terrain and to help with the development of surface water drainage catchments and appropriate SuDS locations.

This study is 'high level' and consists of a desk study and a oneday site visit to gain a broad understanding of the surrounding watercourses, natural terrain and existing drainage network. The study area covers 52.5 hectares with a mean altitude between 50.0m and 80 0m above sea level Three catchments with contributing catchment areas between 7 8km2 and 0.6km2 have been identified using the FEH webservice mapping database.

The findings of the desktop study discussed above have been used to inform design development, to assess potential impacts in terms of sensitivity and magnitude and contribute to the identification of SuDS measures for the project thus ensuring a holistic (and sustainable) approach early in the project design stage.



North Catchment Area – 5.93km<sup>2</sup>



East Catchment Area – 0.60km<sup>2</sup>



South Catchment Area - 7.86km<sup>2</sup>


## 6. Technical Deliverability

- Water and Drainage Assessment Scottish Water is presently assessing the development site and it is likely further studies will require to be carried out to determine if the existing sewer / water network can adequately service the demands of the development. These studies will identify any mitigation or enhancement works necessary. It should be noted such improvement works will be delivered between the developer and Scottish Water.
- Fresh Water Supply It is anticipated due to the proximity of the existing water infrastructure a connection will be made to the existing public water main recently installed in Shielhill Drive to the south of the development site.
- **Drainage FOUL** Due to the existing topography, foul water sewers from the site will drain either by gravity or pumped flow and discharge into the existing public sewer located in Shielhill Drive to the south of the development site.
- Drainage SURFACE: There is often limited space for surface water drainage due to commercial pressures and planning principles adopted such as 'design streets. It is therefore critical to develop an overall drainage solution at the outset which fully integrates with the amenity space and surrounding landscape. Refer to separate Surface Water Drainage Assessment.

It is considered the site characteristic and development layout encourage the use of Sustainable Drainage System (SUDS) measures and these will be used to contain run-off volumes generated by critical rainfall events. Surface water will be attenuated and discharge at a controlled rate, not exceeding the greenfield runoff rate. This will mimic the natural drainage of the catchment and mitigate many of the adverse effects of surface water run-off from urban development.

By dealing with runoff at source, the volume of water and the potential amount of contamination is less, which requires smaller SuDS components downstream. Often source control components are within the curtilage of properties and maintained by the property owner and can include rain gardens, sometimes referred to as 'bioretention cells'. Generally, a shallow depression in free-draining soil rain gardens are planted with water tolerant plants. They include an over-flow to allow excess rainfall to be safely routed away from houses. This would either be directed towards a separate garden soakaway, watercourse or surface water drainage system.

Gravel filter trenches and swales are appropriate source control components for dealing with runoff from hard standing areas, including adoptable roadways. Where infiltration to ground cannot be integrated, site control will likely be established using strategically located detention basins providing a further level of treatment and overall attenuation/containment prior to discharging into the Burn of Mundurno at a controlled rate, not exceeding the greenfield run-off rate



Scotstown Moor Local Nature Reserve (LNR)

- Transport Statement Access to the development will be provided via a new priority junction located on the southern boundary with Shielhill Road. The site will benefit from an internal road network to maximise permeability and provide access to the wider road network. Further connections will include a secondary access to the west linking with the unclassified "Corby Loch" road. It is envisaged that local road improvements will be necessary such as road widening for which the developer has control of adjacent land. At an appropriate time and as part of future phases a new access will also be formed to east via a new priority junction linking with the B999 Tarves Road.
- The internal road design will adopt the "Designing Streets" philosophy set out within the Scottish Government policy documentation introduced in 2010. This involves forming shared surface carriageways introducing "Courtyard" areas and using hard and soft landscaping to visually soften the development. The proposed street design will adopt features, such as landscaping, on street parking for visitors, shared (communal) courts, reduced lengths of road, differing surface materials, blocks and squares, the lack of junction radii. These enhanced streets all encourage pedestrian accessibility providing a visual and physical cue encouraging lower vehicle speeds.
- It is envisaged that the urban expansion along Shielhill Road linking with the existing Dubford development will enhance the existing road creating a safe and easily accessible development. Allocation of the Shielhill site will ensure enhancements such as traffic calming, pedestrian crossings and lighting upgrades can be delivered. The urban expansion along Shielhill Road would allow the implementation of a 30mph speed limit together with traffic calming measures proposed either side of the entrance along with a change in road surfacing. Such surfacing would extend into the site, forming part of a civic square with abutting commercial premises. Pedestrian linkages to Dubford will be formed and enhanced to provide clear and direct routes to the proposed new civic square and commercial premises. The addition of street lighting would link the Dubford vehicle entrances, Shielhill entrance and the roundabout to west with formal street lighting which will promote safer use of road at night and enhance pedestrian and cyclist usage between the neighboring Dubford development.

- The site is well located to encourage pedestrian and cycle travel with access to the wider network and local community via a number of informal countryside paths as-well-as existing public footways to local services frequently used throughout the day. Existing bus services are within a short walking distance operating along Shielhill Drive. The existing bus stops both northbound and southbound have excellent facilities including modern bus shelter and up-to-date timetable information. It is anticipated that bus service could extend north to meet demand.
- As part of any future planning application, a transportation assessment will be required and will determine the need for local road improvements. The recent road improvements carried out as part of the neighboring Dubford development at Scotstown Junction, Denmore Road Junction and future B999 Tarves realignment and Murcar Roundabout upgrades will benefit the capacity of the local road network.
- In summary the site is well located in terms of proximity to existing walking and cycling routes and is within a reasonable walking distance to existing public transport in compliance with SPP, June 2017 (SPP). Allocation of the Shielhill site will ensure improvements to the local road network.

### 7. Conclusion

For the reasons given in this paper apart, it is submitted that the allocation of this site for a mixed use residential development incorporating a neighborhood centre would:

- be consistent with Council, regional and Scottish Government policy to deliver more housing, including affordable housing;
- allow for the positive regeneration of a brownfield site;
- not undermine the purpose of the Green Belt or the Green Space Network;
- not impact on the road network and be accessible by a range of modes of transport;
- not impact on any natural or built heritage designations;
- be well related to existing development and services;
- be consistent with the aspirations for the Energetica corridor;
- meet Council requirements in terms of infrastructure and open space provision; and ultimately
- allow for the development of a well-designed, high quality, sustainable community consistent with the recent development of Dubford within the lifetime of the plan.

As such, it is submitted that the site should be allocated accordingly.



Concept Masterplan

- The Preferred Option in the current review of the Strategic Development Plan (SDP) for housing land set out in the Main Issues Report (MIR) is for Local Development Plans (LDP) to identify sufficient land to allow for the delivery of new homes at levels not seen for 20 years, with the aim of building 2,190 homes over the next 25 years, and to allow for a higher rate of delivery if there is demand for this. The alternate option of having no further allocations in LDPs is not preferred.
- The requirement to identify additional housing land is also in line with Scottish Government policy in terms of which priority has been accorded to the delivery of more new housing through:
  - Scotland's Economic Strategy, published in 2015, which identifies four priorities for sustainable growth, one of which, investment, specifically highlights housing.
  - The Joint Housing Delivery Plan for Scotland (2015) which identifies a number of themes with regards to housing, including a lack of housing supply in both public and private sectors.
  - Related to that, the Government launched its More Homes Scotland approach in 2016 to deliver more homes across all tenures.
  - Recognising the centrality of housing in its overall ambitions for Scotland, the Government also made supplying more homes a national strategic "social infrastructure" priority in the 2015 Infrastructure Investment Plan.
- It is therefore clear that the Government is seeking to increase the supply of housing throughout Scotland, placing the impetus on local authorities to allocate more housing land accordingly, with brownfield sites to be prioritised in this regard.
- At the same time, the approach taken to brownfield sites in the MIR for the SDP is in line with that taken in Scottish Planning Policy 2014 (SPP), which states that spatial strategies within development plans should promote a sustainable pattern of development, to which end decisions should be guided by a number of policy principles, including looking at the re-use or re-development of brownfield land before new development takes place on greenfield sites.
- This emphasis on increasing the supply of housing land, in particular on brownfield sites as set out above, lends significant support for the allocation of this site as proposed in terms of this bid. That is particularly so since the site will provide a 25% contribution towards affordable housing.



Scotia's development at Dubford



#### Scotia's development at Dubford


### 9. Appendix 2 - Place Standard

We are aware that the Scottish Government and Aberdeen City Council are prioritising the use of the Place Standard as an important tool in the assessment of existing places and proposed developments.

Scotia Homes is committed to the creation of great places and all of their proposed developments are assessed using the Place Standard method. The assessment opposite has been carried out for the land at Shielhill Farm North and South.



Place Standard Heat Map



#### **Summary Statement**

This will be a well connected expansion to the north of the city which builds upon the successful urban design principles which have been delivered in the Dubford development to the south. It offers the opportunity to improve the range of services in this part of the city. The development will be set within an attractive landscape framework which will provide opportunities for recreation and habitat creation, whilst supporting the regeneration of the redundant former extraction quarry.

#### ACCESS AND MOVEMENT

Within the wider context of the site, there is a provision of a new link between the B999 and A90, this provides an opportunity to restructure the pattern of circulation to an east -west axis, which is supported in the Council responses. The elements of this pattern of movement restructuring are as follows:

- The new link to the A90 from the B999 is located within the adjacent proposed development, this is due to the B999 splitting said site into two parts. There is also a need for a new roundabout junction to be constructed on the eastern extents of the adjacent site, as this allows for the new link road to access the A90, this will also provide another access point from the North to the new developments. The exact road alignment and junction configuration will need to be subject of further design work, but will provide the adjacent development with a suitable access road, while also providing an acceptable link to the Shielhill development;
- A network of footpaths and cycleways will link the development to the existing community and attractions to the south, this includes the new development area of Dubford and the potential development at Murcar to the east.

#### SHIELHILL

The emphasis of the development is on promoting sustainable methods of transport and offering choice for a wide range of journeys. The modes which substantial reduce car journeys are:

- Walking and Cycling along safe streets, through the provision of a network of dedicated paths which link adjoining neighbourhoods and open countryside
- Link the neighbourhood with the city of Aberdeen

The inclusion of a local centre within the development, along with a number of open spaces reduces the need to travel outside the site. These facilities will also significantly enhance the sustainability of the adjoining Bridge of Don community.



Example of residential square

# Public Transport

### TRANSPORT

Bridge of Don is served by a number of bus routes. The majority of those bus routes include numerous stops on Jesmond Drive, Scotstown Road and the A90, which are all connected and lead to the Bridge of Don Industrial Estate.

Similarly, in terms of public transport, the newly extended x40 bus route now goes into the Dubford development, with the nearest bus stop being approximately 50 metres from the site. It is likely that futures bus services will be adaptable to make sure that future demand for the growing population and employment opportunites are met in the Murcar area.

Bridge of Don is linked to Aberdeen Train Station via the range of bus services.

Aberdeen Station is the nearest train station and is located approximately 5 miles south of the site.



Public Transport Service

#### TRAFFIC CONSTRAINTS

While this was said to be an issue at the time of the preparation of the current ALDP, it was also accepted that this would be addressed when the AWPR opens. Consequently, there is no reason to think this will be an issue that would prevent the allocation of the site in the emerging ALDP.

#### TRAFFIC CALMING

The emphasis of traffic calming needs to be focussed around the southern gateway, as currently traffic travels at high speeds along Shielhill Road. With a local centre been proposed on the southern gateway, it has the potential to create a 'town square' which will reduce the speeds of vehicles along Shielhill Road. Within the proposed development site there will be potential to incorporate some shared surfaces or transitional spaces at key points, for example where the 'loop road' meets the view corridor of the SAM.

### PARKING

Car parking integral to the design of streets and public realm will be provided in accordance with both local and national parking standards. This will include the provision of visitor parking, disabled access and loading requirements;

- In curtilage parking for residential properties will be designed to be discreet so as not to dominate the streetscape;
- Discreet car parking is integrated with the streetscape design and architecture;
- Parking formats will include on-street, in-curtilage, in courtyards or in mews streets;
- Frontage parking in 6m driveways will be minimised, expecially on primary routes.



Example of 'Town Square' Development

# **Street and Spaces**

#### SHIELHILL

Within the new development, networks of streets and paths will be developed in line with the philosophy outlined in 'Designing Streets', giving pedestrians priority over vehicles. It aims to promote a better quality of living for all users and appropriately influence sustainable patterns of behaviour. 'Designing Places' highlights six qualities of sustainable places, and key considerations for street design:

- Distinctive street design should respond to local context to deliver places that are distinctive;
- Safe and Pleasant streets should be designed to be safe and attractive places;
- Easy to move around streets should be easy to move around for all users and connect well to existing movement networks;
- Welcoming street layout and detail should encourage positive interaction for all members of the community;
- Adaptable street networks should be designed to accommodate future adaptation;
- Resource efficient street design should consider orientation, the integration of sustainable drainage and use attractive, durable materials that can be easily maintained.

It is proposed that the street and path networks within the development will be well designed and maximise the output of the above qualities through implementation of the recommendations of this Policy Statement and in compliance with requirements of the City Council.

#### **Residential Streets**

We propose an integrated network of close knit residential streets to form a safe and attractive environment. The streets will have a varying but distinctive character depending on their location within the masterplan.

- Streets and public open spaces are designed to be well overlooked in order to be safe, attractive and well used.
- Building elevations, inter-linking garden walls and hedges designed as a single composition to increase enclosure and strengthen placemaking.

- Narrow front garden threshold spaces in principal locations with close proximity of front doors to the street to encourage neighbourliness and the passive surveillance of activity within the street.
- Where the built form overlooks landscape or open space a consistent frontage and boundary treatment will be considered.
- A cohesive and coherent simple palette of materials to unify the streetscape and landscape design with the architecture.
- At junctions with principal and secondary streets the surface material should be designed to mark the transition into the shared space.
- Incorporate localised narrowing of the carriageway to reduce vehicle speeds using street trees or street furniture.
- Principles of Designing Places, Designing Streets policy and The National Roads Development Guide to be followed along with detailed dialogue with Council's Roads Department.
- Car parking in general will be designed to be discreet with a minimum of front curtilage parking.
- On-street parking, where provided, will be designed as an integral part of the streetscape.

#### Accessibility

One of the principles for the masterplan is to create a place offering barrier-free access to people with a disability. Apart from the need for dropped kerbs at road crossings there should be no need for special measures to achieve at-grade access to all buildings.

# අ Natural Space

#### GREEN BELT

Green Belt status, including role as green space buffer between the Bridge of Don and Potterton and extent to which development of the site would contribute to urban sprawl - Scottish Planning Policy 2014 (SPP) sets out a number of reasons why a green belt may be designated, these being to:

- direct development to the most appropriate locations and support regeneration;
- protect and enhance the character, landscape setting and identity of the settlement; and
- protect and provide access to open space.

These policy principles are reflected in the extant ALDP, which states that:

"The aim of the Green Belt is to maintain the distinct identity of Aberdeen and the communities within and around the city, by defining their physical boundaries clearly. Safeguarding the Green Belt helps to avoid coalescence of settlements and sprawling development on the edge of the city, maintaining Aberdeen's landscape setting and providing access to open space."

In this instance, it is submitted that the continued designation of this site as Green Belt does little or nothing to help achieve these objectives: the site provides no public access to open space; the development of the AWPR to the north provides a far more obvious, less arbitrary and more robust line of separation between development at Bridge of Don and settlements to the north than the current Green Belt boundary does; and retaining the site as Green Belt does nothing to support regeneration. Conversely, removing the site from the Green Belt and allocating it for high quality development with appropriate landscaping will contribute a lot more towards Aberdeen's landscape setting than the current designation does.

At the same time, it is submitted that this site is of limited landscape value, and does little or nothing to contribute to the Green Belt or Green Space Network designations in this regard, with the potential for this contribution to be increased if the site is redeveloped. Indeed, the Council concurred with this view when granting planning permission for offices and a workshop, open storage yard and the erection of a boundary fence on the site in January 2013 (application reference P121292), the committee report for which expressly states that:

"The site is already considerably degraded, so that it does not represent a landscape asset or feature of significant value in terms of natural heritage. It does not currently contribute positively to the strategic function of the green belt or green space network...."

Given the Council's own recognition that the site does not contribute to either the Green Belt or Green Space Network, it is submitted that there is no justification for it being retained as such in the emerging ALDP, and that re-zoning the site to allow for its redevelopment in a way that will significantly improve both its ecological and landscape value as proposed in terms of this bid is the far better option.

#### **OPEN SPACE**

Bridge of Don offers a number of large open spaces and fields. Scotstown Moor Local Nature Reserve (LNR) is located less than 500m south of the site. The LNR is open to the public and provides a large network of paths, with the inclusion of Core Paths and Aspirational Paths, which provide a link between the reserve and the coast. The 34ha reserve encompasses the B997 joining to the adjacent Middleton Park to the west, and stretches south into Denmore.

### ENERGETICA

The Energetica Project will significantly enhance the green space network in and around the local and wider areas through the provision of linkages to the coastline.



Scotstown Moor Local Nature Reserve (LNR)

# Play and Recreation

#### SHIELHILL

#### Ecology

Much of the site is actively farmed (especially the small parcel to the west and the northern parts of the large parcel), there are no known species or habitats of significant importance within the site. A green corridor could provide ecological connectivity between the land to the north and the Dubford Development to the south.

#### Provision

Approximately 10 hectares are proposed for open space, this will include both formal and informal areas of open space, structural planting, SUDs and green networks.

The sequence of open spaces, view corridors and landscape edges are basically described in this section;

- Eastern Edge
- SAM View
- Shielhill Park
- Green Corridor

### Eastern Edge

This holds a crucially role within the concept masterplan as there is a need to provide a suitable buffer on the eastern edge from the Standing Stone SAM, it will also allow for an attractive frontage to be created along the eastern edge.

#### SAM View

The access road on the western boundary is coordinated on a viewing axis of the SAM. There is a series of spaces along the view corridor, the eastern gateway leads to a central transition space with continuation of the corridor leading to a green edge on the eastern extents.

#### Shielhill Park

This central open space provides a space for a SUDs to be located depending on topography. This space also holds a key role as it is along the view corridor to the SAM, and with development on all sides of this space it could act as a focal point and 'village green'.

#### **Green Corridor**

The Green Corridor which commences at the southern gateway, provides an axis for development to be based from it as it heads to the northern extents. The central section will feature two transitional spaces, this is where the 'loop road' interacts with the green corridor, with these two transitional spaces being connected by a green link through the core the development.



Examples of Open Spaces



The context of the site provides a basis for design decisions. An analysis of the local character, including the retail and leisure opportunities has been undertaken to inform the proposals.

#### RETAIL

Bridge of Don is not particularly well served by retail facilities and services considering the size of the settlment. The two District Centres at Middleton Park and Danestone, which offers a wide range of facilities, are detached from the Denmore/Murcar area.

However in recent years, a Marks and Spencer's and Costa have been developed to the North of the Murcar Industrial Estate, which is approximately 1km south east of the site.

There are a number of convenience stores and services which are disseminated throughout the area, for example Boots Pharmacy on Scotstown Road approximately 2km from the site, and the Bank of Scotland on Ellon Road approximately 2.4km from the site. The nearest large supermarket is Asda which is located at the Middleton Park District Centre on Jesmond Drive, which is around 2km from the site.

## LEISURE

There are three main leisure attractions within close proximity to the site: Murcar Links Golf Course located 2.3km east of the site; and indoor go-karting centre; and an indoor football centre, which are both located on the Bridge of Don Industrial Estate, around 2km south of the site.

#### RELATIONSHIP

Relationship to the existing settlement and proximity to facilities when assessing the site's relationship to the existing settlement and proximity to facilities during the last ALDP review, the Council did not seem to take development at Dubford into account. They did however take this into account when assessing bids for other sites in the area. For example, in assessing the nearby site at Shielhill (Bid B0206), the Council expressly commented that concerns about proximity to the existing settlement and proximity to facilities would be addressed through completion of the Dubford development, with the local shopping, health and recreation facilities that this will provide.

Given that the Dubford site is currently in the process of being developed out, and the proximity of this site to that development, there should be no question about the extent to which development on this site would also be well connected to existing settlements and facilities.

### LOCAL CENTRE

A small local centre provision will offer a range of facilities to help meet the local needs. Also answering some of the questions around the demand for local retail and community facilities in the existing community. The range of potential facilities are as follows:

- Convenience Store
- Small Shops
- Business Space
- Community/Health Facilities

The significance of providing a local centre within the development should not be underestimated. The intention is to deliver a fully intergrated sustainable urban extension which will make a positive contribution to the function, character and appearance of both the new development and the existing locality.



Example of Ground Floor Retail Units - Cove, Aberdeen

# Work and Local Economy

The context of the site provides a basis for design decisions. An analysis of the local character, inlcuding employment opportunities has been undertaken to inform the proposals.

#### EMPLOYMENT

At present the closest employment opportunties to the site are within the converted Mill of Mundurno, which is less than a 1km to the south east of the site. The Mill of Mundurno offers a range of job opportunities in hospitality since its transformation into a restaurant and hotel.

Murcar Industrial Estate and Commercial Park are located just over 1km to the south east of the site, runs adjacent to the A90/Ellon Road and can be easily accessed by residents or visitors through either public transport sevices or private transport.

Directly south of the Murcar Industrial Estate and Commerical Park are Denmore and Bridge of Don Industrial Estates. Combined, these industrial estates provide a substantial strip of employment land which links directly to the Science and Energy Park at the heart of Bridge of Don.

Masterplan Zone 1 shows the allocation of 27 hectares of land to be utilised for employment, and to be developed between 2024 and 2030. The Energetica Project may have some influence in the locality through more investment and employment opportunities. Provision of the nearby residential developments must be capabale of adhering to the the principles of sustainable development, by reducing the need to travel by providing a sufficient number of homes near employment areas.

Beyond the Industrial Estates there are a number of hospitality offers such as; hotels, pubs and restaurants which are spread throughout the locailty. These facilities are mostly outside the walking distance from the site. This nature of facilities spread is an issue for the existing population of Bridge of Don. New development at Shielhill should consider the provision of local facilities that would also provide benefits to the existing local community.







Examples of Local Employment Opportunties

#### HOUSING DEMAND

In terms of future housing growth, the Main Issues Report (MIR) for the review of the Strategic Development Plan (SDP) points to the need to anticipate high levels of growth and an increase in the housing supply target, fuelled by economic recovery. That being the case, there will be a requirement for additional housing land throughout the SDP area.

Specifically, the Preferred Option in terms of the MIR is for Local Development Plans to identify sufficient land to allow for the delivery of new homes at levels not seen for 20 years, with the aim of building 2,190 homes over the next 25 years, and to allow for a higher rate of delivery if there is demand for this. The alternate option of having no further allocations in LDPs is not preferred.

In taking forward this Preferred Option, the MIR recognises that both greenfield and brownfield allocations will be required, but states that councils would be expected to prioritise brownfield sites and the currently 'constrained' supply before making any new allocations. The allocation of this site for residential development would be in line with that expectation.

The requirement to identify additional housing land is also in line with Scottish Government policy in terms of which priority has been accorded to the delivery of more new housing through:

- Scotland's Economic Strategy, published in 2015, which identifies four priorities for sustainable growth, one of which, investment, specifically highlights housing.
- The Joint Housing Delivery Plan for Scotland (2015) which identifies a number of themes with regards to housing, including a lack of housing supply in both public and private sectors.
- Related to that, the Government launched its More Homes Scotland approach in 2016 to deliver more homes across all tenures.
- Recognising the centrality of housing in its overall ambitions for Scotland, the Government also made supplying more homes a national strategic "social infrastructure" priority in the 2015 Infrastructure Investment Plan.

It is therefore clear that the Government is seeking to increase the supply of housing throughout Scotland, placing the impetus on local authorities to allocate more housing land accordingly, with brownfield sites to be prioritised in this regard.

At the same time, the approach taken to brownfield sites in the MIR for the SDP is in line with that taken in Scottish Planning Policy 2014 (SPP), which states that spatial strategies within development plans should promote a sustainable pattern of development, to which end decisions should be guided by a number of policy principles, including looking at the re-use or re-development of brownfield land before new development takes place on greenfield sites.

This emphasis on increasing the supply of housing land, in particular on brownfield sites as set out above, lends significant support for the allocation of this site as proposed in terms of this bid. That is particularly so since the site will provide a 25% contribution towards affordable housing.

#### RESIDENTIAL

The dwellings will be primarily be family housing with a range of types and tenures. A small amount of flatted units may be provided within the local centre. These would be located within mixed use blocks, consisting of retail/businesses on the ground floor and residential use on the upper floors. Affordable housing will be provided in line with the current LDP Policy.

The proposed residential area would have a variety of densities. With these differing densities there will be a series of character areas which reflect localised typography, landscape and view corridors.

# 📛 Social Contact

### LOCAL CENTRE

The provision of a local centre within the proposed Shielhill development will have a crucial role in the delivery of a fully integrated sustainable urban extension. The Local Centre will offer a range of facilities that will meet the demands of the existing and future community. However the 'Town Square' aspect will play a completely different role as it will reduce the speed of vehicles along Shielhill Road.

#### PARKLAND

A range of open spaces will be offered with the proposed development that serve the proposed and existing community of the Bridge of Don. There will be a mixtue of informal and formal areas of open space, along with areas for structural planting, SUDs and green links.

### ROUTES

One emphasis of the development been the creation of a sustainable extension, to local walking and cycling routes, improving sustainable transport options. A result of this will see a substantial reduction in car journeys between adjoining neighbourhoods and the countryside.





Examples of Walking and Cycling Routes



#### SCHEDULED ANCIENT MONUMENT (SAM)

Although the assessment of the site during the preparation of the ALDP 2017 identifies elements of the historic environment in the vicinity of the site, it should be noted that there are none within the site itself. The nearest feature is [50m] away and, as shown on the indicative layout plan will be screened by landscaping from any development on this site.

#### MIX

In terms of types and tenures there will be a vairety, this will create a dynamic community within the development. Primarily the development will be family housing, however within the local centre there will be flatted units above the retail/businesses that occupy the ground floor space.

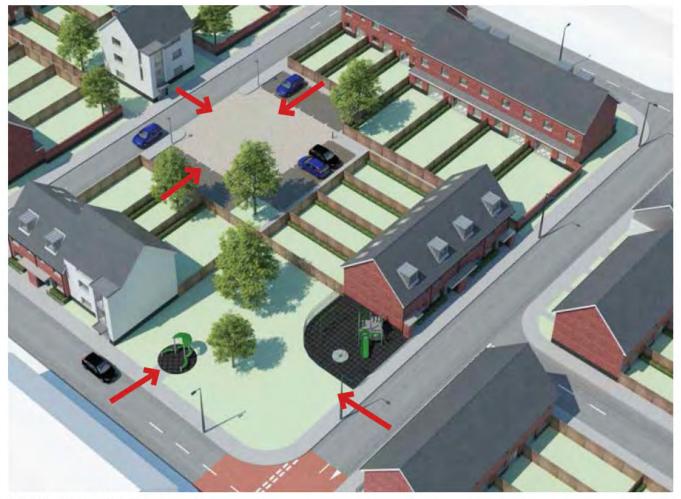


Scotia Homes existing development

# ☺ Feeling Safe

### SURVEILLANCE

Natural Surveillance is the basis for promoting safety within a development or space. Within the proposed Shielhill development, streets will be well lit and open spaces will be overlooked to help aid surveillance of these spaces, this will help combat against vandalism and other anti-social behaviour.



Example of Natural Surveillance

# Care and Maintenance

#### **OPEN SPACE**

The open space provision will be of high quality and will be maintained accordingly. This can be aided through passive surveillance that occurs throughout the development, in particular over the open spaces where it has the potential to reduce the potential of littering, dog fouling and vandalism from occuring.

### REFUSE

There will be suitable locations for refuse collections, and for the local centre there will be appropriate stores for refuse and recycling to be stored.





Examples of Care and Maintenance



# Influence and Sense of Control

## CONSULTATION

Once this site has been alloacted, the next stage of design would involve engagement with the existing community and local stakeholders through community consultation.





Examples of Public Consultations





# North & South Bid

The subject site has largely been undeveloped and in agricultural use since sometime before the 1870's until the present time. Similarly, the surrounding area has also been used predominantly for agricultural use, interspersed with small dwellings and areas of woodland, over the same time period.

A Sand and Gravel Quarry is however historically present to the immediate south of the Subject Site from the 1950's through to present day. Extraction of materials from the quarry have since ceased however its remains in operation as an aggregate mixing facility and also operates as a base for a haulage company. From visual inspection the area does not suggest that it has been infilled.

In view of the foregoing it will be necessary to undertake a detailed quantitative assessment of potential risks to the water environment and potential ground gas risk.

Should any environmental risks be highlighted as part of the detailed quantitative assessment these shall be remediated in full such that the site would not be adversely impacted but rather fully regenerated following it former brownfield quarrying activities.

# South Bid

The subject site is a former Sand and Gravel Quarry from the 1950's through to present day. Extraction of materials from the quarry have since ceased however its remains in operation as an aggregate mixing facility and also operates as a base for a haulage company. From visual inspection the area does not suggest that it has been infilled.

There is a small eastern section of the site which is undeveloped and in agricultural use since sometime before the 1870's until the present time. Similarly, the surrounding adjacent area has also been used predominantly for agricultural use, interspersed with small dwellings and areas of woodland, over the same time period.


In view of the foregoing it will be necessary to undertake a detailed quantitative assessment of potential risks to the water environment and potential ground gas risk.

Should any environmental risks be highlighted as part of the detailed quantitative assessment these shall be remediated in full such that the site would not be adversely impacted but rather fully regenerated following it former brownfield quarrying activities.



## Flooding:

A 'high level' scoping study was undertaken in accordance with Scottish Planning Policy, June 2014 (SPP) which identified fluvial flows from the Burn of Mundurno and Pluvial (surface water) flooding due to intense rainfall related overland flows as the main sources of flooding which could potentially impact the new site. An extract from SEPA's indicative flood map is contained below for information.



In terms of fluvial flooding, The Burn of Mundurno drains a catchment area approximately 8.9km<sup>2</sup> and flows in a northwest to southeast direction along the southern boundary of the site before crossing below the B999. An extract from the Flood Risk Assessment dated January 2012 undertaken by EnviroCentre confirms the proposed site is located above the areas identified as being susceptible to fluvial or surface water flooding.



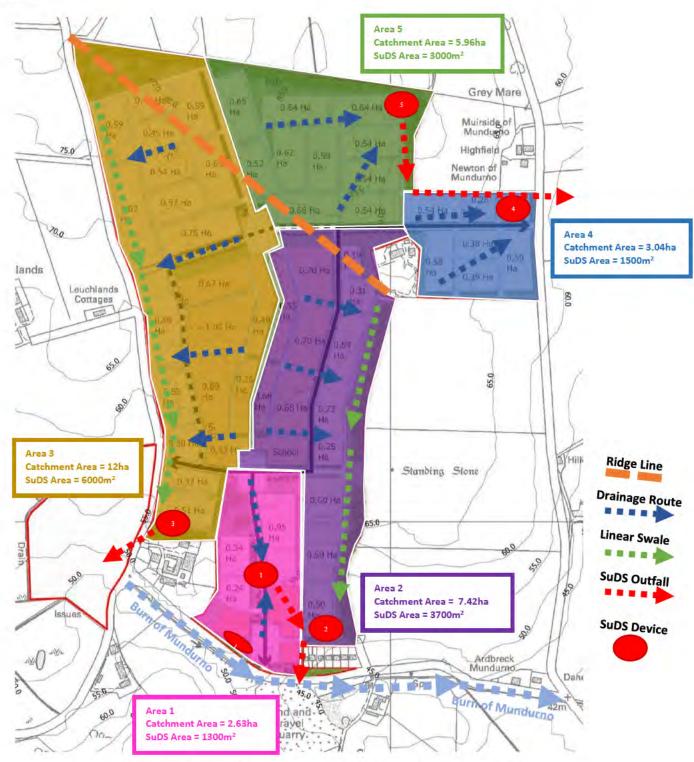
Figure 2 – Extract from January 2012 Flood Risk Assessment

Regarding Pluvial (surface water) flooding as a result of intense rainfall related overland flows which could potential pond in localized depressions, this has been assessed resulting in a generous landscape buffer strips and areas of open space which together with the site topography and an enhanced drainage network, as part of any new development, will suitably mitigate the risk to overland flooding.



# **Drainage Network Analysis:**

This scoping study has been undertaken for the proposed development at Shielhill to develop the surface water drainage network and appropriate SuDS locations. Five drainage networks have been identified and are outlines below.



Proposed Surface Water Drainage Network

The findings of the desktop study above have been used to inform design development, to identify the most appropriate location and estimated capacity of the required SuDS measures for each individual catchment thus ensuring a integrated drainage network at an early design stage.



# **Transport Statement:**

Access to the development will be provided via a new priority junction located on the southern boundary with Shielhill Road. The site will benefit from an internal road network to maximise permeability and provide access to the wider road network. Further connections will include a secondary access to the west linking with the unclassified "Corby Loch" road. It is envisaged that local road improvements will be necessary such as road widening for which the developer has control of adjacent land. At an appropriate time and as part of future phases a new access will also be formed to east via a new priority junction linking with the B999 Tarves Road.

The internal road design will adopt the "Designing Streets" philosophy set out within the Scottish Government policy documentation introduced in 2010. This involves forming shared surface carriageways introducing "Courtyard" areas and using hard and soft landscaping to visually soften the development. The proposed street design will adopt features, such as landscaping, on street parking for visitors, shared (communal) courts, reduced lengths of road, differing surface materials, blocks & squares, the lack of junction radii. These enhanced streets all encourage pedestrian accessibility providing a visual and physical cue encouraging lower vehicle speeds.

It is envisaged that the urban expansion along Shielhill Road linking with the existing Dubford development will enhance the existing road creating a safe and easily accessible development. Allocation of the Shielhill site will ensure enhancements such as traffic calming, pedestrian crossings and lighting upgrades can be delivered. The urban expansion along Shielhill Road would allow the implementation of a 30mph speed limit together with traffic calming measures proposed either side of the entrance along with a change in road surfacing. Such surfacing would extend into the site, forming part of a civic square with abutting commercial premises. Pedestrian linkages to Dubford will be formed and enhanced to provide clear and direct routes to the proposed new civic square and commercial premises. The addition of street lighting would link the Dubford vehicle entrances, Shielhill entrance and the Roundabout to west with formal street lighting which will promote safer use of road at night and enhance pedestrian and cyclist usage between the neighboring Dubford developments.

The site is well located to encourage pedestrian and cycle travel with access to the wider network and local community via a number of informal countryside paths as-well-as existing public footways to local services frequently used throughout the day. Existing bus services are within a short walking distance operating along Shielhill Drive. The existing bus stops both northbound and southbound have excellent facilities including modern bus shelter and up-to-date timetable information. It is anticipated that bus service could extend north to meet demand.

As part of any future planning application, a transportation assessment will be required and will determine the need for Local road improvements. The recent road improvements carried out as part of the neighboring Dubford development at Scotstown Junction, Denmore Road Junction and future B999 Tarves realignment and Murcar Roundabout upgrades will benefit the capacity of the local road network.

In summary the site is well located in terms of proximity to existing walking and cycling routes and is within a reasonable walking distance to existing public transport in compliance with Scottish Planning Policy, June 2017 (SPP). Allocation of the Shielhill site will ensure improvements to the local road network.



Scottish Water are presently assessing the development site and it is likely further studies will require to be carried out to determine if the existing sewer / water network can adequately service the demands of the development. These studies will identify any mitigation or enhancement works necessary. It should be noted such improvement works will be delivered between the Developer and Scottish Water.

## **Fresh Water Supply:**

It is anticipated due to the proximity of the existing water infrastructure a connection will be made to the existing public water main recently installed in Shielhill Drive to the south of the development site.

## Drainage FOUL:

Due to the existing topography, foul water sewers from the site will drain either by gravity or pumped flow and discharge into the existing public sewer located in Shielhill Drive to the south of the development site.

## Drainage SURFACE:

There is often limited space for surface water drainage due to commercial pressures and planning principles adopted such as 'design streets. It is therefore critical to develop an overall drainage solution at the outset which fully integrates with the amenity space and surrounding landscape. Refer to separate Surface Water Drainage Assessment.

It is considered the site characteristic and development layout encourage the use of Sustainable Drainage System (SUDS) measures and these will be used to contain run-off volumes generated by critical rainfall events. Surface water will be attenuated and discharge at a controlled rate, not exceeding the greenfield run-off rate. This will mimic the natural drainage of the catchment and mitigate many of the adverse effects of surface water run-off from urban development.

By dealing with runoff at source, the volume of water and the potential amount of contamination is less, which requires smaller SuDS components downstream. Often source control components are within the curtilage of properties and maintained by the property owner and can include rain gardens, sometimes referred to as 'bioretention cells'. Generally, a shallow depression in free-draining soil rain gardens are planted with water tolerant plants. They include an over-flow to allow excess rainfall to be safely routed away from houses. This would either be directed towards a separate garden soakaway, watercourse or surface water drainage system.

Gravel filter trenches and swales are appropriate source control components for dealing with runoff from hard standing areas, including adoptable roadways. Where infiltration to ground cannot be integrated, site control will likely be established using strategically located detention basins providing a further level of treatment and overall attenuation/containment prior to discharging into the Burn of Mundurno at a controlled rate, not exceeding the greenfield run-off rate.